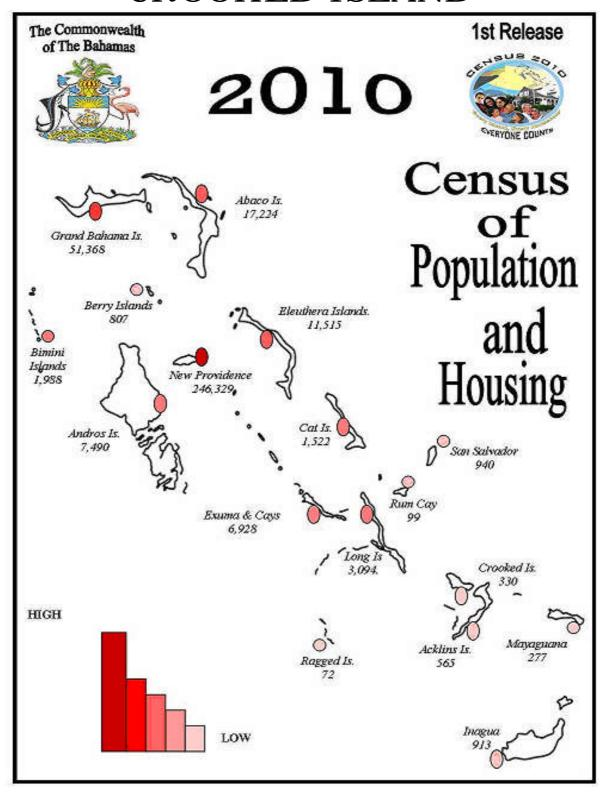
# **CROOKED ISLAND**





#### **ACKNOWLEDGEMENTS**

The Department of Statistics extends sincere, heartfelt gratitude to the many individuals and organizations that assisted and contributed significantly to the success of this census. The generous support and efforts of the following persons, committees and organizations were vital to the planning, execution and successful completion of the Census exercise.

Many thanks to the members of the Census Advisory Committee who gave of their knowledge and collaborated with the staff of the Department of Statistics in the preparation, organization and taking of the Census. Those committee members were: –

Mrs. Kelsie Dorsett - Director of Statistics, Census Coordinator

Mrs. Leona Wilson – Deputy Director of Statistics, Census IT Consultant

Ms. Nerissa Gibson – Assistant Director, Statistics

Mrs. Clara Lowe – Assistant Director, Statistics, Census Officer Northern Region

Ms. Coralee Mackey – Senior Statistician, Statistics, Chief Census Officer

Mrs. Kim Saunders - Statistician I, Statistics, Census Officer Family Islands

Mr. Simon Wilson – Director, Economic & Planning Unit, Ministry of Finance

Mrs. Carmen Gomez – Under Secretary, Ministry of Culture

Ms. Mellany Zonicle - Director of Social Services

Ms. Iris Adderley – Consultant, Disability Affairs

Mr. Revis Rolle - Family Island Administrator, Department of Lands & Local Government

Mr. Dwayne Miller – Bahamas National Geographic Information System

Mr. William Fielding – Planning Department, College of the Bahamas

Bishop Dr. John N. Humes – Bahamas Christian Council

Mr. Stephen Miller - Bahamas Public Services Union

Mr. Samuel Moss – Deputy Director Immigration

Mr. Marcellus Taylor – Director of Planning & Research, Ministry of Education

Captain Stephen Russell – National Emergency Management Agency (NEMA)

Sgt. Chaswell Hanna – The Royal Bahamas Police Force

#### **Sub-Census Advisory Committee**

Mrs. Theressa Moxey-Ingraham – Executive Director, Sojourner-Douglas College

Mr. Stephen Plakaris – Success Training College

Ms. Raquel Bethel – Bahamas Technical and Vocational Institute

Ms. Beverley Saunders – Director of Training, Atlantis

We extend our sincere appreciation to the following organizations which assisted with sensitizing the public to the Census: - The Bahamas Information Service (BIS), The Counsellors Ltd., The Nassau Guardian, The Tribune, The Bahama Journal, The Punch, The Freeport News, ZNS Radio and TV, 100 Jamz, More FM, Love 97, Cool 96, Island FM, Star, ZNS television, Cable T.V. and Quality Business Centre (QBC).

We also appreciate the efforts made by Government Printers and Swaby Printers in the design and printing of the Census posters. Likewise, special acknowledgement is made of the Alpha Kappa Alpha Sorority and in particular Asheka Culmer who also designed and produced leaflets and posters. Some of these items were printed in Creole and for that we thank Daniel Wolmy for the translation.

We express our gratitude to Ben Jarnutowski and the staff of Clearview Printing for their professionalism in the production of the questionnaires and ensuring their timely delivery.

We are indebted to BTC, specifically Marlon Johnson, for the donation of phone cards which enabled field workers throughout the country to communicate with their supervisors and the head office.

Special mention and thanks must be given to the managers of The Town Center Mall, the Mall at Marathon, City Markets Food Store, Super Value and other such stores throughout the country for allowing census posters to be displayed on their premises. We also wish to thank The Bahamas Christian Council and various religious denominations which promoted the Census within their services.

We commend our Family Island Administrators and District Superintendents for their untiring efforts and assistance to the census exercise. We wish to also commend the Area Managers and Supervisors for their generous support and commitment to getting the job done. (See Appendices for the names of area managers and supervisors).

We especially want to thank the twelve hundred (1200) enumerators and interpreters for completing the most difficult aspect of the census, the field work.

A sincere thank you to the Ministry of Education, Youth and Sports, The Bahamas Red Cross and East Street Gospel Chapel for the use of their schools, premises and facilities as training centers and field offices during the census exercise. Likewise, we take this opportunity to thank all heads of government agencies who released their staff to attend the training sessions.

To former Attorney General Claire Hepburn and Mr. Don Cornish, Administrator, Grand Bahama, who presided over the swearing in of enumerators, Rev. Patrick Paul, the then President of The Bahamas Christian Council, Superintendent Wayne Miller of the Royal Bahamas Police Force and the then Minister of State for Finance, Zhivargo Laing and Minister Kenneth Russell, who graciously addressed the fieldworkers, and all others who took part in the Swearing In Ceremony, many thanks.

Gratefully, we acknowledge the assistance of Mrs. Insa Frith, Yvette Thompson and the GIS team in the GIS Unit for providing digital maps for the census field work.

Special acknowledgements and thanks must be given to Ms. Lynn Williams and her team in the Data Processing Section, including Melissha Ellis, who successfully and expeditiously managed all aspects of the data processing of the census. We also, take this opportunity to express our gratitude and appreciation to our Deputy Director Mrs. Leona Wilson for assisting the data processing team in expediting this process. Likewise, we express thanks to our Accounting team headed by Deborah Bridgewater who relentlessly worked at ensuring that all our financial needs and payments were expedited in a timely manner.

At the international and regional level, special thanks to Mr. John Mensah, Chairman of the Regional Census Coordinating Committee, Dr. Philomen Harrison and the CARICOM team for their overwhelming support in preparation for the 2010 Census Round. Additionally, special thanks is extended to the International organizations such as United Nations Population Fund (UNFPA), International Development Bank (IDB), the Ninth European Development Fund and United Nations Statistics Division (UNSD) for their assistance in funding several census-related workshops. We especially thank Paul Cheung, Director, United Nations Statistics Division and his assistant, Yacob Zewoldi for spending three days in the country promoting the Census by appearing on television and radio programmes, making presentations at Civic clubs and schools. Likewise, we convey our deepest

gratitude to Philemon Harrison and several of the Directors of Statistical Offices in the Caribbean for

accompanying Mr. Cheung and Zewoldi and contributing greatly to the promotional exercise.

These directors were Sonia Jackson (Jamaica), Iwan Sno (Suriname), Edwin St. Catherine (St. Lucia) and

Dave Clement (Trinidad).

To the Bahamian Public, without whose assistance and co-operation, the taking of the census could not

have succeeded and all others who have participated in or contributed to the Census program, we extend

our sincere thanks and gratitude.

Finally, our sincere gratitude and appreciation to the many staff members of the Department of Statistics

who participated in the Census exercise; special mention must be given to the staff of the Census Office

and in particular the staff of Census Stores headed by Mrs. Lillian Newbold who had the awesome task of

documenting and controlling the flow of the census questionnaires, and others who participated in the

field work, coding and editing.

**Kelsie Dorsett** 

Census Coordinator / Director

**Coralee Mackey** 

Chief Census Officer

**Clara Lowe** 

Census Officer, Northern Region

**Kim Saunders** 

Census Officer, Family Island

August 2012

iv

# TABLE OF CONTENTS

		PAGE NO.
	Acknowledgements	i - iv
	Table of Contents	v - vii
	Key Demographic and Social Indicators, Crooked Island	1
	Tables	2 - 41
	Appendices	42 - 105
TABLE NO.		
	Trend Tables	
1.0	Total Population By Island And Sex For Census Years, 1901- 2010.	2 – 3
1.1	Percent Distribution Of Total Population By Island For Census Years, 1953-2010	4
1.2	Total Population By Age And Sex For Census Years, 1931-2010.	5
1.3	Percent Distribution of Total Population By Age And Sex For Census Years, 1953-2010	6
1.4	Sex Ratio By Island For Census Years, 1953-2010.	7
1.5	Sex Ratio By 5 Year Age-Groups For Census Years, 1953-2010.	8
1.6	Land Area And Density of Population By Island, Census Years 1901-2010.	9 – 10
1.7	Population Trends For Census Years: 1838-2010.	11
	2010 Census Tables	
2.0	Total Population By Sex, Island And Number of Households	12 – 13
3.0	2010 Census Building And Housing Stock	14 – 15
4.9	Total Population By Sex And Age In Years Last Birthday, Crooked Island	16 – 17
5.0	Total Population By Sex, Age-Group And Marital Status, Crooked Island.	18
6.0	Population 15 Years And Over By Sex, Age-Group And Union Status, Crooked Island	19
7.0	Total Population By Sex, Age-Group And Religion, Crooked Island.	20 – 21
8.0	Total Population By Sex, Age-Group And Racial Group, Crooked Island	22
9.0	Total Population By Sex, Age-Group And Country of Citizenship, Crooked Island	23 – 24
10.0	Population 3 Years And Over by Sex, Age-Group, And School Attendance, Crooked Island	25
11.0	Population 15 Years And Over By Sex, Age-Group, And Educational Attainment, Crooked Island	26

# TABLE OF CONTENTS

TABLE NO.		PAGE NO.
12.0	Population 15 Years And Over Not Attending School By Sex, Age-Group,	
	And Educational Attainment, Crooked Island.	27
13.0	Population 15 Years And Over By Sex, Age-Group And Highest Educational	
	Qualification/Examination, Crooked Island.	28 - 29
14.0	Total And Percentage Distribution of Population 3 Years And Over By Sex,	
	Age-Group And Internet Access Status, Crooked Island.	30 – 31
15.0	Population 3 Years And Over By Sex And Age-Group, With Internet Access And	
	Where Internet is Accessed, Crooked Island.	32
16.0	Total Population By Island, Sex And Type Of Health Insurance	33 – 34
17.0	Private Dwellings By Island And Type of Tenure	35
18.0	Private Dwellings By Household Size And Number of Bedrooms, Crooked Island	36
19.0	Private Dwellings By Sex And Age-Group of Head And Household Size, Crooked Island	37 – 38
20.0	Private Dwellings By Sex of Head, Household Size And Total Annual	
	Household Income, Crooked Island.	39 – 40
21.0	Private Dwellings By Type and Use of Toilet Facilities And Main Source Of	
	Water Supply, Crooked Island.	41
	Appendices	
I	Census Documents	
	1. Record of Visits.	42 - 45
	2. Census Questionnaire	46 - 63

# TABLE OF CONTENTS

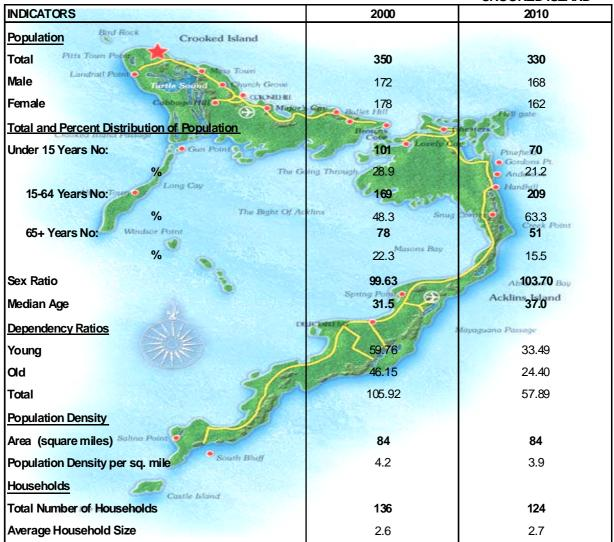
		PAGE NO.
	3. Supplementary Questionnaire	64 – 71
	4. Institutional Questionnaire	<b>72 – 78</b>
	5. Vacant Questionnaire.	79 - 81
II	Concepts and Definitions	82 - 91
Ш	Boundary Description for Supervisory Districts	92 - 101
IV	List of Area Managers and Supervisors	102 - 105

### CROOKED ISLAND

Crooked Island is a place for relaxing and doing absolutely nothing. It is a very secluded island with an abundance of bird life that thrives on the cliffs and reefs.

### KEY DEMOGRAPHIC AND SOCIAL INDICATORS CENSUS 2000 AND 2010

#### **CROOKED ISLAND**



<u>Please Note:</u> Age-Not Stated is not included in the calculations of the following indicators:-Percent Distribution of the Population, Median Age and Dependency Ratios.

### TOTAL POPULATION BY ISLAND AND SEX FOR CENSUS YEARS: 1901 - 2010

TABLE 1.0

TABLE 1.0														
ISLAND	POPULAT	TION 1901	POPULATION 1911		POPULAT	TION 1921	POPULAT	TION 1931	POPULAT	TON 1943	POPULATION 1953		POPULATION 1963	
	MALE	FEMALE	MALE	FEMALE	MALE	FEMALE	MALE	FEMALE	MALE	FEMALE	MALE	FEMALE	MALE	FEMALE
ALL BAHAMAS	25,000	28,735	24,975	30,696	23,790	29,241	27,847	31,981	32,124	36,722	39,338	45,503	63,485	66,73
NEW PROVIDENCE	5,492	7,042	5,899	7,655	5,676	7,299	8,876	10,880	13,488	15,903	21,365	24,760	38,941	41,96
GRAND BAHAMA	869	911	784	1,040	731	964	1,099	1,142	1,117	1,216	2,186	1,909	4,484	3,74
ABACO	1,568	1,746	2,234	2,229	1,912	2,081	2,105	2,128	1,697	1,764	1,656	1,751	3,531	2,95
ACKLINS	704	861	725	1,008	762	1,049	753	1,012	763	981	451	822	510	70
ANDROS	3,192	3,155	3,875	3,670	3,431	3,545	3,577	3,494	3,156	3,562	3,327	3,809	3,565	3,89
BERRY ISLANDS	210	172	279	208	148	180	95	127	196	207	183	144	158	10
BIMINI	272	291	235	270	361	277	402	354	374	351	703	627	833	82
CAT ISLAND	2,090	2,568	2,090	2,982	1,771	2,502	1,808	2,151	1,782	2,088	1,341	1,860	1,400	1,73
CROOKED ISLAND	731	866	596	945	547	934	506	823	406	672	263	573	320	46
ELEUTHERA	4,159	4,574	2,852	3,681	2,783	3,265	2,997	3,171	3,151	3,279	2,942	3,128	3,631	3,61
EXUMA & CAYS	1,373	1,713	1,406	2,059	1,600	2,130	1,677	2,097	1,777	2,007	1,153	1,766	1,609	1,83
HARBOUR ISLAND & SPANISH WELLS	844	922	761	825	721	778	629	730	671	763	721	805	892	954
INAGUA	748	705	589	754	468	469	334	333	454	436	498	501	606	634
LONG CAY	257	242	140	236	68	98	60	84	31	70	29	51	10	1:
LONG ISLAND	1,610	1,952	1,765	2,394	2,023	2,636	2,085	2,430	2,199	2,365	1,689	2,066	2,037	2,13
MAYAGUANA	161	174	148	210	173	259	233	285	273	318	283	332	316	39
RAGGED ISLAND	192	173	165	188	173	193	209	215	191	226	157	163	173	19
SAN SALVADOR & RUM CAY	528	668	432	615	442	582	402	525	398	514	391	436	469	57

#### TOTAL POPULATION BY ISLAND AND SEX FOR CENSUS YEARS: 1901 - 2010

TABLE 1.0 (CONT'D)

TABLE 1.0 (CONT'D)	POPULAT	TON 1970	POPULAT	TION 1980	POPULAT	TON 1990	POPULAT	TON 2000	POPULATION 2010		
ISLAND	MALE	FEMALE	MALE	FEMALE	MALE	FEMALE	MALE	FEMALE	MALE	FEMALE	
ALL BAHAMAS	83,661	85,151	101,774	107,731	124,958	130,091	147,715	155,896	170,257	181,204	
NEW PROVIDENCE	49,602	51,901	64,861	70,576	83,515	88,681	101,558	109,274	117,909	128,420	
GRAND BAHAMA	13,598	12,261	16,694	16,408	20,060	20,838	23,024	23,970	24,996	26,372	
ABACO	3,397	3,104	3,746	3,525	5,201	4,802	6,711	6,459	8,902	8,322	
ACKLINS	394	542	281	337	186	219	227	201	320	245	
ANDROS	4,311	4,534	3,981	4,326	4,109	4,068	3,780	3,906	3,769	3,721	
BERRY ISLANDS	300	143	298	211	349	279	416	293	461	346	
BIMINI	797	706	751	660	850	789	886	831	1,063	925	
CAT ISLAND	1,225	1,432	1,075	1,140	875	823	854	793	808	714	
CROOKED ISLAND	305	384	246	272	204	208	172	178	168	162	
ELEUTHERA	3,769	3,767	4,199	4,132	4,019	3,974	3,933	4,066	4,058	4,144	
EXUMA & CAYS	1,837	1,930	1,786	1,884	1,836	1,720	1,875	1,696	3,468	3,460	
HARBOUR ISLAND & SPANISH WELLS	931	1,001	1,079	1,221							
HARBOUR ISLAND					610	609	799	840	873	889	
INAGUA	554	555	462	462	518	467	476	493	465	448	
LONG CAY	12	14	19	16							
LONG ISLAND	1,895	1,966	1,641	1,763	1,503	1,446	1,533	1,459	1,535	1,559	
MAYAGUANA	249	332	220	244	145	167	129	130	143	134	
RAGGED ISLAND	103	105	82	82	52	37	44	28	44	28	
RUM CAY					26	27	45	35	52	47	
SAN SALVADOR & RUM CAY	382	474	353	472							
SAN SALVADOR					224	241	497	473	469	471	
SPANISH WELLS					676	696	756	771	754	797	

NOTE:- 1. Data for Long Cay have been added to Crooked Island for the years 1990-2010

<sup>2.</sup> Data for Harbour Island and Spanish Wells and San Salvador and Rum Cav have been disaggregated for the years 1990 - 2010

# PERCENT DISTRIBUTION OF TOTAL POPULATION BY ISLAND FOR CENSUS YEARS: 1953 - 2010

TABLE 1.1

TABLE 1.1							
ISLAND	1953	1963	1970	1980	1990	2000	2010
ALL BAHAMAS	100.0	100.0	100.0	100.0	100.0	100.0	100.0
NEW PROVIDENCE	54.37	62.13	60.13	64.65	67.51	69.44	70.09
GRAND BAHAMA	4.83	6.32	15.32	15.80	16.03	15.48	14.62
ABACO	4.02	4.98	3.85	3.47	3.92	4.34	4.90
ACKLINS	1.50	0.93	0.56	0.30	0.16	0.14	0.16
ANDROS	8.41	5.73	5.24	3.97	3.21	2.53	2.13
BERRY ISLANDS	0.39	0.20	0.26	0.24	0.25	0.23	0.23
BIMINI	1.57	1.27	0.89	0.67	0.64	0.57	0.57
CAT ISLAND	3.77	2.40	1.57	1.06	0.67	0.54	0.43
CROOKED ISLAND	1.09	0.61	0.42	0.26	0.17	0.11	0.09
ELEUTHERA	7.13	5.59	3.70	3.98	3.13	2.63	2.33
EXUMA & CAYS	3.44	2.64	2.23	1.75	1.39	1.18	1.97
HARBOUR ISLAND & SPANISH WELLS	1.80	1.42	1.91	1.10			
HARBOUR ISLAND					0.48	0.54	0.50
INAGUA	1.18	0.95	0.66	0.44	0.39	0.32	0.26
LONG ISLAND	4.43	3.21	2.29	1.62	1.16	0.99	0.88
MAYAGUANA	0.72	0.54	0.34	0.22	0.12	0.09	0.08
RAGGED ISLAND	0.38	0.28	0.12	0.08	0.03	0.02	0.02
SAN SALVADOR & RUM CAY	0.97	0.80	0.51	0.39			
RUM CAY					0.02	0.03	0.03
SAN SALVADOR					0.18	0.32	0.27
SPANISH WELLS					0.54	0.50	0.44

NOTE:- Data for Harbour Island and Spanish Wells and San Salvador and Rum Cay have been disaggregated for the years 1990 - 2010

#### TOTAL POPULATION BY AGE AND SEX FOR CENSUS YEARS: 1931 - 2010

TABLE 1.2

TABLE 1.2 ALL BAHAM												MAS						
	193	31	19	43	195	3	196	33	197	70	19	80	199	90	20	00	20	10
AGE GROUP	MALE	FEMALE	MALE	FEMALE	MALE	FEMALE	MALE	FEMALE	MALE	FEMALE								
TOTAL	27,847	31,981	32,124	36,722	39,338	45,503	63,485	66,735	83,661	85,151	101,774	101,774	124,958	130,091	147,715	155,896	170,257	181,204
UNDER 1 YEAR	748	762	965	947	1,578	1,505			2,447	2,340			2,899	2,783	2,929	2,979	3,171	3,002
1 - 4	3,557	3,607	3,979	3,912	4,941	5,230	12,294	12,148	11,189	10,875	13,052	12,985	10,576	10,367	11,737	11,475	12,205	12,352
5-9	3,710	3,758	4,377	4,359	5,339	5,251	9,706	9,758	13,325	12,847	13,856	13,916	12,779	12,337	16,014	15,634	15,704	15,827
10 - 14	3,788	3,887	3,761	3,782	4,881	4,814	6,800	6,746	10,233	10,345	13,179	13,297	12,083	11,863	14,149	14,412	15,942	15,916
15 - 19	3,254	3,672	3,014	3,617	3,559	4,365	5,226	5,388	7,107	7,509	13,038	13,037	12,432	12,463	13,355	13,084	15,686	15,496
20 - 24	2,533	3,276	2,909	3,695	3,019	3,888	5,272	5,632	6,205	6,462	10,064	10,775	11,667	11,845	12,140	12,632	13,140	13,359
25 - 29	1,685	2,467	2,850	3,192	2,649	3,377	4,797	5,023	6,847	6,854	7,644	8,301	11,840	12,166	13,110	13,794	12,627	13,839
30 - 34	1,212	1,650	2,202	2,585	2,328	3,085	3,846	3,984	5,898	5.577	6,116	6,723	9,533	10,342	12,601	13,516	13,102	14,081
35 - 39	1,342	1,942	1,718	2,198	2,600	3,018	0,0 .0	0,00 .	4,664	4,596	5,573	6,156	7,143	7,766	12,438	13,449	13,935	15,120
40 - 44	,	,			·	•	0.050	0.700	•	·			•	•	•		•	
45 - 49	1,107	1,331	1,291	1,758	2,169	2,611	6,056	6,700	3,749	3,848	4,643	5,046	5,646	5,939	9,971	11,043	12,629	13,609
	1,183	1,523	1,020	1,518	1,649	2,009			3,015	3,193	3,695	3,965	4,955	5,309	7,617	8,210	12,038	12,950
50- 54	946	979	958	1,343	1,184	1,672	5,010	5,323	2,852	3,023	2,927	3,299	3,904	4,350	5,749	6,229	9,025	10,241
55 - 59	839	959	922	1,068	873	1,207			2,282	2,256	2,193	2,564	3,012	3,300	4,768	5,374	6,502	7,226
60 - 64	602	667	723	880	763	1,024	2,434	3,054	1,494	1,923	2,041	2,408	2,210	2,637	3,750	4,261	4,747	5,392
65 - 69	362	488	555	635	618	867			1,092	1,453	1,627	2,000	1,612	2,072	2,651	3,155	3,702	4,472
70 - 74					458	628			548	852	997	1,425	1,405	1,890	1,689	2,383	2,610	3,279
75 - 79	517	792	743	1,111	293	411	1,829	2,821	332	536	560	872	865	1,269	1,039	1,576	1,545	2,110
80 - 84					119	210			216	382	258	477	461	776	714	1,205	885	1,324
85 AND OVER					60	89			166	280	169	357	246	532	430	935	550	1,152
NOT STATED	462	221	137	122	258	242	215	158			142	128	9,690	10,085	864	550	512	457

#### PERCENT DISTRIBUTION OF TOTAL POPULATION BY AGE AND SEX FOR CENSUS YEARS 1953 - 2010

TABLE 1.3 ALL BAHAMAS 1953 2000 1963 1970 1980 1990 2010 Age Female Total Male Female Total Male Total Male Female 50.44 100.00 48.58 51.00 100.00 48.65 All Ages 100.00 46.37 53.63 100.00 48.75 51.25 100.00 49.56 51.42 100.00 49.00 51.35 100.00 48.44 51.56 0 - 4 15.62 7.86 7.94 18.77 9.44 9.33 15.91 8.08 7.83 12.43 6.23 6.20 10.44 5.28 5.16 9.59 4.83 4.76 8.74 4.37 4.37 5 - 9 12.48 6.29 6.19 14.95 7.46 7.49 15.50 7.89 7.61 13.26 6.62 6.64 9.85 5.01 4.84 10.42 5.27 5.15 8.97 4.47 4.50 10 - 14 11.43 5.75 10.40 5.22 6.13 12.64 6.29 6.35 9.39 4.65 9.41 4.53 5.67 5.18 12.19 6.06 4.74 4.66 4.75 9.06 4.54 15 - 19 9.43 4.19 5.14 8.15 4.01 4.14 8.66 4.21 4.45 12.44 6.22 6.22 9.76 4.87 4.89 8.71 4.40 4.31 8.87 4.46 4.41 20 -24 8.14 3.56 4.58 8.37 4.05 4.32 7.50 3.68 3.83 9.95 4.80 5.14 9.21 4.57 4.64 8.16 4.00 4.16 7.54 3.74 3.80 25 - 29 7.10 3.12 3.98 7.54 3.68 3.86 8.12 4.06 7.61 3.65 3.96 9.41 4.64 4.77 8.86 4.32 4.54 7.53 3.59 3.94 4.06 30 - 346.38 2.74 3.64 6.01 2.95 3.06 6.80 3.49 3.30 6.13 2.92 3.21 7.79 3.74 4.05 8.60 4.15 4.45 7.73 3.73 4.01 3.56 35 - 396.62 3.06 5.49 2.76 2.72 5.60 2.66 2.94 5.84 2.80 3.04 8.53 4.10 4.43 8.27 3.96 4.30 9.08 4.65 5.15 3.08 40 - 44 5.63 2.56 4.50 2.22 2.28 4.62 2.21 2.41 4.54 2.21 2.33 6.92 3.28 3.64 7.47 3.59 3.87 2.37 45 - 49 4.31 1.94 3.68 1.79 1.89 3.66 1.77 1.89 4.02 1.94 2.08 5.21 2.51 2.70 7.11 3.43 3.68 4.09 7.94 3.85 1.97 1.40 50 - 54 3.37 3.48 1.69 1.79 2.97 1.40 1.57 3.24 1.53 1.71 3.95 1.89 2.06 5.48 2.57 2.91 1.42 55 - 59 2.45 1.03 1.34 1.22 2.47 1.29 1.85 2.34 2.69 1.35 2.12 1.05 1.18 3.34 1.57 1.77 3.91 2.06 4.21 1.87 1.21 60 - 64 2.11 0.90 2.02 0.89 1.73 0.97 0.86 1.03 1.35 1.14 1.15 1.90 2.64 1.24 1.40 2.88 1.53 1.02 65 - 691.75 0.73 1.51 0.65 0.86 1.16 0.78 0.95 1.44 0.63 0.81 1.91 0.87 1.04 2.33 1.05 1.27 0.74 70 - 74 1.28 0.54 0.83 0.32 0.50 0.68 0.48 0.68 1.29 0.55 0.74 1.34 0.56 0.78 1.68 0.74 0.93 3.57 1.40 2.17 0.48 0.83 0.35 0.51 0.32 75 - 79 0.20 0.35 0.27 0.41 0.84 0.33 0.50 0.86 0.34 0.52 1.04 0.44 0.60 0.25 80 - 84 0.39 0.14 0.35 0.13 0.23 0.25 0.12 0.23 0.48 0.18 0.30 0.63 0.23 0.40 0.63 0.25 0.38 85 And Over 0.10 0.07 0.18 0.26 0.10 0.16 0.25 0.08 0.17 0.31 0.10 0.21 0.45 0.15 0.30 0.48 0.15 0.33 0.29 0.17 0.12 Not Stated 0.59 0.30 0.13 0.07 0.06 7.75 3.80 3.95 0.47 0.28 0.19 0.28 0.15 0.13

#### SEX RATIO BY ISLAND FOR CENSUS YEARS: 1953 - 2010

TABLE 1.4

	SEX RATIO, MALES PER 100 FEMALES											
ISLAND	1953	1963	1970	1980	1990	2000	2010					
ALL BAHAMAS	86.45	95.13	98.25	94.47	96.05	94.75	93.96					
NEW PROVIDENCE	86.29	92.79	95.57	91.90	94.17	92.94	91.82					
GRAND BAHAMA	114.51	119.70	110.90	101.74	96.27	96.05	94.78					
ABACO	94.57	119.33	109.44	106.27	108.31	103.90	106.97					
ACKLINS	54.87	72.14	72.69	83.38	84.93	112.94	130.61					
ANDROS	87.35	91.50	95.08	92.02	101.01	96.77	101.29					
BERRY ISLANDS	127.08	146.30	209.79	141.23	125.09	141.98	133.24					
BIMINI	112.12	100.97	112.89	113.79	107.73	106.62	114.92					
CAT ISLAND	72.10	80.88	85.54	94.30	106.32	107.69	113.17					
CROOKED ISLAND	45.90	68.67	79.43	90.44	98.08	96.63	103.70					
ELEUTHERA	94.05	100.41	100.05	101.62	101.13	96.73	97.92					
EXUMA & CAYS	65.29	87.88	95.18	94.80	106.74	110.55	100.23					
HARBOUR ISLAND & SPANISH WELLS	89.57	93.50	93.01	88.37								
HARBOUR ISLAND					100.16	95.12	98.20					
NAGUA	99.40	95.58	99.82	100.00	110.92	96.55	103.79					
ONG CAY	56.86	83.33	85.71	118.75								
LONG ISLAND	81.75	95.23	96.39	93.08	103.94	105.07	98.46					
MAYAGUANA	85.24	80.82	75.00	90.16	86.83	99.23	106.72					
RAGGED ISLAND	96.32	87.37	98.10	100.00	140.54	157.14	157.14					
SAN SALVADOR & RUM CAY	89.68	81.42	80.59	74.79								
RUM CAY					96.30	128.57	110.64					
SAN SALVADOR					92.95	105.07	99.58					
SPANISH WELLS					97.13	98.05	94.60					

NOTE:- 1. Data for Long Cay have been added to Crooked Island for the years 1990-2010

<sup>2.</sup> Data for Harbour Island and Spanish Wells and San Salvador and Rum Cay have been disaggregated for the years 1990 - 2010

## SEX RATIO BY 5 YEAR AGE - GROUPS FOR CENSUS YEARS: 1953 - 2010

TABLE 1.5 ALL BAHAMAS

TABLE 1.5						ALL	RAHAMA2
AGE GROUP			Sex Ratio Ma	ales per 100	Females		
AGE GROOF	1953	1963	1970	1980	1990	2000	2010
TOTAL	86.45	95.13	98.25	94.47	96.05	94.75	93.69
0 - 4	96.79	101.2	103.19	100.52	102.47	101.47	100.14
5 - 9	101.68	99.47	103.72	99.57	103.58	102.43	99.22
10 - 14	101.39	100.8	98.92	99.11	101.85	98.18	100.16
15 - 19	81.53	96.99	94.65	100.01	99.75	102.07	101.23
20 - 24	77.65	93.61	96.02	93.4	98.5	96.11	98.36
25 - 29	78.44	95.5	99.9	92.09	97.32	95.04	91.24
30 - 34	75.46	96.54	105.06	90.97	92.18	93.23	93.05
35 - 39	86.15		101.48	90.53	92	92.48	92.16
40 - 44	83.07	90.39	97.43	92.01	95.07	90.29	92.8
45 - 49	82.08		94.43	93.19	93.33	92.78	92.96
50 - 54	70.81	94.12	94.34	88.72	89.75	92.29	88.13
55 - 59	72.33		101.15	85.53	91.27	88.72	89.98
60 - 64	74.51	79.70	77.69	84.73	83.8	88.01	88.04
65 - 69	71.28		75.15	81.35	77.8	84.03	82.78
70 - 74	72.93		64.32	69.96	74.34	70.88	79.6
75 - 79	71.29		61.94	64.22	68.16	65.93	73.22
80 - 84	56.67		56.54	54.09	59.41	59.25	66.84
85 AND OVER	67.42	64.84	59.29	47.34	46.24	45.99	47.74

#### LAND AREA AND DENSITY OF POPULATION BY ISLAND, CENSUS YEARS 1901 - 2010

TABLE 1.6																				ALL BAH	AMAS
	LAND	POPUL/		POPULA 191		POPUL 193			ATION	POPUL 19		POPUL.		POPUL 196		POPUL 197		POPUL 198		POPULA 199	
ISLAND	LAND AREA (SQUARE MILES)	TOTAL	POP. PER SQ. MILE	TOTAL	POP. PER SQ. MILE	TOTAL	POP. PER SQ. MILE	TOTAL	POP. PER SQ. MILE	TOTAL	POP. PER SQ. MILE	IOIAL	POP. PER SQ. MILE	TOTAL	POP. PER SQ. MILE	TOTAL	POP. PER SQ. MILE	TOTAL	POP. PER SQ. MILE	TOTAL	POP. PER SQ. MILE
TOTAL WITH OTHER CAYS ADDED	5,382	53,735	10.0	55,944	10.4	53,031	9.9	59,828	11.1	68,846	12.8	84,841	15.8	130,220	24.2	169,534	31.5	209,505	38.9	255,049	47.4
NEW PROVIDENCE	80	12,534	156.7	13,554	169.4	12,975	162.2	19,756	247.0	29,391	367.4	46,125	576.4	80,907	1011.3	102,005	1,257.1	135,437	1,692.9	172,196	2152.2
GRAND BAHAMA	530	1,780	3.4	1,824	3.2	1,695	3.2	2,241	4.2	2,333	4.4	4,095	7.7	8,230	15.5	25,943	49.0	33,102	62.5	40,898	77.2
ABACO	649	3,314	5.1	4,463	6.9	3,993	6.2	4,233	6.5	3,461	5.3	3,407	5.2	6,490	10.0	6,507	10.0	7,271	11.2	10,003	15.4
ACKLINS	192	1,565	8.2	1,733	9.0	1,811	9.4	1,765	9.2	1,744	9.1	1,273	6.6	1,217	6.3	936	4.9	618	3.2	405	2.1
ANDROS	2,300	6,347	2.8	7,545	3.3	6,976	3.0	7,071	3.1	6,718	2.9	7,136	3.1	7,461	3.2	8,889	3.9	8,307	3.6	8,177	3.6
BERRY ISLANDS	12	384	31.8	487	40.6	328	27.3	222	18.5	403	33.6	327	27.3	266	22.2	443	36.9	509	42.4	628	52.3
BIMINI, CAY LOBOS & CAY SAL	11	563	51.2	505	45.9	638	58.0	756	68.7	725	65.9	1,330	120.9	1,658	150.7	1,533	139.4	1,411	128.3	1,639	149.0
CAT ISLAND	150	4,658	31.1	5,072	33.8	4,273	28.5	3,959	36.4	3,870	25.8	3,201	21.3	3,131	20.9	2,658	17.7	2,215	14.8	1,698	11.3
CROOKED ISLAND	84	1,597	19.0	1,541	18.0	1,481	17.6	1,329	15.8	1,078	12.8	836	9.9	766	9.1	689	8.2	518	6.2	412	4.4
ELEUTHERA HARBOUR ISLAND & SPANISH WELLS	200	10,499	52.5	8,119	40.6	7,547	37.7	7,527	36.6	7,864	39.3	7,596	38.0	9,093	45.5	9,501	47.5	10,631	53.2	10,584	52.9
EXUMA & CAYS	112	3,086	27.6	3,465	30.9	3,730	33.3	3,774	33.7	3,784	33.8	2,919	26.1	3,440	30.7	3,777	33.7	3,670	32.8	3,556	31.8
INAGUA	599	1,453	6.0	1,343	2.2	937	1.6	667	1.1	890	1.5	999	1.7	1,240	2.1	1,109	1.9	924	1.5	985	1.6
LONG CAY	9	499	55.4	376	41.8	166	18.4	144	16.0	101	11.2	80	8.9	22	2.4	26	2.9	35	3.9		
LONG ISLAND	230	3,562	15.5	4,159	18.1	4,659	20.3	4,515	19.6	4,564	19.8	3,755		4,176	18.2	3,869	16.8	3,404	14.8	2,949	12.8
MAYAGUANA	110	335	3.0	358	3.3		3.9	518	4.7	591	5.4	615		707	6.4	584	5.3	464	4.2	312	2.8
RAGGED ISLAND	14	365	28.1	353	25.2	366	26.1	424	30.3	417	29.8	320	22.9	371	26.5	208	14.9	164	11.7	89	6.4
SAN SALVADOR & RUM CAY	90	1,196	13.3	1,047	11.6	1,024	11.4	927	10.3	912	10.1	827	9.2	1,045	11.6	857	9.5	825	9.2	518	5.8

SQ. - SQUARE

### LAND AREA AND DENSITY OF POPULATION BY ISLAND, CENSUS YEARS 1901 - 2010

TABLE 1.6 (CONT'D)		ALL BAH	AMAS		
	LAND	POPUL 200		POPUL 201	
ISLAND	AREA (SQUARE MILES)	TOTAL	POP. PER SQ. MILE	TOTAL	POP. PER SQ. MILE
TOTAL WITH OTHER CAYS ADDED	5,382	303,611	56.4	351,461	65.3
NEW PROVIDENCE	80	210,832	2,635.4	246,329	3079.1
GRAND BAHAMA	530	46,994	88.7	51,368	96.9
ABACO	649	13,170	20.3	17,224	26.5
ACKLINS	192	428	2.2	565	2.9
ANDROS	2,300	7,686	3.3	7,490	3.3
BERRY ISLANDS	12	709	59.1	807	67.3
BIMINI, CAY LOBOS & CAY SAL	11	1,717	156.1	1,988	180.7
CAT ISLAND	150	1,647	11.0	1,522	10.1
CROOKED ISLAND	84	350	4.2	330	3.9
ELEUTHERA HARBOUR ISLAND & SPANISH WELLS	200	11,165	55.8	11,515	57.6
EXUMA & CAYS	112	3,571	31.9	6,928	61.9
INAGUA	599	969	1.6	913	1.5
LONG CAY	9		0.0		0.0
LONG ISLAND	230	2,992	13.0	3,094	13.5
MAYAGUANA	110	259	2.4	277	2.5
RAGGED ISLAND	14	72	5.1	72	5.1
SAN SALVADOR & RUM CAY	90	1,050	11.7	1,039	11.5

TABLE 1.7

			INTERCENSA	AL INCREASE	
CENSUS YEAR AND DATE	POPULATION	ABSOLUTE INCREASE/ DECREASE	%	AVERAGE ANNUAL INCREASE/DECREASE	AVERAGE ANNUAL GROWTH
1838	21,794	-	-	-	-
1845	26,491	4,697	21.55	671.0	3.1
1851	27,519	1,028	3.88	171.3	0.6
1861	35,487	7,968	28.95	796.8	2.9
1871	39,162	3,675	10.36	367.5	1.0
1881	43,521	4,359	11.13	435.9	1.1
1891	47,565	4,044	9.29	404.4	0.9
1901 - 14th April	53,735	6,170	12.97	617.0	1.3
1911 - 2nd April	55,944	2,209	4.11	220.9	0.4
1921 - 24th April	53,031	-2,913	-5.21	-291.3	-0.6
1931 - 26th April	59,828	6,797	12.82	679.7	1.2
1943 - 25th April	68,846	9,018	15.07	751.5	1.2
1953 - 6th December	84,841	15,995	23.23	1,599.5	2.0
1963 - 15th November	130,220	45,379	53.49	4,537.9	4.4
1970 - 7th April	168,812	38,592	29.64	5,513.1	3.8
1980 - 12th May	209,505	40,693	24.11	4,069.3	2.2
1990 - 1st May	255,049	45,544	21.74	4,554.4	2.0
2000 - 1st May	303,611	48,562	19.04	4,856.2	1.8
2010 - 1st May	351,461	47,850	15.8	4,785.0	1.6

# TOTAL POPULATION BY SEX, ISLAND AND NUMBER OF HOUSEHOLDS

**TABLE 2.0** 

ISLAND/	TOTAL			TOTAL NUMBER OF
SUPERVISORY DISTRICT	POPULATION	MALE	FEMALE	HOUSEHOLDS
ALL BAHAMAS	351,461	170,257	181,204	102,862
NEW PROVIDENCE	246,329	117,909	128,420	70,222
YAMACRAW	7,716	3,573	4,143	2,305
ELIZABETH	13,233	7,082	6,151	3,451
ST. ANNE'S	8,741	4,286	4,455	2,484
FOX HILL	9,603	4,667	4,936	2,542
MONTAGU	9,897	4,689	5,208	3,234
SEA BREEZE	10,671	4,906	5,765	3,025
MARATHON	8,531	3,970	4,561	2,485
ST. THOMAS MOORE	10,450	5,143	5,307	3,166
FARM ROAD AND CENTREVILLE	9,967	4,868	5,099	2,989
ENGLERSTON	11,076	5,314	5,762	2,994
GARDEN HILLS	11,257	5,423	5,834	3,288
KENNEDY	9,179	4,330	4,849	2,428
SOUTH BEACH	9,744	4,483	5,261	2,624
BAIN AND GRANTS TOWN	8,743	4,264	4,479	2,493
ST. CECELIA	9,494	4,546	4,948	2,614
GOLDEN GATES	7,682	3,570	4,112	2,077
BAMBOO TOWN	10,380	4,869	5,511	2,838
PINEWOOD	8,715	3,987	4,728	2,152
BLUE HILLS	13,062	6,140	6,922	3,608
CARMICHAEL	8,489	3,968	4,521	2,243
GOLDEN ISLES	13,762	6,739	7,023	4,028
FORT CHARLOTTE	8,292	4,049	4,243	2,639
MOUNT MORIAH	8,345	3,799	4,546	2,307
CLIFTON	9,323	4,561	4,762	2,868
KILLARNEY	9,977	4,683	5,294	3,340

# TOTAL POPULATION BY SEX, ISLAND AND NUMBER OF HOUSEHOLDS

# TABLE 2.0 CONT'D

TABLE 2.0 CONT'D				TOTAL
ISLAND/ SUPERVISORY DISTRICT	TOTAL POPULATION	MALE	FEMALE	NUMBER OF HOUSEHOLDS
OU ERVISORT DISTRICT	TOTOLATION	WALL	ILWALL	HOUSEHOLDS
GRAND BAHAMA	51,368	24,996	26,372	15,140
WEST END	4,574	2,255	2,319	1,264
EIGHT MILE ROCK	9,640	4,741	4,899	2,704
PINERIDGE	8,419	4,116	4,303	2,329
LUCAYA	10,172	4,915	5,257	3,327
MARCO CITY	8,436	3,923	4,513	2,349
HIGH ROCK	10,127	5,046	5,081	3,167
ABACO	17,224	8,902	8,322	5,197
NORTH ABACO	9,578	4,870	4,708	2,681
SOUTH ABACO	7,646	4,032	3,614	2,516
ACKLINS	565	320	245	209
ANDROS	7,490	3,769	3,721	2,373
NORTH ANDROS	3898	1943	1955	1189
SOUTH ANDROS	3,592	1,826	1,766	1,184
BERRY ISLANDS	807	461	346	342
BIMINIS	1,988	1,063	925	751
CAT ISLAND	1,522	808	714	608
CROOKED ISLAND	330	168	162	124
ELEUTHERA	8,202	4,058	4,144	2,718
NORTH ELEUTHERA	3247	1633	1614	1071
SOUTH ELEUTHERA	4,955	2,425	2,530	1,647
EXUMA AND CAYS	6928	3468	3460	2028
HARBOUR ISLAND	1762	873	889	597
INAGUA	913	465	448	319
LONG ISLAND	3,094	1,535	1,559	1,119
MAYAGUANA	277	143	134	107
RAGGED ISLAND	72	44	28	26
RUM CAY	99	52	47	40
SAN SALVADOR	940	469	471	342
SPANISH WELLS	1551	754	797	600

# 2010 CENSUS BUILDING AND HOUSING STOCK

TABLE 3.0

ISLAND/	NUMBER OF	NUMBER OF	NUMBER OF OCCUPIED	NUMBER OF VACANT
SUPERVISORY DISTRICT	BUILDING UNITS	DWELLING UNITS	DWELLING UNITS	DWELLING UNITS
ALL BAHAMAS	96,863	126,493	102,862	23,631
NEW PROVIDENCE	57,642	79,311	70,222	9,089
YAMACRAW	1,925	2,537	2,305	232
ELIZABETH	2,123	3,859	3,451	408
ST. ANNE'S	2,365	2,801	2,484	317
FOX HILL	2,182	2,876	2,542	334
MONTAGU	2,834	3,954	3,234	720
SEA BREEZE	2,424	3,295	3,025	270
MARATHON	2,101	2,718	2,485	233
ST. THOMAS MOORE	3,215	3,532	3,166	366
FARM ROAD AND CENTREVILLE	2,837	3,277	2,989	288
ENGLERSTON	2,630	3,301	2,994	307
GARDEN HILLS	2,256	3,585	3,288	297
KENNEDY	1,819	2,691	2,428	263
SOUTH BEACH	1,992	2,920	2,624	296
BAIN AND GRANTS TOWN	2,469	2,728	2,493	235
ST. CECELIA	2,360	2,863	2,614	249
GOLDEN GATES	1,690	2,250	2,077	173
BAMBOO TOWN	2,071	3,138	2,838	300
PINEWOOD	1,818	2,290	2,152	138
BLUE HILLS	2,432	4,039	3,608	431
CARMICHAEL	1,808	2,440	2,243	197
GOLDEN ISLES	2,820	4,587	4,028	559
FORT CHARLOTTE	1,977	3,106	2,639	467
MOUNT MORIAH	1,799	2,509	2,307	202
CLIFTON	3,026	4,048	2,868	1,180
KILLARNEY	2,669	3,967	3,340	627
GRAND BAHAMA	13,697	20,337	15,140	5,197
WEST END	1,472	1,618	1,264	354
EIGHT MILE ROCK	2,774	3,354	2,704	650
PINERIDGE	2,249	2,851	2,329	522
LUCAYA	2,267	5,223	3,327	1,896
MARCO CITY	1,962	2,654	2,349	305
HIGH ROCK	2,973	4,637	3,167	1,470

# 2010 CENSUS BUILDING AND HOUSING STOCK

TABLE 3.0 CONT'D

ISLAND/ SUPERVISORY DISTRICT	NUMBER OF BUILDING UNITS	NUMBER OF DWELLING UNITS	NUMBER OF OCCUPIED DWELLING UNITS	NUMBER OF VACANT DWELLING UNITS
ABACO	6,786	8,113	5,197	2,916
NORTH ABACO	3,388	4,193	2,681	1,512
SOUTH ABACO	3,398	3,920	2,516	1,404
ACKLINS	416	328	209	119
ANDROS	3,482	3,280	2,373	907
NORTH ANDROS	1,614	1,525	1,189	336
SOUTH ANDROS	1,868	1,755	1,184	571
BERRY ISLANDS	645	758	342	416
BIMINIS	1,186	1,385	751	634
CAT ISLAND	608	990	608	382
CROOKED ISLAND	291	228	124	104
ELEUTHERA	4,371	4,267	2,718	1,549
NORTH ELETHUTHERA	1,571	1,693	1,071	622
SOUTH ELEUTHERA	2,800	2,574	1,647	927
EXUMA AND CAYS	2,901	2,875	2,028	847
HARBOUR ISLAND	876	966	597	369
INAGUA	443	383	319	64
LONG ISLAND	1,981	1,769	1,119	650
MAYAGUANA	180	160	107	53
RAGGED ISLAND	64	51	26	25
RUM CAY	100	83	40	43
SAN SALVADOR	523	469	342	127
SPANISH WELLS	671	740	600	140

## TOTAL POPULATION BY SEX AND AGE IN YEARS LAST BIRTHDAY

TABLE 4.9		CROOKED ISLAND						
		SI	≣X					
AGE IN YEARS LAST BIRTHDAY	TOTAL	MALE	FEMALE					
ALL AGES	330	168	162					
0 - 4	19	13	6					
UNDER ONE YEAR	3 4	2 3	1 1					
2 3	4 2	3 1	i 1					
4	6	4	2					
5 - 9 YEARS	18	6	12					
5 6	3 3	1 0	2 3					
7 8	3 4	3 0	0 4					
9	5	2	3					
<b>10 - 14 YEARS</b> 10	<b>33</b> 6	<b>16</b> 2	<b>17</b> 4					
11 12	9 6	5 2	4					
13 14	5 7	2 5	3 2					
15 - 19 YEARS	33	18	15					
15 16	7 6	4 4	3 2					
17	5	1	4					
18 19	7 8	5 4	2 4					
20 - 24 YEARS	22	12	10					
20 21	6 8	5 3	1 5					
22 23	2 3	1 2	1 1					
24	3	1	2					
<b>25 - 29 YEARS</b> 25	<b>10</b> 1	<b>6</b> 0	<b>4</b> 1					
26 27	1 1	1	0					
28	4	0 3	1					
29 <b>30 - 34 YEARS</b>	3 <b>21</b>	2 <b>10</b>	1 11					
30	6	5	1					
31 32	0 4	0 3	0 1					
33 34	7 4	2 0	5 4					
35 - 39 YEARS	22	14	8					
35 36	4 3	2 3	2					
37 38	3 5 5	5 4	0 1					
39	5	Ô	5					
40 - 44 YEARS	<b>26</b>	14	<b>12</b>					
40 41	8 4	5 1	3					
42 43	5 6	4 3	1 3					
44	3	1	2					

#### TOTAL POPULATION BY SEX AND AGE IN YEARS LAST BIRTHDAY

TABLE 4.9 CONT'D		CROOKED ISLAN					
		SE	≅x				
AGE IN YEARS LAST BIRTHDAY	TOTAL	MALE	FEMALE				
45 - 49 YEARS	34	20	14				
45 46	1 13	0 9	1 4				
47	7	4	3				
48 49	6 7	5 2	1 5				
50 - 54 YEARS	, 24	14	10				
50 - 54 TEARS	<b>24</b> 7	4	3				
51	4	3	1				
52 53	5 5	2 4	3 1				
54	3	1	2				
55 - 59 YEARS	9	4	5				
55 56	1 2	1 0	0 2				
57	1	1	0				
58 59	1 4	1 1	0 3				
60 - 64 YEARS			2				
60 - 64 TEARS	<b>8</b> 3	<b>6</b> 2	1				
61	3	2	1				
62 63	2 0	2 0	0 0				
64	Ö	Ö	Ö				
65 - 69 YEARS	14	1	13				
65	3	1	2				
66 67	3 3	0 0	3 3				
68	3	0	3				
69	2	0	2				
70 - 74 YEARS	8	4	4				
70 71	1 1	1 1	0 0				
72 70	3	1	2				
73 74	1 2	1 0	0 2				
75 - 79 YEARS	13	6	7				
75 76	4 1	2 1	2				
77	2	0	0 2				
78 79	4 2	2 1	2 1				
80 - 84 YEARS	9	2	7				
80	1	1	0				
81 82	1 2	0 0	1 2				
83	2	1	1				
84	3	0	3				
85 - 89 YEARS	3	0	3				
85 86	0 1	0 0	0 1				
87	2	0	2				
88 89	0 0	0 0	0 0				
90 YEARS AND OVER	4	2	2				
NOT STATED	0	0	0				

# TOTAL POPULATION BY SEX, AGE-GROUP AND MARITAL STATUS

TABLE 5.0 CROOKED ISLAND

TABLE 3.0						CROO	KLD ISLAND
			M	ARITAL STATUS	;		
AGE GROUP AND SEX	TOTAL	NEVER MARRIED	MARRIED	WIDOWED	DIVORCED	LEGALLY SEPARATED	NOT STATED
TOTAL	330	180	108	25	11	6	0
MALE FEMALE	168 162	97 83	60 48	3 22	4 7	4 2	0
0 - 14 YEARS	70	70	0	0	0	0	0
MALE	35	35	0	0	0	0	0
FEMALE	35	35	0	0	0	0	0
15 - 34 YEARS	86	73	10	1	2	0	0
MALE	46	42	4	0	0	0	0
FEMALE	40	31	6	1	2	0	0
35 - 49 YEARS	82	22	51	0	5	4	0
MALE	48	14	29	0	2	3	0
FEMALE	34	8	22	0	3	1	0
50 - 64 YEARS	41	12	25	1	2	1	0
MALE	24	5	16	1	2	0	0
FEMALE	17	7	9	0	Ō	1	0
65 - 74 YEARS	22	1	10	9	2	0	0
MALE	5	0	4	1	0	0	0
FEMALE	17	1	6	8	2	ő	Ö
75 YEARS AND OVER	29	2	12	14	0	1	0
MALE	10	1	7	1	0	1	0
FEMALE	19	1	5	13	0	Ô	Ö
NOT STATED	0	0	0	0	0	0	0

NOTE: "Marital Status" is the legal status of each individual in relation to the Marital Laws or Customs of The Bahamas

# POPULATION 15 YEARS AND OVER BY SEX, AGE-GROUP AND UNION STATUS

TABLE 6.0 **CROOKED ISLAND** 

					UNIO	N STATUS				
AGE-GROUP AND SEX	TOTAL		LEGALLY MARRIED			MARRIED BUT NOT IN A UNION	LEGALLY SEPARATED AND NOT IN A UNION	WIDOWED AND NOT IN A UNION	DIVORCED AND NOT IN A UNION	NOT STATED
TOTAL	260	102	108	6	2	0	6	25	11	0
MALE FEMALE	133 127	58 44		3	1 1	0	4 2	3 22	4 7	0 0
15 - 34 YEARS	86	70	10	1	2	0	0	1	2	0
MALE FEMALE	46 40	41 29	4 6	0	1 1	0	0	0 1	0 2	0 0
35 - 49 YEARS	82	20	51	2	0	0	4	0	5	0
MALE FEMALE	48 34	13 7		1 1	0	0	3 1	0 0	2 3	0 0
50 - 64 YEARS	41	9	25	3	0	0	1	1	2	0
MALE FEMALE	24 17	3 6		2	0	0	0 1	1 0	2 0	0 0
65 - 74 YEARS	22	1	10	0	0	0	0	9	2	0
MALE FEMALE	5 17	0 1	4 6	0	0	0	0 0	1 8	0 2	0
75 YEARS AND OVER	29	2	12	0	0	0	1	14	0	0
MALE FEMALE	10 19	1 1	7 5	0	0	0	1 0	1 13	0 0	0 0
NOT STATED	0	0	0	0	0	0	0	0	0	0

NOTE: "Union Status" identifies the type of relationship that a man or a woman was engaged in at the time of the census.

# TOTAL POPULATION BY SEX, AGE GROUP AND RELIGION

TABLE 7.0 CROOKED ISLAN												
				AC	SE-GROUP							
RELIGION AND SEX	TOTAL	0 - 4	5 -14	15 - 24	25 - 34	35 - 44	45 - 64	65 AND OVER	NOT STATED			
TOT AL	330	19	51	55	31	48	75	51	0			
MALE FEMALE	168 162	13 6	22 29	30 25	16 15	28 20	44 31	15 36	0 0			
ANGLICAN	80	6	16	15	4	10	19	10	0			
MALE FEMALE	36 44	4 2	4 12	7 8	2 2	6 4	8 11	5 5	0 0			
BAPTIST	103	6	15	15	8	15	22	22	0			
MALE FEMALE	51 52	4 2	8 7	9 6	4 4	9 6	12 10	5 17	0 0			
PENECOSTAL	19	1	5	3	1	6	1	2	0			
MALE FEMALE	11 8	0 1	3 2	2 1	1 0	4 2	1 0	0 2	0 0			
ROMAN CATHOLIC	12	0	1	1	2	1	7	0	0			
MALE FEMALE	10 2	0 0	1 0	0 1	2 0	1 0	6 1	0	0 0			
SEVENTH DAY ADVENTIST	91	6	14	17	10	13	20	11	0			
MALE FEMALE	50 41	5 1	6 8	10 7	4 6	8 5	13 7	4 7	0 0			
OTHER	7	0	0	0	1	2	1	3	0			
MALE	1	0	0	0	1	0	0	0	0			
FEMALE	6	0	0	0	0	2	1	3	0			
NONE	1	0	0	0	0	0	1	0	0			
MALE FEMALE	1 0	0 0	0 0	0 0	0 0	0 0	1 0	0 0	0 0			

**CROOKED ISLAND** AGE-GROUP 65 AND NOT 35 - 44 OVER RELIGION AND SEX TOTAL 0 - 4 5 -14 15 - 24 25 - 34 45 - 64 STATED **NOT STATED** 17

4

2

2

5

2

3

1

0

4

3

1

3

2

0

0

0

0

0

0

NOTE: The category "Other" includes the following religions: Brethren, Methodist and Other Christian Denominations.

0

0

0

8

9

TABLE 7.0 CONT'D

MALE

FEMALE

# TOTAL POPULATION BY SEX, AGE GROUP AND RACIAL GROUP

TABLE 8.0										CROOKE	D ISLAND
						AGE GRO	UP				
RACIAL GROUP AND SEX	TOTAL	0 - 9	10 - 19	20 - 29	30 - 39	40 - 49	50 - 59	60 - 69	70 - 79	80 AND OVER	NOT STATED
TOTAL	330	37	66	32	43	60	33	22	21	16	0
BLACK	312	37	65	30	41	57	29	19	18	16	0
OTHER RACES	14	0	0	1	1	2	4	3	3	0	0
NOT STATED	4	0	1	1	1	1	0	0	0	0	0
MALE	168	19	34	18	24	34	18	7	10	4	0
BLACK	160	19	34	17	23	33	17	5	8	4	0
OTHER RACES	7	0	0	0	1	1	1	2	2	0	0
NOT STATED	1	0	0	1	0	0	0	0	0	0	0
FEMALE	162	18	32	14	19	26	15	15	11	12	0
BLACK	152	18	31	13	18	24	12	14	10	12	0
OTHER RACES	7	0	0	1	1	1	3	1	1	0	0
NOT STATED	3	0	1	0	1	1	0	0	0	0	0

# TOTAL POPULATION BY SEX, AGE-GROUP AND COUNTRY OF CITIZENSHIP

TABLE 9.0 CROOKED IS								DISLAND	
				A	AGE-GROUP	•			
COUNTRY OF CITIZENSHIP AND SEX	TOTAL	0 - 4	5 - 19	20 - 29	30 - 39	40 - 49	50 - 64	65 AND OVER	NOT STATED
TOTAL	330	19	84	32	43	60	41	51	0
MALE FEMALE	168 162	13 6	40 44	18 14	24 19	34 26	24 17	15 36	0
**** AMERCIA NORTH ****									
TOTAL	10	0	1	0	1	0	4	4	0
MALE FEMALE	5 5	0 0	0 1	0	1 0	0	2 2	2 2	0 0
CANADA	2	0	0	0	0	0	0	2	0
MALE FEMALE	1 1	0	0	0		0	0	1 1	0
U.S.A.	8	0	1	0	1	0	4	2	0
MALE FEMALE	4 4	0 0	0 1	0	1 0	0	2 2	1	0 0
**** AMERCIA SOUTH ****									
TOTAL	2	0	0	0	1	1	0	0	0
MALE	0	0	0	0		0	0	0	0
FEMALE	2	0	0	0	1	1	0	0	0
GUYANA	2	0	0	0	1	1	0	0	0
MALE FEMALE	0 2	0 0	0 0	0		0 1	0 0	0 0	0 0
**** CARIBBEAN ****									
TOTAL	317	19	83	31	41	59	37	47	0
MALE FEMALE	162 155	13 6	40 43	17 14	23 18	34 25	22 15	13 34	0 0

# TOTAL POPULATION BY SEX, AGE-GROUP AND COUNTRY OF CITIZENSHIP

TABLE 9.0 CONT'D								CROOKE	DISLAND
				A	AGE-GROU	P			
COUNTRY OF CITIZENSHIP AND SEX	TOTAL	0 - 4	5 - 19	20 - 29	30 - 39	40 - 49	50 - 64	65 AND OVER	NOT STATED
BAHAMAS	300	19	82	29	37	54	33	46	0
MALE FEMALE	149 151	13 6	39 43	15 14		29 25	19 14	13 33	0 0
CUBA	1	0	0	0	1	0	0	0	0
MALE	0	0	0	0		0	0	0	0
FEMALE	1	0	0	0	1	0	0	0	0
HAITI	13	0	1	2	2	5	3	0	0
MALE	13	0	1	2	2	5	3	0	0
FEMALE	0	0	0	0	0	0	0	0	0
JAMAICA	3	0	0	0	1	0	1	1	0
MALE	0	0	0	0	0	0	0	0	0
FEMALE	3	0	0	0	1	0	1	1	0
NOT STATED	1	0	0	1	0	0	0	0	0
MALE	1	0	0	1	0	0	0	0	0
FEMALE	0	0	0	0	0	0	0	0	0

### POPULATION 3 YEARS AND OVER BY SEX, AGE-GROUP AND SCHOOL ATTENDANCE

**TABLE 10.0 CROOKED ISLAND** AGE GROUP 65 AND NOT 5 - 9 10 - 14 20 - 24 25 - 34 OVER STATED 3 - 4 15 - 19 35 - 44 45 - 64 SCHOOL ATTENDANCE AND SEX TOTAL **TOTAL** MALE FEMALE ATTENDING SCHOOL FULL-TIME MALE **FEMALE** ATTENDING SCHOOL PART-TIME MALE **FEMALE** NOT ATTENDING SCHOOL MALE FEMALE 

**NOT STATED** 

# POPULATION 15 YEARS AND OVER BY SEX, AGE GROUP AND EDUCATIONAL ATTAINMENT

TABLE 11.0 CROOKED ISLA									
EDUCATIONAL ATTAINMENT AND SEX		AGE GROUP							
	TOTAL	15 - 19	20 - 24	25 - 34	35 - 44	45 - 54	55 - 64	65 AND OVER	NOT STATED
TOTAL	260	33	22	31	48	58	17	51	0
MALE	133	18	12	16	28	34	10	15	0
FEMALE	127	15	10	15	20	24	7	36	0
NONE AND PRE-SCHOOL/									
KINDERGARTEN	8	0	0	0	0	4	2	2	0
MALE	6	0	0	0	0	4	2	0	0
FEMALE	2	0	0	0	0	0	0	2	0
PRIMARY 1 - 6 YEARS	32	0	0	0	1	1	2	28	0
MALE	11	0	0	0	1	1	1	8	0
FEMALE	21	0	0	0	0	0	1	20	0
SECONDARY 7 - 13+ YEARS	150	29	12	18	31	42	5	13	0
MALE	83	15	7	11	18	24	3	5	0
FEMALE	67	14	5	7	13	18	2	8	0
POST SECONDARY									
TECHNICAL/VOCATIONAL	17	0	1	3	9	3	1	0	0
MALE	11	0	0	2	7	2	0	0	0
FEMALE	6	0	1	1	2	1	1	0	0
COLLEGE/UNIVERSITY									
(TERTIARY) 1 - 5+ YEARS	53	4	9	10	7	8	7	8	0
MALE	22	3	5	3	2	3	4	2	0
FEMALE	31	1	4	7	5	5	3	6	0
NOT STATED	0	0	0	0	0	0	0	0	0

## POPULATION 15 YEARS AND OVER NOT ATTENDING SCHOOL BY SEX, AGE GROUP AND EDUCATIONAL ATTAINMENT

TABLE 12.0 CROOKED ISLAND

TABLE 12.0								CROOKE	DISLAND
				AG	E-GROUP				
EDUCATIONAL ATTAINMENT AND SEX	TOTAL	15 - 19	20 - 24	25 - 34	35 - 44	45 - 54	55 - 64	65 AND OVER	NOT STATED
TOTAL	228	9	17	31	45	58	17	51	0
MALE FEMALE	118 110	4 5	12 5	16 15	27 18	34 24	10 7	15 36	0 0
NONE AND PRE-SCHOOL/	_	_				_		_	_
KINDERGARTEN	8	0	0	0	0	4	2	2	0
MALE FEMALE	6 2	0	0 0	0 0	0 0	4 0	2 0	0 2	0
PRIMARY 1 - 6 YEARS	32	0	0	0	1	1	2	28	0
MALE	11	0	0	0	1	1	1	8	0
FEMALE	21	0	0	0	0	0	1	20	0
SECONDARY 7 - 13+ YEARS	125	8	10	18	29	42	5	13	0
MALE FEMALE	72 53	4 4	7 3	11 7	18 11	24 18	3 2	5 8	0 0
POST SECONDARY		_		_		_	_	_	
TECHNICAL/VOCATIONAL MALE	17	0	1	3	9	3	1	0	0
FEMALE	11 6	0 0	0 1	2 1	7 2	2 1	0 1	0 0	0 0
COLLEGE/UNIVERSITY									
(TERTIARY) 1 - 5+ YEARS	46	1	6	10	6	8	7	8	0
MALE FEMALE	18 28	0 1	5	3 7	1 5	3 5	4 3	2 6	0
FEIVIALE	20	ı	1	1	Э	5	3	б	U
OTHER	0	0	0	0	0	0	0	0	0
NOT STATED	0	0	0	0	0	0	0	0	0

# POPULATION 15 YEARS AND OVER BY SEX, AGE-GROUP AND HIGHEST QUALIFICATION/EXAMINATION

TABLE 13.0 CROOKED ISLAND

TABLE 13.0								CROOKE	DISLAND
				А	GE-GROUP				
QUALIFICATION AND SEX	TOTAL	15 - 19	20 - 24	25 - 34	35 - 44	45 - 54	<b>55 - 64</b>	65 AND OVER	NOT STATED
TOTAL	260	33	22	31	48	58	17	51	0
MALE FEMALE	133 127	18 15	12 10	16 15	28 20	34 24	10 7	15 36	0
NONE	70	2	1	5	7	14	5	36	0
MALE FEMALE	37 33	2 0	1 0	5 0	5 2	11 3	3 2	10 26	0 0
SCHOOL LEAVING CERTIFICATE/ HIGH SCHOOL DIPLOMA	11	0	1	1	0	3	2	4	0
MALE FEMALE	8	0	1	1 0	0	3	1	2 2	0
BJC'S etc.	56	15	2	4	13	20	1	1	0
MALE FEMALE	34 22	9 6	0 2	2 2	11 2	11 9	1 0	0 1	0 0
GCE O'LEVELS etc.	67	16	13	11	13	11	1	2	0
MALE FEMALE	30 37	7 9	8 5	5 6	4 9	4 7	1 0	1 1	0 0
TECHNICAL/VOCATIONAL CERTIFICATE	11	0	0	1	6	3	1	0	0
MALE FEMALE	8 3	0	0	1 0	5 1	2	0	0	0
ASSOCIATE DEGREE	13	0	3	3	2	1	0	4	0
MALE FEMALE	6 7	0 0	2 1	1 2	1 1	1 0	0 0	1 3	0 0

## POPULATION 15 YEARS AND OVER BY SEX, AGE-GROUP AND HIGHEST QUALIFICATION/EXAMINATION

TAB LE 13.0 CONT'D CROOKED ISLAND

CROOKED ISLA											
QUALIFICATION AND SEX	TOTAL	15 - 19	20 - 24	25 - 34	35 - 44	45 - 54	<del>55 - 64</del>	65 AND OVER	NOT STATED		
BACHELOR DEGREE	19	0	2	6	3	4	3	1	0		
MALE	5	0	0	1	1	1	1	1	0		
FEMALE	14	0	2	5	2	3	2	0	0		
OTHER	13	0	0	0	4	2	4	3	0		
MALE	5	0	0	0	1	1	3	0	0		
FEMALE	8	0	0	0	3	1	1	3	0		
NOT STATED	0	0	0	0	0	0	0	0	0		

#### PLEASE NOTE:-

BJCs etc.

- Includes Pitman 1, RSA Stage 1, CXC Basic Proficiency,

CSE and Cambridge School, etc...

GCE O'LEVELS etc.

- Includes BGCSE, Pitman Stage 2 &3, RSA 2,

Cambridge School and CXC General Proficiency, etc.

GCE A'LEVELS etc.

- Includes RSA 3, Cambridge Higher School Certificate and

International Baccalaureate (IB) Diploma

NOTE: The category "Other" includes the following qualifications: GCE A'levels etc, Pre-Bachelor Certificate/Diploma, Post-Bachelor Certificate / Diploma and Masters Degree.

# TOTAL AND PERCENTAGE DISTRIBUTION OF POPULATION 3 YEARS AND OVER BY SEX, AGE-GROUP AND INTERNET ACCESS STATUS

•	I LANG A	1D OVER BIO	DEX, AGE OR	OOI AND IN	LINIET AGGE	00017100		
<b>TABLE 14.0</b>							CROOKE	D ISLAND
			INTEDA	NET ACCESS S	TATUS			
			INTER	VET ACCESS S	TATUS		NOT	
AGE-GROUP AND SEX	TOTAL	%	YES	%	NO	%	STATED	%
TOTAL	319	100.0	189	59.2	129	40.4	1	0.3
MALE	160	100.0	92	57.5	67	41.9	1	0.6
FEMALE	159	100.0	97	61.0	62	39.0	0	0.0
3 - 4	8	100.0	7	87.5	1	12.5	0	0.0
MALE	5	100.0	4	80.0	1	20.0	0	0.0
FEMALE	3	100.0	3	100.0	0	0.0	0	0.0
5 - 9	18	100.0	12	66.7	6	33.3	0	0.0
MALE	6	100.0	3	50.0	3	50.0	0	0.0
FEMALE	12	100.0	9	75.0	3	25.0	0	0.0
10 - 14	33	100.0	28	84.8	5	15.2	0	0.0
MALE	16	100.0	13	81.3	3	18.8	0	0.0
FEMALE	17	100.0	15	88.2	2	11.8	0	0.0
15 - 19	33	100.0	27	81.8	6	18.2	0	0.0
MALE	18	100.0	16	88.9	2	11.1	0	0.0
FEMALE	15	100.0	11	73.3	4	26.7	0	0.0
20 - 24	22	100.0	14	63.6	7	31.8	1	4.5
MALE	12	100.0	7	58.3	4	33.3	1	8.3
FEMALE	10	100.0	7	70.0	3	30.0	0	0.0
25 - 29	10	100.0	6	60.0	4	40.0	0	0.0
MALE	6	100.0	2	33.3	4	66.7	0	0.0
FEMALE	4	100.0	4	100.0	0	0.0	0	0.0

# TOTAL AND PERCENTAGE DISTRIBUTION OF POPULATION 3 YEARS AND OVER BY SEX, AGE-GROUP AND INTERNET ACCESS STATUS

TABLE 14.0 CONT'D							CROOKE	D ISLAND
			INTERI	NET ACCESS S	TATUS			
AGE-GROUP AND SEX	TOTAL	%	YES	%	NO	%	NOT STATED	%
30 - 34	21	100.0	12	57.1	9	42.9	0	0.0
MALE	10	100.0	4	40.0	6	60.0	0	0.0
FEMALE	11	100.0	8	72.7	3	27.3	0	0.0
35 - 39	22	100.0	14	63.6	8	36.4	0	0.0
MALE	14	100.0	8	57.1	6	42.9	0	0.0
FEMALE	8	100.0	6	75.0	2	25.0	0	0.0
40 - 44	26	100.0	18	69.2	8	30.8	0	0.0
MALE	14	100.0	9	64.3	5	35.7	0	0.0
FEMALE	12	100.0	9	75.0	3	25.0	0	0.0
45 - 64	75	100.0	43	57.3	32	42.7	0	0.0
MALE	44	100.0	25	56.8	19	43.2	0	0.0
FEMALE	31	100.0	18	58.1	13	41.9	0	0.0
65 AND OVER	51	100.0	8	15.7	43	84.3	0	0.0
MALE	15	100.0	1	6.7	14	93.3	0	0.0
FEMALE	36	100.0	7	19.4	29	80.6	0	0.0
NOT STATED	0	0.0	0	0.0	0	0.0	0	0.0

## POPULATION 3 YEARS AND OVER BY SEX AND AGE-GROUP, WITH INTERNET ACCESS AND WHERE INTERNET IS ACCESSED

**TABLE 15.0 CROOKED ISLAND** AGE-GROUP **65 AND** NOT 5-9 10-14 15 - 19 20 - 24 25 - 34 35 - 44 45 - 54 55 - 64 OVER STATED WHERE INTERNET IS ACCESSE TOTAL 3-4 **TOTAL** MALE **FEMALE** HOME MALE **FEMALE** WORK MALE **FEMALE EDUCATIONAL INSTITUTION** MALE **FEMALE** OTHER MALE **FEMALE** DO NOT USE THE INTERNET MALE **FEMALE NOT STATED** 

NOTE: The category "Other" includes the following: Public Library and Family or Friend's House.

### TOTAL POPULATION BY ISLAND, SEX AND TYPE OF HEALTH INSURANCE

TABLE 16.0	OI OLAHOR DI	IOLAND, OLA AI	1011112011	ILALITINGUNAN		L BAHAMAS
			TYPE OF IN	SURANCE		
ISLAND AND SEX	TOTAL	INDIVIDUAL	GROUP	INDIVIDUAL AND GROUP	NONE	NOT STATED
TOTAL	351,461	73,616	79,680	9,733	185,477	2,955
MALE FEMALE	170,257 181,204	34,337 39,279	38,182 41,498	4,562 5,171	91,629 93,848	1,547 1,408
NEW PROVIDENCE	246,329	53,650	59,058	7,518	124,227	1,876
MALE FEMALE	117,909 128,420	24,955 28,695	27,702 31,356	3,444 4,074	60,834 63,393	974 902
GRAND BAHAMA	51,368	9,146	12,012	1,125	28,702	383
MALE FEMALE	24,996 26,372	4,177 4,969	6,063 5,949	588 537	13,978 14,724	190 193
ABACO	17,224	2,909	3,317	266	10,586	146
MALE FEMALE	8,902 8,322	1,456 1,453	1,704 1,613	131 135	5,551 5,035	60 86
ACKLINS	565	106	44	6	400	9
MALE FEMALE	320 245	63 43	30 14	4 2	216 184	7 2
ANDROS	7,490	1,656	768	206	4,605	255
MALE FEMALE	3,769 3,721	800 856	400 368	85 121	2,341 2,264	143 112
BERRY ISLANDS	807	216	105	20	460	6
MALE FEMALE	461 346	123 93	61 44	11 9	262 198	4 2
BIMINI	1,988	208	210	31	1,528	11
MALE FEMALE	1,063 925	104 104	112 98	14 17	828 700	5 6
CAT ISLAND	1,522	404	175	40	895	8
MALE FEMALE	808 714	212 192	95 80	22 18	474 421	5 3
CROOKED ISLAND	330	60	103	18	148	1
MALE FEMALE	168 162	29 31	42 61	11 7	85 63	1 0

#### TOTAL POPULATION BY ISLAND, SEX AND TYPE OF HEALTH INSURANCE

**TABLE 16.0 CONT'D ALL BAHAMAS** TYPE OF INSURANCE NOT **INDIVIDUAL** ISLAND AND SEX TOTAL INDIVIDUAL GROUP AND GROUP NONE STATED **ELEUTHERA** 8,202 1,696 1,325 4,852 MALE 4.058 2.521 **FEMALE** 2,331 4,144 **EXUMA AND CAYS** 6,928 1,629 1,160 3,960 MALE 3.468 1.987 **FEMALE** 3.460 1.973 HARBOUR ISLAND 1.762 1.094 MALE **FEMALE INAGUA** MALE FEMALE **LONG ISLAND** 3.094 2,132 MALE 1,535 1,047 **FEMALE** 1,559 1,085 **MAYAGUANA** MALE **FEMALE RAGGED ISLAND** MALE **FEMALE** SAN SALVADOR AND RUM CAY 1,039 MALE FEMALE **SPANISH WELLS** 1,551 MALE 

**FEMALE** 

### PRIVATE DWELLINGS BY ISLAND AND TYPE OF TENURE

**TABLE 17.0** 

TABLE 17.0		TYPE OF TENURE						
ISLAND	TOTAL	OWN FULLY	OWN (MORTGAGE)	RENT	RENT FREE	LEASE	OTHER	
ALL BAHAMAS	102,758	37,109	23,434	35,844	5,665	444	262	
NEW PROVIDENCE	70,166	21,776	17,518	27,417	2,893	374	188	
GRAND BAHAMA	15,110	5,492	4,246	4,701	605	44	22	
ABACO	5,195	2,486	826	1,348	521	9	5	
ACKLINS	209	144	1	27	36	0	1	
ANDROS	2,372	1,650	59	329	319	3	12	
BERRY ISLANDS	342	117	14	88	120	2	1	
BIMINI	747	355	16	188	184	3	1	
CAT ISLAND	606	461	4	68	67	0	6	
CROOKED ISLAND	124	86	2	15	21	0	0	
ELEUTHERA	2,717	1,648	212	602	251	1	3	
EXUMA AND CAYS	2,027	977	210	464	367	3	6	
HARBOUR ISLAND	595	243	86	220	43	2	1	
INAGUA	314	205	5	70	33	0	1	
LONG ISLAND	1,119	820	95	143	50	1	10	
MAYAGUANA	107	84	1	8	14	0	0	
RAGGED ISLAND	26	19	0	1	6	0	0	
SAN SALVADOR AND RUM CAY	382	201	26	83	69	1	2	
SPANISH WELLS	600	345	113	72	66	1	3	

### PRIVATE DWELLINGS BY HOUSEHOLD SIZE AND NUMBER OF BEDROOMS

<b>TABLE 18.0</b>												CROOKE	DISLAND
						NUMBE	R OF BE	DROOMS					
HOUSEHOLD SIZE	TOTAL	0	1	2	3	4	5	6	7	8	9	10+	NOT STATED
TOT AL	124	4	12	36	38	23	8	1	1	0	1	0	0
** 1 **	41	1	7	19	12	1	1	0	0	0	0	0	0
** 2 **	35	1	4	5	11	10	4	0	0	0	0	0	0
** 3 **	17	2	1	4	7	2	0	1	0	0	0	0	0
** 4 **	9	0	0	3	2	4	0	0	0	0	0	0	0
** 5 **	10	0	0	1	2	6	1	0	0	0	0	0	0
** 6 **	6	0	0	3	2	0	0	0	1	0	0	0	0
** 7 **	4	0	0	0	2	0	1	0	0	0	1	0	0
** 8 **	0	0	0	0	0	0	0	0	0	0	0	0	0
** 9 **	2	0	0	1	0	0	1	0	0	0	0	0	0
** 10 **	0	0	0	0	0	0	0	0	0	0	0	0	0
** 11 **	0	0	0	0	0	0	0	0	0	0	0	0	0
12 OR MORE	0	0	0	0	0	0	0	0	0	0	0	0	0
NOT STATED	0	0	0	0	0	0	0	0	0	0	0	0	0

### PRIVATE DWELLINGS BY SEX AND AGE-GROUP OF HEAD AND HOUSEHOLD SIZE

TAB LE 19.0 CROOKED ISLAND

TABLE 19.0	CROOK									
				AGE-0	GROUP					
HOUSEHOLD SIZE AND SEX OF HEAD	TOTAL	15 - 24	25 - 34	35 - 44	45 - 54	55 - 64	65 AND OVER	NOT STATED		
TOTAL	124	0	11	32	33	13	35	0		
MALE FEMALE	79 45	0	5 6	24 8	27 6	10 3	13 22	0 0		
** 1 **	41	0	6	14	10	1	10	0		
MALE FEMALE	27 14	0	3	12 2	8 2	1 0	3 7	0 0		
** 2 **	35	0	1	6	4	9	15	0		
MALE FEMALE	21 14	0	1 0	4 2	3 1	7 2	6 9	0 0		
** 3 **	17	0	3	2	9	1	2	0		
MALE FEMALE	10 7	0	1 2	0 2	8 1	1 0	0 2	0 0		
** 4 **	9	0	0	3	0	1	5	0		
MALE FEMALE	4 5	0	0 0	2 1	0 0	1 0	1 4	0 0		
** 5 **	10	0	1	4	2	0	3	0		
MALE FEMALE	8 2	0 0	0 1	3 1	2 0	0 0	3 0	0 0		
** 6 **	6	0	0	3	2	1	0	0		
MALE FEMALE	5 1	0 0	0 0	3 0	2 0	0 1	0 0	0 0		

### PRIVATE DWELLINGS BY SEX AND AGE-GROUP OF HEAD AND HOUSEHOLD SIZE

TABLE 19.0 CONT'D							CRO	OKED ISLAND
				AGE-	GROUP			
HOUSEHOLD SIZE AND SEX OF HEAD	TOTAL	15 - 24	25 - 34	35 - 44	45 - 54	55 - 64	65 AND OVER	NOT STATED
** 7 **	4	0	0	0	4	0	0	0
MALE	3	0	0	0	3	0	0	0
FEMALE	1	0	0	0	1	0	0	0
** 8 **	0	0	0	0	0	0	0	0
** 9 **	2	0	0	0	2	0	0	0
MALE	1	0	0	0	1	0	0	0
FEMALE	1	0	0	0	1	0	0	0
** 10 **	0	0	0	0	0	0	0	0
** 11 **	0	0	0	0	0	0	0	0
12 OR MORE	0	0	0	0	0	0	0	0
NOT STATED	0	0	0	0	0	0	0	<b>0</b> <sub>1</sub>

# PRIVATE DWELLINGS BY SEX OF HEAD, HOUSEHOLD SIZE AND TOTAL ANNUAL HOUSEHOLD INCOME

TABLE 20.0 CROOKED ISLAND

TABLE 20.0			CROOKI								
SEX OF HEAD AND				то	TAL ANNUA	L HOUSEH	OLD INCOM	ИЕ			
HOUSEHOLD SIZE	TOTAL	0- 5000	5001- 10000	10001- 15000	15001 - 20000	200 01- 4000 0	40001 - 60000	60001- 80000	80001- 100000	100001 AND OVER	NOT STATED
TOTAL	124	12	13	10	5	42	26	6	0	5	5
MALE FEMALE	79 45	3 9	8 5	6 4	4 1	23 19	20 6	6 0	0	4 1	5 0
** 1 **	41	10	6	4	2	11	5	1	0	0	2
MALE FEMALE	27 14	3 7	6 0	4 0	2 0	4 7	5 0	1 0	0	0 0	2 0
** 2 **	35	1	5	2	1	12	5	4	0	2	3
MALE FEMALE	21 14	0 1	2	1 1	0 1	7 5	3 2	4 0	0	1 1	3 0
** 3 **	17	0	0	1	0	10	6	0	0	0	0
MALE FEMALE	10 7	0	0 0	0 1	0	5 5	5 1	0 0	0	0 0	0
** 4 **	9	1	1	1	1	4	1	0	0	0	0
MALE FEMALE	4 5	0 1	0	0 1	1 0	2 2	1 0	0 0	0	0 0	0 0
** 5 **	10	0	1	0	1	1	5	0	0	2	0
MALE FEMALE	8 2	0	0	0 0	1 0	1 0	4 1	0	0	2 0	0 0
** 6 **	6	0	0	1	0	2	1	1	0	1	0
MALE FEMALE	5 1	0 0	0 0	1 0	0 0	2 0	0 1	1 0	0 0	1 0	0 0

## PRIVATE DWELLINGS BY SEX OF HEAD, HOUSEHOLD SIZE AND TOTAL ANNUAL HOUSEHOLD INCOME

TABLE 20.0 CONT'D CROOKED ISLAND

171B LL 2010 0011										0.100.	120 102/110
SEX OF HEAD AND				тот	AL ANNU	L HOUSEH	OLD INCOM	/E			
HOUSEHOLD SIZE	TOTAL	0- 5000	5001 - 1 0000	10001- 15000	15001 - 20000	200 01- 4000 0	40001 - 60000	60001 - 80000	80001- 100000	100001 AND OVER	NOT STATED
** 7 **	4	0	0	0	0	1	3	0	0	0	0
MALE	3	0	0	0	0	1	2	0	0	0	0
FEMALE	1	0	0	0	0	0	1	0	0	0	0
** 8 **	0	0	0	0	0	0	0	0	0	0	0
** 9 **	2	0	0	1	0	1	0	0	0	0	0
MALE	1	0	0	0	0	1	0	0	0	0	0
FEMALE	1	0	0	1	0	0	0	0	0	0	0
** 10 **	0	0	0	0	0	0	0	0	0	0	0
** 11 **	0	0	0	0	0	0	0	0	0	0	0
12 OR MORE	0	0	0	0	0	0	0	0	0	0	0
NOT STATED	0	0	0	0	0	0	0	0	0	0	0


## PRIVATE DWELLINGS BY TYPE AND USE OF TOILET FACILITIES AND MAIN SOURCE OF WATER SUPPLY

TABLE 21.0 CROOKED ISLAND

TABLE 21.0								CROOKE	DISLAND
			M	AIN WATER SO	URCE OF WA	TER SUPPLY			
TYPE AND USE OF TOILET FACILITIES	TOTAL	PUBLIC PIPED INTO DWELLING	PUBLIC PIPED INTO YARD	PRIVATE PIPED INTO DWELLING	PRIVATE NOT PIPED	PUBLIC STAND PIPE	PUBLIC WELL OR TANK	R AIN WATER SYSTEM	OTHER
TOTAL	124	18	5	93	4	0	1	3	0
SHARED NOT SHARED NOT STATED NOT APPLICABLE	0 121 1 2	18 0	0 5 0 0	0 91 1 0	0 3 1 0	0 0 0 0	0 1 0 0	0 3 0 0	0 0 0 0
SEWERAGE	0	0	0	0	0	0	0	0	0
SEPTIC	117	18	2	91	3	0	0	3	0
SHARED NOT SHARED NOT STATED	0 116 1		0 2 0	0 90 1	0 3 0	0 0 0	0 0 0	0 3 0	0 0 0
PIT LATRINE	5	0	3	1	0	0	1	0	0
SHARED NOT SHARED NOT STATED	0 5 0	Ö	0 3 0	0 1 0	0 0 0	0 0 0	0 1 0	0 0 0	0 0 0
OTHER	0	0	0	0	0	0	0	0	0
NONE	2	0	0	1	1	0	0	0	0

## **APPENDIX I**

### **CENSUS DOCUMENTS**



### 1. RECORD OF VISITS



## THE COMMONWEALTH OF THE BAHAMAS CENSUS OF POPULATION AND HOUSING

### RECORD OF VISITS



### 2010 CENSUS

	(SURNAME)	CENSUS OFFICE  DEPARTMENT OF STATISTICS  NASSAU OFFICE FREEPORT OF		(GI	VEN N	AME)			
ENUM	IERATOR	(SETTLEMENT/SUPERVISORY DISTRICT)	)						
LOCA	LITY								_
ENUM	IERATION DISTRICT NUMBER		••••••	•••••		•••••	•••••	••••••	
SUPER	RVISORY DISTRICT NUMBER		•••••	•••••	•••••	•••••	•••••	•••••	
ISLAN	(D	(Do Not Write On The Dotted I		••••••	•••••	•••••	••••••	••••••	
	USE ONLY 2HB PENCIL	and avoid contact with the edges of the box.  The following will serve as an example:	1 2	3 4	5 6	7 8	9	0	

IS.	SD.	ED.	50

	HOUSEHOL	D NUMBER	EXACT LOCATION OF DWELLING	HEAD OF HOUSEHOLD		NUMBER OR PERSONS IN DWELLING					
BUILDING NUMBER	DWELLING UNIT NUMBER	OCCUPIED HOUSEHOLD NUMBER	GIVE HOUSE NUMBER, STREET NAME AND SUB-DIVISION, GIVE A DESCRIPTION OF THE HOUSE AND LOCATION	PRINT SURNAME OF HEAD OF HOUSEHOLD OR NAME AND TYPE OF BUSINESS OR INSTITUTION	HOW MANY PERSONS WHO USUALLY LIVE HERE WERE HERE ON CENSUS DATE?		USUALLY LIVE HERE WERE		USU. ABSE	MANY PERSONS W ALLY LIVE HERE WE NT ELSEWHERE IN MAS ON CENSUS D	RE THE
COL. 1	COL. 2	COL. 3	COL. 4	COL. 5	MALE	COL. 6 FEMALE	TOTAL	MALE	COL. 7	TOTAL	
	-				WALL	FEWALE	TOTAL	IVIALL	I LIVALL	I	



Page 2 of 28

NUMBER OR PERSONS IN DWELLING					REMARK	DATE	CALL	DATE	
HOW MANY PERSONS WHO USUALLY LIVE HERE WERE ABSENT ABROAD ON CENSUS DATE?	HOW MANY PERSONS WHO A USUAL PLACE OF RESID ELSEWHERE IN THE BAHA STAYED HERE ON CENSUS	DENCE AMAS	VISITO	MANY FOREIGN ORS WERE HERE CENSUS DATE?			OF FIRST VISIT	BACK REQUIRED	ENUMERATION COMPLETED
COL. 8	COL. 9			COL. 10		COL. 11	COL. 12	COL. 13	COL. 14
MALE FEMALE TOTAL	MALE FEMALE	TOTAL	MALE	FEMALE	TOTAL				
								YES NO	
								YES NO	
								YES NO	
								YES NO	
								YES NO	
								YES	
								YES NO	
								YES NO	
								NO SEA	






Page 3 of 28

IS. SD.

ED.

## **APPENDIX I**

### **CENSUS DOCUMENTS**



### 2. CENSUS QUESTIONNAIRE





### **COMMONWEALTH OF THE BAHAMAS CENSUS OF POPULATION AND HOUSING 2010**



### **CENSUS QUESTIONNAIRE MAY 3, 2010**

#### **CENSUS OFFICE DEPARTMENT OF STATISTICS**

NASSAU OFFICE P. O. BOX N-3904 PHONE 302-2400 FREEPORT OFFICE P.O. BOX F-42561 PHONE 352-7196



## COMMONWEALTH OF THE BAHAMAS CENSUS OF POPULATION AND HOUSING MAY 3, 2010

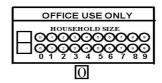
CONFIDENTIAL	WAY 3, 2010	DEPARTMENT OF STATISTICS					
THE STATISTICS ACT 1973  This Census is being taken in exercise of the powers conferred by Section 9, subsection (1) of the Statistics Act 1973.  "Any person required to furnish information, estimates, or returns, or to supply particulars under this Act who fails so to do shall be guilty of an offence."							
	INSTRUCTION	NS					
o Use number 2HB penci	only. (Do not use ink or ballpoint pen.)	o Erase cleanly any mark you wish to change					
o Make dark marks that f	ill the <u>oval</u> completely.	o Make no stray marks .					
	Incorrect Marks	Correct Mark					
IDENTIFYING NUMBER		IS SD ED HH					
NAME OF HEAD OF HOUSE	EHOLDSurname	First Name					
ADDRESS OF DWELLING	House No. Street Name	Settlement/Supervisory District/Subdivision					
	Island						
	RESULT CODES						
O 1. COMPLETED O 2. P/	ARTIALLY COMPLETED 3. NOT AT HOME	O 4. REFUSED O 5. OTHER(Specify)					
ENUMERATOR	NAME	DATE					
FIELD SUPERVISOR	NAME	DATE					
AREA MANAGER	NAME	DATE					
EDITOR	NAME	DATE					
CODER	NAME	DATE					



IDENTIFYING NUMBER	
ISLAND	
SUPERVISORY DISTRICT NUMBER	
ENUMERATION DISTRICT NUMBER	
OCCUPIED HOUSEHOLD NUMBER	
NUMBER OF PERSONS IN HOUSEHOLD	
PART A: HOUSING TO BE COMPLETED BY THE HEAD OF THE HOUSEHOLD/RE	FERENCE PERSON
HL1. Give the name/type of this living quarters.	
(e.g. Private dwelling, Private dwelling in Crystal Palace Hotel, Private dwelling on Fox Hill Prison Compound, Private dwelling in Police Barracks, St Francis Convent, etc.)	
HL2. Including yourself, how many persons who usually live here were here on Census Day? (please include babies and other small children)	
<ul><li>HL3. How many persons who usually live here were absent eslewhere in The Bahamas on Census Day?</li><li>( persons temporarily in hospital or on another island in The Bahamas)</li></ul>	
HL4. How many persons who usually live here were absent abroad on Census Day?  ( persons on vacation, schooling, business, medical visit or other purposes)	
HL5. How many persons who have a usual place of residence elsewhere in The Bahamas were here on Census Day?	
HL6. How many foreign visitors were here on Census Day?	
FOR OFFICIAL USE ONLY	
HL7. Number of Family Units	







Please tell me the names of the persons that usually live in this household, and how they are related to the head of household, their marital status, age and sex.

HL8	HOUSEHO (Record the names of the persons	OLD LISTING (PLEASE PRI who usually live in this housel	NT) old - HL2, HL3	3 and HL4)	
INDIVIDUAL NUMBER	NAME (SURNAME FIRST)	RELATIONSHIP TO HOUSEHOLD HEAD/ REFERENCE PERSON OF THE HOUSEHOLD	MARITAL STATUS	AGE	sex 1 M 2 F
001		Household Head/ Reference Person			
002					
003					
004					
005					
006					
007					
008					
009					
010					
011					
012					
013					
014					
015					
016					
017					
018					
019					
020					

Page 4 of 38



	OFFICE CODERS ONLY	
FLIA. HOUSEHOLD NUMBER         □○○○○○○○○○○○○○○○○○○○○○○○○○○○○○○○○○○○○	FLID. FAMILY REFERENCE PERSON'S INDIVIDUAL NUMBER         □ ○ ○ ○ ○ ○ ○ ○ ○ ○ ○ ○ ○ ○ ○ ○ ○ ○ ○ ○	FLIG. FAMILY REFERENCE PERSON'S UNION STATUS  1 2 3 4 5 6 7 8 9  FLIH. FAMILY TYPE  00000000000000000000000000000000000

	1	FAMILY LISTING						
FL1 FOR I	FL1 FOR HOUSEHOLDS WITH ONE OR MORE FAMILIES ONLY							
						FAMILY SIZE		
	to place each household member in his c household head or reference person, if							
Please give me	the names of's family member	rs and tell me how they are	related to					
	FAMILY #	#1 (PLEASE PF	RINT)					
INDIVIDUAL NUMBER (Transfer from Household Listing)	NAME (SURNAME FIRST)	RELATIONSHIP TO FAMILY REFERENCE PERSON	OFFICE USE  CODE		NION ATUS	AGE	SEX 1 M 2 F	
		Family Reference Person						



		ı
		ı

Ш				
	OFFICE CODERS ONLY			
FL2A. HOUSEHOLD NUMBER         □○○○○○○○○○○○○○○○○○○○○○○○○○○○○○○○○○○○○	FL2D. FAMILY REFERENCE PERSON'S INDIVIDUAL NUMBER         □○○○○○○○○○○○         □○○○○○○○○○○○○         □○○○○○○○○○○○○○○         □○○○○○○○○○○○○○○○○○○○○○○○○○○○○○○○○○○○○	FL2G. FAMILY REFERENCE PERSON'S UNION STATUS         □ ○ ○ ○ ○ ○ ○ ○ ○ ○ ○ ○ ○ ○ ○ ○ ○ ○ ○ ○		

FAMILY LISTING							
FL2					OF	FICE USE ONL	Y
family. (Note t	Now let's move on to the next family. Let us first identify the reference person or head of this family. (Note there will be a different reference person for each family)  Please give me the names of's family member (s) and tell me how they are related to						
	FAMILY #	<sup>‡</sup> 2 (PLEASE PF	RINT)	9			20
INDIVIDUAL NUMBER (Transfer from Household Listing)	NAME (SURNAME FIRST)	RELATIONSHIP TO FAMILY REFERENCE PERSON	OFFICE USE  CODE	0.00000000	NON ATUS	AGE	SEX 1 M 2 F
		Family Reference Person					

Page 6 of 38



$oxed{\mathbb{I}}$				
	OFFICE CODERS ONLY			
FL3A. HOUSEHOLD NUMBER         □○○○○○○○○○○○         □○○○○○○○○○○○○         □○○○○○○○○○○○○○○○○○○○○○○○○○○○○○○○○○○○○	FL3D. FAMILY REFERENCE PERSON'S INDIVIDUAL NUMBER  □○○○○○○○○○○○○○ □○○○○○○○○○○○ □○○○○○○○○	FL3G. FAMILY REFERENCE PERSON'S UNION STATUS  1 2 3 4 5 6 7 8 9  FL3H. FAMILY TYPE  0 0 0 0 0 0 0 0 0 0 0 0 0 0 0 0 0 0 0		

	I	FAMILY LISTING		gu:			
FL3	FI.3 OFFICE USE ONLY						
family. (Note th	on to the next family. Let us first identinere will be a different reference person he names of's family member of	on for each family)			FAMILY SIZE		
	FAMILY #	#3 (PLEASE PI	RINT)				
INDIVIDUAL NUMBER (Transfer from Household Listing)	NAME (SURNAME FIRST)	RELATIONSHIP TO FAMILY REFERENCE PERSON	OFFICE USE	UNION STATUS	AGE	SEX 1 M 2 F	
		Family Reference Person					

Page 7 of 38



	OFFICE CODERS ONLY	
FL4A. HOUSEHOLD NUMBER         □ ⊙ ⊙ ⊙ ⊙ ⊙ ⊙ ⊙ ⊙ ⊙         □ ⊙ ⊙ ⊙ ⊙ ⊙ ⊙ ⊙ ⊙ ⊙ ⊙         □ ⊙ ⊙ ⊙ ⊙ ⊙ ⊙ ⊙ ⊙ ⊙ ⊙ ⊙ ⊙ ⊙ ⊙ ⊙ ⊙ ⊙ ⊙ ⊙	FL4D. FAMILY REFERENCE PERSON'S INDIVIDUAL NUMBER         □ ○ ○ ○ ○ ○ ○ ○ ○ ○ ○ ○ ○ ○ ○ ○ ○ ○ ○ ○	FL4G. FAMILY REFERENCE PERSON'S UNION STATUS  1 2 3 4 5 6 7 8 9  FL4H. FAMILY TYPE  00000000000000000000000000000000000
	FAMILY LISTING	1

FAMILY LISTING						
FL4				٥	FFICE USE ONL	.Υ
family. (Note the	Now let's move on to the next family. Let us first identify the reference person or head of this family. (Note there will be a different reference person for each family)  Please give me the names of					
	FAMILY #	#4 (PLEASE PI	RINT)			-
INDIVIDUAL NUMBER (Transfer from Household Listing)	NAME (SURNAME FIRST)	RELATIONSHIP TO FAMILY REFERENCE PERSON	OFFICE USE  CODE	UNION STATUS	AGE	SEX 1 M 2 F
		Family Reference Person				

Page 8 of 38



			12		
OHM Now let's move of	on to the other household members.			OFFICE USE	ONLY
Check the House examined. Prob	ehold Listing to ensure every name e about each name to ensure that ily in this household.				
	OTHER HOUSEHO	LD MEMBERS (PL	EASE PRINT		
INDIVIDUAL NUMBER (Transfer from Household Listing)	NAME (SURNAME FIRST)	RELATIONSHIP TO HOUSEHOLD HEAD/ REFERENCE PERSON		AGE	SEX 1 M 2 F
				0000000 0000000 000000	
				2000000 2000000 2000000	
				2000000 2000000 3000000	
				0000000 0000000 0000000	
				0000000 0000000 0000000	
				0000000 0000000 0000000000000000000000	
				0000000 0000000 0000000	
				) 0 0 0 0 0 0 0 0 0 0 0 0 0 0 0 0 0 0 0	
				) ) ) ) () () () () () () () () () () ()	
	_		I □⊙⊙⊙⊙	000000 000000 000000 000000	
				0000000	





#### 2 HOUSING SECTION (PRIVATE HOUSEHOLDS) (To Be Completed By The Head Of The Household) **OFFICE CODERS ONLY** H5. In which period was this dwelling built? 1 2010 2 2009 3 2008 4 2005-2007 5 2000-2004 6 1990-1999 7 1980-1989 9 Don't Know 10 Not Stated H1. HOUSEHOLD TYPE 0000000000 0000000000 0000000000 0000000000 **0000000000** ဝ်ဝဝဝဝဝဝဝဝ<u>ဝ</u>ဝ H6. How many rooms make up this dwelling? (exclude bathrooms, kitchens, hallways and garages from your count) SECTION 1 1 2 3 4 5 6 7 8 9 10+ O O O O O O O O O 10+ N/S DWELLING CHARACTERISTICS 0 H7. How many bedrooms are there? H2. What type of dwelling is this? (bedrooms are used mainly for sleeping, and excludes makeshift and temporary sleeping O 1 Single Detached quarters; count all bedrooms including spares O 2 Single Attached (Dwelling Units Only) not occupied) O 3 Part of a Private Dwelling O 4 Apartment/Flat O 5 Townhouse 00000 00000 0 O 6 Dwelling Attached to a Business O 7 Other (Specify) H8. How many of the following sources of water Numar is the construction mater 1 Wood 2 Concrete 3 Wood and Concrete 4 Stone 5 Brick 6 Slab Concrete 7 Stucco 8 Composite (Stucco and Styrofoam) 9 Other H3. What is the construction material of the outer walls? do you utilize? (Shade all that apply) O 1 Public Piped into Dwelling O 2 Public Piped into Yard O 3 Private Piped into Dwelling O 4 Private not Piped O 5 Public Stand Pipe O 6 Public Well or Tank O 7 Rain Water System O 8 Bottled Water (Specify) 09 Other (Specify H4. What is the main material used for roofing? H9. What is the main source of your water supply? O 1 Sheet/Tile Metal (zinc, aluminum, galvanize) (Shade one only) O 2 Shingle (asphalt) O 1 Public Piped into Dwelling O 3 Shingle (wood) O 2 Public Piped into Yard O 3 Private Piped into Dwelling O 4 Concrete - Decking O 5 Clay Roof Tiles/Spanish Tiles O 4 Private not Piped O 5 Public Stand Pipe O 6 Other (Specify) O 6 Public Well or Tank Rain Water System (Specify)

Page 10 of 38





H10. What type of toilet facilities do you have?  O 1 Flush Toilet linked to a Public Sewerage System	SECTION 2 TENURE
O 2 Flush Toilet with Cesspit or Septic Tank O 3 Pit Latrine	
O 4 Other (Specify) O 5 None (Skip to H12)	H16. What type of tenure do you hold?  O 1 Own Fully (Skip to H17)
H11. Are these toilet facilities shared by another household?  O 1 Shared O 2 Not Shared	<ul> <li>O 2 Own (Mortgage) (Skip to H16b)</li> <li>O 3 Rent</li> <li>O 4 Rent Free (Skip to H17)</li> <li>O 5 Lease</li> </ul>
H12. What do you use to provide light?  O 1 Electricity O 2 Generator (Gas) O 3 Oil O 4 Gas	O 6 Other(Specify)
O 5 Solar Power O 6 Other(Specify)	H16 (a). RENTERS/ LEASEES What is your monthly rent? (round amount to the nearest dollar)
H13. What type of fuel do you use for cooking? (Shade one only)  1 Gas/Propane 2 Electricity 3 Oil 4 Coal 5 Wood 6 Other	H16 (b).  OWNERS  What is your monthly mortgage payment? (round amount to the nearest dollar)
	FION 3 LD INCOME
H17. What was the total household income for the past twelve months? (round amount to the nearest dollar)	□ ○ ○ ○ ○ ○ ○ ○ ○ ○ ○ ○ ○ ○ ○ ○ ○ ○ ○ ○

Page 11 of 38



							<u>.                                    </u>
	PART B:						
N h	M1. Did anyone in this household move abroad to live between 2000 and 2010 and are still living abroad?  O 1 Yes [If Yes, Continue]  O 2 No [If No, Go To Part C]						
(M3) INDIVIDUALS MOVED	(M4) Year Moved 01 2010 02 2009 03 2008 04 2007 05 2006 06 2005 07 2004 08 2003 09 2002 10 2001 11 2000	(M5)	(M6) Age When Moved	(M7) Marital Status When Moved  1 Never Married 2 Married 3 Widowed 4 Divorced 5 Legally Separated 9 Not Stated	(M8) Educational Attainment  1 None 2 Pre-School/Kindergarten 3 Primary 4 Secondary 5 Post Secondary/Technical/ Vocational (non-tertiary) 6 College/University 7 Other(Specify) 9 Not Stated	(M9) Occupation When Moved  Please write the occupation of the person that moved on the line below.	(M10) Country of Migration  Please write the name of the country migrated to on the line below.
01							
02							
03							
04							
05							
06							
07							

Page 12 of 38



O 5 Legally Separated O 9 Not Stated



ONS) the household)
s your union status? a union y married non-law-union g partner ed but not in a union y Separated and not in a union ved and not in a union ted and not in a union tated
your religion/ denomination?
and Other  Indian  (Specify)
SECTION 2 MIGRATION (ALL PERSONS)
were you born? hamas
ch country did you last reside?

PART C: POPULATION (ALL PERSO (To be completed for each member of t **OFFICE CODERS ONLY** P8. What i O 1 Not in O 1 Not in
O 2 Legally
O 3 Comm
O 4 Visiting
O 5 Marrie
O 6 Legally
O 7 Widow
O 8 Divorce 00000000 O 9 Not Si P9. What is SECTION 1 **DEMOGRAPHIC &** SOCIAL CHARACTERISTICS P10. To wh P10. 16 wh

O 1 Black

O 2 Black

O 3 Black

O 4 White

O 5 White

O 6 Asian

O 7 East In

O 8 Other

O 9 Not St Name of Resident First Name Surname P3. Individual Number P4. What is your relationship to the head of P11. Where the household? **O** 1 Ba O 1 Head of Household P12. Which Relative Non-Relative O 2 Spouse/ Partner
O 3 Son Nai O 12 Roommate O 13 Boarder O 4 Daughter
O 5 Son-in-law
O 6 Daughter-in-law O 14 Domestic employee P13. Have y O 15 Other non-relative month 7 Grandchild 8 Parent O 16 Not Stated O 1 Yes P14. In which O 9 Parent-in-law O 10 Brother/ Sister O 11 Other relative Name of country P5. Sex of Resident O 1 Male O 2 Female P15. In what year did you last come to P6. What is your date of birth/ How old were you on The Bahamas to live? your last birthday? DD MMYear P16. Did you live in another Bahamian island before this one for at least six months? O 1 Yes O 2 No (Skip to P19) P17. In which island was this? P7. What is your marital status? Name of island O 1 Never married O 2 Married O 3 Widowed P18. In which year did you move to this O 4 Divorced

Page 13 of 38

island on which you now live?

Year



P19. Of what country are you a citizen?	SECTION 4 HEALTH INSURANCE (ALL PERSONS)		
Name of country  (If not Bahamas Skip to P21)  O O O O O  O O O O  O O O O  O O O  O O O  O O O  O O O  O	P27. What type of health insurance coverage do you have? (Not NIB)  O 1 Individual O 2 Group O 3 Individual and Group O 4 None		
1 Born to Bahamian parent (s)     2 Born in The Bahamas to Non-Bahamians	SECTION 5 TECHNOLOGY & COMMUNICATION (ALL PERSONS)		
3 Adopted by Bahamians	P28. Do you have access to the Internet?		
<ul><li>4 Married to a Bahamian Husband</li><li>5 Other Naturalization</li></ul>	O 1 Yes O 2 No (Skip to P30)  Please Note: Children 0-2 years are to be recorded as having no Internet access at P28.		
SECTION 3 DISABILITY (ALL PERSONS)	P29. Where did you use the Internet in the last three months? (give main form of access)		
P21. Do you have a long term disability?  O 1 Yes O 2 No (Skip to P27) O 3 Not Stated (Skip to P27)  P22. What type of disability do you have? (Shade one only; the main disability) O 1 Sight Only (totally blind, legally blind) O 2 Hearing Only (partially or totally deaf, use of hearing aids)	O 1 Home O 2 Work O 3 Educational Institution O 4 Public Library O 5 Internet Cafe O 6 Cellular Phone/ PDA O 7 Family or friend's House O 8 Other		
Speech/ Communication Only     Learning/ Intellectual (e.g. slowness or difficulty learning)     Autism	SECTION 6 EDUCATION AND CHILDCARE (ALL PERSONS)		
Mobility/ Moving (due to absent or impaired limb)     Mobility/ Moving (due to localized, paraplegic, quad. paralysis)     Seripping (unable to use fingers to grip or handle objects)     Mental Disorders     Mobilityle Disabilities (any combination of the above disabilities)     11 Other	P30. Are you attending a school or any educational institution now? (Home Schooling included)  O 1 Yes, Full time (Skip to P32)  O 2 Yes, Part time O 3 No (0 - 5 Years, Continue)		
P23. Does this disability limit your ability to carry out any activities?	O 4 No (6 Years and over, Skip to P32)  Children 0-2 years, shade option 3 at P30 and continue.		
O 1 Yes O 2 No (Skip to P25)	CHILDCARE (Children 0 - 5 Years and not attending school)		
P24. Which of your activities are affected by your disability? (Shade all that apply)  1 Selfcare (dressing, bathing, etc.) 2 Moving/ Mobility (within the home) 3 Moving/ Mobility (outside the home) 4 School/ Education 5 Employment 6 Social Events 7 Family/ Home life 8 Other(Specify) 9 Not Stated	P31A. How is (N) cared for during regular school hours?  O 1 By you, your partner/spouse or relative in your home  O 2 By a childcare provider in your home  O 3 In another home with 4 or less children  O 4 In another home with 5 or more children  O 5 Nursery/Daycare  O 6 Other(Specify)  P31B. Do you pay for this childcare service?		
P25. What was the cause of your disability?  O 1 From birth O 2 Disease/illness contracted	(END INTERVIEW FOR PERSONS 0 - 5 YEARS NOT ATTENDING SCHOOL)		
<ul><li>3 Accident (road traffic)</li><li>4 Accident (other)</li></ul>	EDUCATIONAL ATTAINMENT		
O 5 Exposure to toxic substances (gases, chemicals, etc.) O 6 Other(Specify) O 7 Not known	P32. What is the highest level of education that you have obtained up to the present time?  O 1 None		
P26. How old were you when you became disabled?  (Age)  (OOOOOOOOOOOOOOOOOOOOOOOOOOOOOOOOOOO	2 Pre-School/Kindergarten         3 Primary       1 0 2 0 3 0 4 0 5 6         4 Secondary School 0 7 0 8 0 9 0 10 0 11 0 12 0 13+         5 Post Secondary/Technical/Vocational (non-tertiary)         6 College/University       1 0 2 0 3 0 4 5+         7 Other       (Specify)		

Page 14 of 38





Commercial and the second and the se	SECTION 7
EDUCATIONAL QUALIFICATION	TRAINING (PERSONS 15 YEARS AND OVER)
P33A. What is the highest qualification that you have obtained up to the present time? (Exclude Honorary Degrees)  O 1 None  Skip to P34  END INTERVIEW FOR PERSONS 0 - 14 YEARS ANSWERING OPTIONS 1 OR 2  O 3  O BJC O Pitman 1 O RSA Stage 1 Skip to P33B O CXC Basic Proficiency O CSE	P34. Are you being trained or have been trained for a profession, craft or trade? (main training)  1 Yes 2 No 3 Don't Know  P35. What is/was this profession, craft or trade? (Be specific, do not list vague answers.)  200000000000000000000000000000000000
Cambridge Jr. School, etc.	O 2 Currently on-going
O G.C.E. 'O' Levels O BGCSE O Pitman Stage 2 & 3 O RSA 2 O Cambridge School O CXC General Proficiency, etc.	P37. What is/was the main method used to obtain this training? (Shade one option only)  O 1 Apprenticeship O 2 On the job training O 1 Experience O 2 Formal O 3 High School Training Programme O 4 Vocational/Trade School/Technical Institution O 5 College/University O 6 Individual Study O 7 Self-taught (Skip to P39) O 8 Distance Learning (on-line, virtual learning/conference streaming)
O 5	O 9 Mail Correspondence
G.C.E. 'A' Levels  ORSA 3  Cambridge Higher School Certificate, etc. International Baccalaureate (IB) Diploma  Of Technical//ocational Certificate(Skip to P34)  7 Associate Degree  8 Pre-Bachelor Certificate/Diploma  9 Bachelor Degree  10 Post Bachelor Certificate/Qualification (university based)  11 Professional Certificate/Qualification (non-university based)  12 Professional Certificate/Qualification (non-university based)  13 Masters Degree  14 Doctorate Degree	O 10 Commercial/Secretarial/Business/Computer School O 11 Other
O 15 Other (Specify)	SECTION 8
P33B.  Number of subjects passed  O 1 2 3 4 5 6 7 8 9  (Persons answering P33B, Skip to P34)  P33C.  Qualification  Qualification  O 2 3 4 5 6 7 8 9	TRANSPORTATION (PERSONS 15 YEARS AND OVER)  P39. What is your main form of transportation? (If family members take turns driving the family vehicle, one must report driver and the others passengers)  O 1 Walk O 2 Bicycle/Motor Cycle O 3 Jitney/Bus O 4 Golf Cart O 5 Private Vehicle as a Passenger O 6 Private Vehicle Driver O 7 Boalt/Ferry O 8 Other(Specify)
(e.g. B.A., B.Sc., etc)  P33D. In what major/field did you earn this certificate/ diploma/degree?	SECTION 9 ECONOMIC ACTIVITY (PERSONS 15 YEARS AND OVER)
Major/Field 000000000000000000000000000000000000	P40. Did you do any work at all for any length of time during the week of <u>April 25-May 1, 2010</u> ?  O 1 Yes Skip to P42 O 2 No

Page 15 of 38



P41. What was your main activity during that week?

 ${\bf P42.}$  How many paid jobs did you have during the week

O 1 One O 2 Two O 3 Three or more O 4 None

P43. How many hours did you work on your main job during that week? (For Persons answering "1" at P41, shade "None" at P43 and Skip to P45)

O 5 33-44

P44. Have you ever worked for at least two consecutive

P45. How many weeks did you work in the past twelve

O 6 45 & Over

Skip to P44

Skip to P50

- (Specify) Skip to P45

O 1 Had a job but did not work (Continue)
O 2 Looked for work during the reference weel
O 3 Looked for work during the past 4 weeks
O 4 Did not look but wanted to work, was able

O 5 Voluntary work without pay
O 6 Home duties
O 7 Student
O 8 Disabled

of April 25 - May 1, 2010?

O 2 1-8 O 3 9-15

weeks? O1 Yes

months?

O 1 None O 4 16-32

O 2 No (Skip to P50)

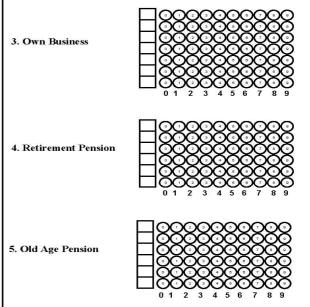
(Persons answering P43, Skip to P45)

O 9 RetiredO 10 Other\_

and was available during the past 4 weeks

	O 1 O 2 O 3 O 4 O 5	Quasi-Government (BTC, BEC, Water and Sewerage Corp etc.) Quasi-Governmen				
	SECTION 10 INCOME (PERSONS 15 YEARS AND OVER)					
	P50. During the past twelve (12) months, did you receive income fr any of these sources? If so, state the amount in the space provided (B\$ to the nearest whole number eg. 12565.80 = 12566)					
		Vages, Salary, ommission, Tips, etc.	(Primary Job)			
)		Wages, Salary, Commission, Tips, etc.	(Secondary Job)  (Secon			

	01 02 03	None 1-4 5-13 14-26	O 5 27-39 O 6 40-48 O 7 49-52	
P46	. What is the na you work or fo question and t	me of the co or which you	ı last worked?	(This
P4		e the kind of	ivity takes place business eg. Ret Firm, Brewery,	ail
		0000 0000 0000 0000	9000 9000 9000 9000 9000	
P48	. What type of w accurately as possi engineer, taxi drive duties.)	ble eg. typist,	ales clerk, `auto n	nechanic, civil



Page 16 of 38




SECTION 10 INCOME (PERSONS 15 YEARS AND OVER) Cont'd	SECTION 11 FERTILITY (FEMALES 15 - 49 YEARS)
6. Government Benefits  0.0000000000000000000000000000000000	P51. How many live born children have you ever had?  No Children = '0' Shade the appropriate oval below. (END INTERVIEW)  0 1 2 3 4 5 6 7 8 9 10+  O O O O O O O O O
7. Gifts and Donations	(One (1) or more children, Shade the appropriate oval)  P52. How old were you when you had your first live born child?  (Age in Years)
8. Remittances from Abroad	P53. How old were you when you had your last live born child?
9. Investments  0.0000000000000000000000000000000000	P54. Did you have any livebirths in the past twelve months?  O 1 No (End Interview) O 2 Yes
10. Other Sources	<ul> <li>One birth</li> <li>2 Two separate births</li> <li>3 Twins</li> <li>4 Three or more</li> <li>5 Not Stated</li> </ul>
11. Total Income during the past Twelve Months  11. Total Income during the past  12. Total Income during the past  13. Total Income during the past  14. Total Income during the past  15. Total Income during the past  16. Total Income during the past  17. Total Income during the past  18. Total Income during the past  19. Total Income during th	P55. Have any of the babies died?  O 1 No (End Interview) O 2 Yes O 1 One O 2 Two O 3 Three or more O 4 Not Stated

Page 17 of 38

## **APPENDIX I**

### **CENSUS DOCUMENTS**



## 3. SUPPLEMENTARY QUESTIONNAIRE







## COMMONWEALTH OF THE BAHAMAS CENSUS OF POPULATION AND HOUSING 2010



## SUPPLEMENTARY QUESTIONNAIRE MAY 3, 2010

## CENSUS OFFICE DEPARTMENT OF STATISTICS

NASSAU OFFICE P. O. BOX N-3904 PHONE 302-2400

FREEPORT OFFICE P.O. BOX F-42561 PHONE 352-7196





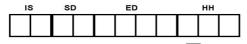
## COMMONWEALTH OF THE BAHAMAS CENSUS OF POPULATION AND HOUSING MAY 3, 2010

CONFIDENTIAL

DEPARTMENT OF STATISTICS

THE STATISTICS ACT 1973  This Census is being taken in exercise of the powers conferred by Section 9, subsection (1) of the Statistics Act 1973.  "Any person required to furnish information, estimates, or returns, or to supply particulars under this Act who fails so to do shall be guilty of an offence."		
	INSTRUCTION	vs
o Use number 2HB	pencil only. (Do not use ink or ballpoint pen.)	o Erase cleanly any mark you wish to change
o Make dark marks	that fill the <u>oval</u> completely.	o Make no stray marks .
	Incorrect Marks	Correct Mark
IDENTIFYING NUM	BER	IS SD ED HH
NAME OF HEAD OF HOUSEHOLD Surname First Name		
ADDRESS OF HOUSI		t Name Town or Settlement
Island		
RESULT CODES  O 1. COMPLETED O 2. PARTIALLY COMPLETED O 3. NOT AT HOME O 4. REFUSED O 5. OTHER(Specify)		
ENUMERATOR	NAME	DATE
FIELD SUPERVISOR	NAME	DATE
AREA MANAGER	NAME	DATE
EDITOR	NAME	DATE
CODER	NAME	DATE







PART C:
POPULATION (ALL PERSONS)
(To be completed for each member of the househole

POPULATION (ALL PERSONS) (To be completed for each member of the household)		
OFFICE CODERS ONLY	P8. What is your union status?	
P1. HOUSEHOLD NUMBER	O 1 Not in a union O 2 Legally married O 3 Common-law-union O 4 Visiting partner O 5 Married but not in a union O 6 Legally Separated and not in a union O 7 Widowed and not in a union O 8 Divorced and not in a union O 9 Not Stated P9. What is your religion/ denomination?	
SECTION 1 DEMOGRAPHIC & SOCIAL CHARACTERISTICS	P10. To which Racial Group do you belong?	
Name of Resident	O 1 Black O 2 Black and White O 3 Black and Other O 4 White	
Surname First Name	O 5 White and Other O 6 Asian O 7 East Indian O 8 Other	
P3. Individual Number	SECTION 2 MIGRATION (ALL PERSONS)	
P4. What is your relationship to the head of the household?	P11. Where were you born?  O 1 Bahamas O 2 Abroad	
O 1 Head of Household	P12. Which island/country was this?	
Relative         Non-Relative           O 2 Spouse/ Partner         O 12 Roommate           O 3 Son         O 13 Boarder           O 4 Daughter         O 14 Roomstip applying	Name of island/country OCOOOOOOOOOOOOOOOOOOOOOOOOOOOOOOOOOOO	
O 14 Domestic employee O 5 Son-in-law O 6 Daughter-in-law O 7 Grandchild O 16 Not Stated	P13. Have you ever lived in another country for at least six months?  O 1 Yes O 2 No (Skip to P16)	
O 8 Parent O 9 Parent-in-law O 10 Brother/Sister O 11 Other relative	P14. In which country did you last reside?	
P5. Sex of Resident O 1 Male O 2 Female	Name of country	
P6. What is your date of birth/ How old were you on your last birthday?	P15. In what year did you last come to The Bahamas to live?	
DD MM YY	Year 0 0 0 0 0 0 0 0 0 0 0 0 0 0 0 0 0 0 0	
	P16. Did you live in another Bahamian island before this one for at least six months?  O 1 Yes O 2 No (Skip to P19)  P17. In which island was this?	
P7. What is your marital status?  O 1 Never married  O 2 Married	Name of island 0 1 2 3 4 5 6 7 8 9	
O 3 Widowed O 4 Divorced O 5 Legally Separated	P18. In which year did you move to this island on which you now live?	
O 9 Not Stated	Year 000000000000000000000000000000000000	

Page 3 of 30





P19. Of what country are you a citizen?	SECTION 4 HEALTH INSURANCE (ALL PERSONS)
Name of country  (If not Bahamas Skip to P21)  (If 2 3 4 5 6 7 8 9)  P20. If you are a Bahamian citizen, by what method did you acquire citizenship?	P27. What type of health insurance coverage do you have? (Not NIB)  O 1 Individual O 2 Group O 3 Individual and Group O 4 None
O 1 Born to Bahamian parent (s)     O 2 Born in The Bahamas to Non-Bahamians	SECTION 5 TECHNOLOGY & COMMUNICATION (ALL PERSONS)
<ul><li>3 Adopted by Bahamians</li><li>4 Married to a Bahamian Husband</li><li>5 Other Naturalization</li></ul>	P28. Do you have access to the Internet? O 1 Yes O 2 No (Skip to P30)  Please Note: Children 0-2 years are to be recorded as having no Internet access at P28.
SECTION 3 DISABILITY (ALL PERSONS)	P29. Where did you use the Internet in the last three months? (give main form of access)
P21. Do you have a long term disability?  O 1 Yes O 2 No (Skip to P27) O 3 Not Stated (Skip to P27)  P22. What type of disability do you have? (Shade one only; the main disability)  O 1 Sight Only (totally blind, legally blind) O 2 Hearing Only (partially or totally deaf, use of hearing aids)	O 1 Home O 2 Work O 3 Educational Institution O 4 Public Library O 5 Internet Cafe' O 6 Cellular Phone/ PDA O 7 Family or friend's House O 8 Other
<ul> <li>Q 3 Speech/ Communication Only</li> <li>Q 4 Learning/ Intellectual (e.g. slowness or difficulty learning)</li> <li>Q 5 Autism</li> </ul>	SECTION 6 EDUCATION AND CHILDCARE (ALL PERSONS)
O 6 Mobility/ Moving (due to absent or impaired limb) O 7 Mobility/ Moving (due to localized, paraplegic, quad. paralysis) O 8 Gripping (unable to use fingers to grip or handle objects) O 9 Mental Disorders O 10 Multiple Disabilities (any combination of the above disabilities) O 11 Other	P30. Are you attending a school or any educational institution now? (Home Schooling included)  O 1 Yes, Full time (Skip to P32)  O 2 Yes, Part time  O 3 No (0 - 5 Years, Continue)  O 4 No (6 Years and over, Skip to P32)  Children 0-2 years, shade option 3 at P30 and continue.
out any activities?  O 1 Yes O 2 No (Skip to P25)	CHILDCARE (Children 0 - 5 Years and not attending school)
P24. Which of your activities are affected by your disability? (Shade all that apply)  1 Selfcare (dressing, bathing, etc.)  2 Moving/ Mobility (within the home)  3 Moving/ Mobility (outside the home)  4 School/ Education  5 Employment  6 Social Events  7 Family/ Home life  8 Other	P31A. How is (N) cared for during regular school hours?  O 1 By you, your partner/spouse or relative in your home O 2 By a childcare provider in your home O 3 In another home with 4 or less children O 4 In another home with 5 or more children O 5 Nursery/Daycare O 6 Other(Specify)  P31B. Do you pay for this childcare service? O 1 Yes O 2 No
P25. What was the cause of your disability?  O 1 From birth O 2 Disease/illness contracted	(END INTERVIEW FOR PERSONS 0 - 5 YEARS NOT ATTENDING SCHOOL)
O 3 Accident (road traffic) O 4 Accident (other)	EDUCATIONAL ATTAINMENT
O 5 Exposure to toxic substances (gases, chemicals, etc.) O 6 Other(Specify) O 7 Not known	P32. What is the highest level of education that you have obtained up to the present time?  O 1 None
P26. How old were you when you became disabled?	O 2 Pre-School/Kindergarten
	3 Primary       1       2       3       4       5       6         4 Secondary School       7       8       9       10       11       12       13+         5 Post Secondary/Technical/Vocational (non-tertiary)         6 College/University       1       2       3       4       5+         7 Other       (Specify)





EDUCATIONAL QUALIFICATION	SECTION 7 TRAINING (PERSONS 15 YEARS AND OVER)
P33A. What is the highest qualification that you have obtained up to the present time? (Exclude Honorary	P34. Are you being trained or have been trained for a
Degrees)	profession, craft or trade? (main training)
O 1 None	O 1 Yes
O 2 School Leaving Cert./High School Diploma	O 2 No Skip to P39 O 3 Don't Know
END INTERVIEW FOR PERSONS 0 - 14 YEARS	P35. What is/was this profession, craft or trade?
ANSWERING OPTIONS 1 OR 2	(Be specific, do not list vague answers.)
<b>O</b> BJC —	000000000
O Pitman 1	
O DSA Stage 1	
O CXC Basic Proficiency	0 1 2 3 4 5 6 7 8 9
O CSE	P36. What is the status of this training?
O Cambridge Jr. School, etc.	O 1 Completed
O 4	O 2 Currently on-going
G.C.E. 'O' Levels	P37. What is/was the main method used to obtain this training? (Shade one option only)
200	O 1 Apprenticeship
O BGCSE	O 2 On the job training O 1 Experience O 2 Formal
O Pitman Stage 2 & 3 Skip to P33B	G 3 High School Training Programme     Vocational/Trade School/Technical Institution
O RSA 2	O 5 College/University
Cambridge School	O 6 Individual Study O 7 Self-taught (Skip to P39)
O CXC General Proficiency, etc.	O 8 Distance Learning(on-line, virtual learning/conference streaming)
O 5	9 Mail Correspondence     10 Commercial/Secretarial/Business/Computer School
O G.C.E. 'A' Levels	O 11 Other(Specify)
O RSA 3	P38. What type of qualification/certification will/did
O Cambridge Higher School Certificate, etc.	you receive on completion of this training?
O International Baccalaureate (IB) Diploma	1 BGCSE/Pitman/RSA     2 Post High School Certificate/Diploma
O 6 Technical/Vocational Certificate (Skip to P34)	O 3 Associate Degree
O 7 Associate Degree	O 4 Bachelor Degree O 5 Post Graduate Certificate/Diploma
O 8 Pre-Bachelor Certificate/Diploma	O 6 Masters Degree O 7 Doctorate Degree
O 9 Bachelor Degree Skip	O 8 Certificate with Examination
O 10 Post Bachelor Certificate/Diploma P33C	O 9 Certificate without Examination     10 Professional Certificate/Qualification (university based)
O 11 Professional Certificate/Qualification (university based) O 12 Professional Certificate/Qualification (non-university based)	O 11 Professional Certificate/Qualification (non-university based) 12 None
O 13 Masters Degree	O 13 Other(Specify)
O 14 Doctorate Degree	
O 15 Other (Specify)	SECTION 8 TRANSPORTATION (PERSONS 15 YEARS AND OVER)
P33B. Number of subjects passed	P39. What is your main form of transportation? (If family
	members take turns driving the family vehicle, one
	must report driver and the others passengers)  O 1 Walk
(Persons answering P33B, Skip to P34)	O 2 Bicycle/Motor Cycle
	O 3 Jitney/Bus O 4 Golf Cart
P33C.	O 5 Private Vehicle as a Passenger O 6 Private Vehicle Driver
	O 7 Boat/Ferry
Qualification O O O O O O O O O	Specify)
(e.g. B.A., B.Sc., etc)	
1 (3) 1 H	SECTION 9 ECONOMIC ACTIVITY
P33D. In what major/field did you	(PERSONS 15 YEARS AND OVER)
earn this certificate/ diploma/degree?	
OOOOOOOO	P40. Did you do any work at all for any length of time during the week of April 25-May 1, 2010?
Major/Field	O 1 Yes Skip to P42 O 2 No
0 1 2 3 4 5 6 7 8 9	5 - 1-1 Ship to 1 42

Page 5 of 30





P41. What was your main activity during that week?  O 1 Had a job but did not work (Continue)  O 2 Looked for work during the reference week O 3 Looked for work during the past 4 weeks  O 4 Did not look but wanted to work, was able and was available during the past 4 weeks  O 5 Voluntary work without pay Home duties O 7 Student O 8 Disabled O 9 Retired O 10 Other (Specify) Skin to P45	P49. Are/were you self-employed or working for someone else in your main job?  O 1 Government Employee O 2 Quasi-Government (BTC, BEC, Water and Sewerage Corp etc.) O 3 Private Employee O 4 Self-Employed with employee/s O 5 Self-Employed without employee/s O 6 Unpaid Family Worker O 7 Other(Specify)
P42. How many paid jobs did you have during the week of April 25 - May 1, 2010?	SECTION 10 INCOME (PERSONS 15 YEARS AND OVER)
O 1 One O 2 Two O 3 Three or more O 4 None  P43. How many hours did you work on your main job during that week? (For Persons answering "1" at P41, shade "None" at P43 and Skip to P45)	P50. During the past twelve (12) months, did you receive income from any of these sources? If so, state the amount in the space provided (B\$ to the nearest whole number eg. 12565.80 = 12566)
O 1 None O 4 16-32 O 2 1-8 O 5 33-44 O 3 9-15 O 6 45 & Over (Persons answering P43, Skip to P45)  P44. Have you ever worked for at least two consecutive weeks? O 1 Yes O 2 No (Skip to P50)	(Primary Job)  1. Wages, Salary, Commission, Tips, etc.
P45. How many weeks did you work in the past twelve months?  O 1 None O 5 27-39 O 2 1-4 O 6 40-48 O 3 5-13 O 4 14-26  P46. What is the name of the company/business where you work or for which you last worked? (This question and the following questions refer to main job)	(Secondary Job)  2. Wages, Salary, Commission, Tips, etc.  0 0 0 0 0 0 0 0 0 0 0 0 0 0 0 0 0 0 0
P47. What kind of business or activity takes place there? (Describe the kind of business eg. Retail Store, Primary School, Law Firm, Brewery, etc.)	3. Own Business  0.000000000000000000000000000000000
P48. What type of work do/did you do? (Describe your job as accurately as possible eg. typist, sales clerk, auto mechanic, civil engineer, taxi driver, etc. If necessary, list main tasks and duties.)	4. Retirement Pension  0.0000000000000000000000000000000000
00000000000000000000000000000000000000	5. Old Age Pension  5. Old Age Pension  1. Old

Page 6 of 30






SECTION 10 INCOME (PERSONS 15 YEARS AND OVER) Cont'd	SECTION 11 FERTILITY (FEMALES 15 - 49 YEARS)
6. Government Benefits  0 0 0 0 0 0 0 0 0 0 0 0 0 0 0 0 0 0 0	P51. How many live born children have you ever had?  No Children = '0' Shade the appropriate oval below. (END INTERVIEW)  0 1 2 3 4 5 6 7 8 9 10+ 0 0 0 0 0 0 0 0 0
$\Box$ $\bigcirc$	(One (1) or more children, Shade the appropriate oval)
7. Gifts and Donations 000000000000000000000000000000000000	P52. How old were you when you had your first live born child?  (Age in Years)
8. Remittances from Abroad	P53. How old were you when you had your last live born child?
0123456789	(Age in Years)
9. Investments	
	P54. Did you have any livebirths in the past twelve months?
	O 1 No (End Interview)
	O 2 Yes O 1 One birth
10. Other Sources	O 2 Two separate births O 3 Twins
	O 4 Three or more O 5 Not Stated
	P55. Have any of the babies died?
11. Total Income	O 1 No (End Interview)
during the past Twelve Months	O 2 Yes O 1 One
	O 2 Two O 3 Three or more O 4 Not Stated

Page 7 of 30

## **APPENDIX I**

### **CENSUS DOCUMENTS**



## 4. INSTITUTIONAL QUESTIONNAIRE





## COMMONWEALTH OF THE BAHAMAS CENSUS OF POPULATION AND HOUSING 2010



## INSTITUTIONAL QUESTIONNAIRE MAY 3, 2010

## CENSUS OFFICE DEPARTMENT OF STATISTICS

NASSAU OFFICE P. O. BOX N-3904 PHONE 302-2400 FREEPORT OFFICE P.O. BOX F-42561 PHONE 352-7196





## COMMONWEALTH OF THE BAHAMAS CENSUS OF POPULATION AND HOUSING MAY 3 2010

CONFIDENTIAL	MAY 3, 20	010	DEPARTMENT OF STATISTICS
THE STATISTICS ACT 1973 This Census is being taken in exercise of the powers conferred by Section 9, subsection (1) of the Statistics Act 1973. "Any person required to furnish information, estimates, or returns, or to supply particulars under this Act who fails so to do shall be guilty of an offence."			
	INSTRUCT	TONS	
o Use number 2HB penci	l only. (Do not use ink or ballpoint pen	.) o Erase cleanly a	any mark you wish to change
o Make dark marks that t	fill the <u>oval</u> completely.	o Make no stray	marks .
	Incorrect Marks	Correct Mar	k
IDENTIFYING NUMBER		IS SD	ED HH
NAME OF HEAD OF HOUSI	NAME OF HEAD OF HOUSEHOLD		
ADDRESS OF DWELLING UNIT House No. Street Name Settlement/Supervisory District/Subdivision			
	RESULT CODI	ES	
O 1. COMPLETED O 2. PARTIALLY COMPLETED O 3. NOT AT HOME O 4. REFUSED O 5. OTHER(Specify)			
ENUMERATOR	NAME	DATE_	
FIELD SUPERVISOR	NAME	DATE_	
AREA MANAGER	NAME	DATE_	
EDITOR	NAME	DATE_	
CODER	NAME	DATE_	



IDENTIFYING NUMBER		
ISLAND		
SUPERVISORY DISTRICT NUMBER		
ENUMERATION DISTRICT NUMBER		
OCCUPIED HOUSEHOLD NUMBER		
NUMBER OF PERSONS IN HOUSEHOLD		
PART A: HOUSING TO BE COMPLETED BY THE HEAD OF THE HOUSEHOLD/REFERENCE PERSON		
HL1. Give the name/type of this living quarters.  (e.g. Private dwelling, Private dwelling in Crystal Palace Hotel, Private dwelling on Fox Hill Prison Compound, Private dwelling in Police Barracks, St Francis Conven		







POPULATION	TT C: (ALL PERSONS) member of the household)
OFFICE CODERS ONLY	P8. What is your union status?
P1. HOUSEHOLD NUMBER	O 1 Not in a union O 2 Legally married O 3 Common-law-union O 4 Visiting partner O 5 Married but not in a union O 6 Legally Separated and not in a union O 7 Widowed and not in a union O 8 Divorced and not in a union O 9 Not Stated P9. What is your religion/ denomination?
SECTION 1 DEMOGRAPHIC & SOCIAL CHARACTERISTICS	P10. To which Racial Group do you belong?
Name of Resident	O 1 Black O 2 Black and White O 3 Black and Other O 4 White
Surname First Name  P3. Individual Number	O 5
	SECTION 2 MIGRATION (ALL PERSONS)
P4. What is your relationship to the head of the household?  O 1 Head of Household	P11. Where were you born? O 1 Bahamas O 2 Abroad
Relative         Non-Relative           O 2 Spouse/ Partner         O 12 Roommate           O 3 Son         O 13 Boarder           O 4 Daughter         O 14 Domestic employee           O 5 Son-in-law         O 15 Other non-relative           O 6 Daughter-in-law         O 16 Not Stated	P12. Which island/country was this?  Name of island/country  Name of island/country  1 2 3 4 5 6 7 8 9  P13. Have you ever lived in another country for at least six months?  1 Yes 0 2 No (Skip to P16)
<ul> <li>8 Parent</li> <li>9 Parent-in-law</li> <li>10 Brother/ Sister</li> <li>11 Other relative</li> </ul>	P14. In which country did you last reside?  Name of country  Name of country
P5. Sex of Resident O 1 Male O 2 Female	P15. In what year did you last come to
P6. What is your date of birth/ How old were you on your last birthday?  DD MM YY	The Bahamas to live?  Year  Year
	0 1 2 3 4 5 6 7 8 9
☐000ÔO0000 ☐0000000000 ☐000000000	P16. Did you live in another Bahamian island before this one for at least six months?  O 1 Yes O 2 No (Skip to P19)  P17. In which island was this?
P7. What is your marital status?	Name of island 0 1 2 3 4 5 6 7 8 9
O 2 Married O 3 Widowed O 4 Divorced O 5 Legally Separated	P18. In which year did you move to this island on which you now live?
O 5 Legally Separated O 9 Not Stated	Year QQQQQQQQQQ



P19. Of what country are you a citizen?	HEALT	SECTION 4 IH INSURANCE (ALL PERSO	NS)
Name of country  (If not Bahamas Skip to P21)  (If not Bahamas Skip to P21)  (If not Bahamas Skip to P21)  (If you are a Bahamian citizen, by what method did you acquire citizenship?	have? (N O 1 O 2 O 3	pe of health insurance coverage Not NIB) Individual Group Individual and Group None	do you
O 1 Born to Bahamian parent (s)		SECTION 5	
O 2 Born in The Bahamas to Non-Bahamians	TECHNOLOGY	Y & COMMUNICATION (ALL	PERSONS)
Adopted by Bahamians     Adopted to a Bahamian Husband	P28. Do you have access to the Internet?		
O 5 Other Naturalization		S O 2 No (Skip to P30)	
	Please Note:	Children 0-2 years are to be rec having no Internet access at P2	
SECTION 3		id you use the Internet in the last	
P21. Do you have a long term disability?  O 1 Yes O 2 No (Skip to P27) O 3 Not Stated (Skip to P27)  P22. What type of disability do you have? (Shade one only; the main disability)  O 1 Sight Only (totally blind, legally blind) O 2 Hearing Only (partially or totally deaf, use of hearing aids)	O 1 Home O 2 Work O 3 Education O 4 Public Lib O 5 Internet C O 6 Cellular Pt	care hone/PDA friend's House(Spe	ecify)
Speech / Communication Only     Learning/ Intellectual (e.g. slowness or difficulty learning)     Solutism	EDUCATIO	SECTION 6 ON AND CHILDCARE (ALL PI	ERSONS)
6 Mobility/ Moving (due to absent or impaired limb) 7 Mobility/ Moving (due to localized, paraplegic, quad. paralysis) 8 Gripping (unable to use fingers to grip or handle objects) 9 Mental Disorders 0 10 Multiple Disabilities (any combination of the above disabilities) 0 11 Other	P30. Are you a education O 1 Yes, Ful O 2 Yes, Pa O 3 No (0 -	attending a school or any nal institution now? (Home School Il time (Skip to P32)	ling included)
out any activities?	100 to 10	y 4 By	
O 1 Yes O 2 No (Skip to P25)	CHILDCARE	(Children 0 - 5 Years and not attending school)	
P24. Which of your activities are affected by your disability? (Shade all that apply)  1 Selfcare (dressing, bathing, etc.)  2 Moving/ Mobility (within the home)  3 Moving/ Mobility (outside the home)  4 School/ Education  5 Employment  6 Social Events  7 Family/ Home life  8 Other	<ul> <li>O 1 By you, yo</li> <li>O 2 By a child</li> <li>O 3 In another</li> <li>O 4 In another</li> <li>O 5 Nursery/D</li> <li>O 6 Other</li> </ul> P31B. Do you	(N) cared for during regular scl our partner/spouse or relative in your had care provider in your home thome with 4 or less children thome with 5 or more children paycare	ome
P25. What was the cause of your disability? O 1 From birth O 2 Disease/illness contracted	Comment of the Commen	NTERVIEW FOR PERSONS 0 - 5 TTENDING SCHOOL)	YEARS
O 3 Accident (road traffic) O 4 Accident (other)	EDUCATIONA	AL ATTAINMENT	
O 5 Exposure to toxic substances (gases, chemicals, etc.) O 6 Other(Specify) O 7 Not known	have obta O 1 None	ne highest level of education that ined up to the present time?	t you
P26. How old were you when you became disabled?  (Age)  (Age)  (O)  (O)  (O)  (O)  (O)  (O)  (O)  (	O 4 Secondary S O 5 Post Second	Andergarten  1	



EDUCATIONAL QUALIFICATION  P33A. What is the highest qualification that you have	SECTION 7 TRAINING (PERSONS 15 YEARS AND OVER)
P33A. What is the highest qualification that you have	
obtained up to the present time? (Exclude Honorary Degrees)  1 None 2 School Leaving Cert./High School Diploma  END INTERVIEW FOR PERSONS 0 - 14 YEARS ANSWERING OPTIONS 1 OR 2  3 BJC O Pitman 1 O RSA Stage 1 O CXC Basic Proficiency CSE O Cambridge Jr. School, etc.  4 G.C.E. 'O' Levels O BGCSE O Pitman Stage 2 & 3 O RSA 2 O Cambridge School O CXC General Proficiency, etc.	P34. Are you being trained or have been trained for a profession, craft or trade? (main training)  1 Yes 2 No 3 Don't Know  P35. What is/was this profession, craft or trade? (Be specific, do not list vague answers.)  P36. What is the status of this training?  1 Completed 2 Currently on-going  P37. What is/was the main method used to obtain this training? (Shade one option only)  1 Apprenticeship 2 On the job training Programme 4 Vocational/Trade School/Technical Institution 5 College/University 6 Individual Study 7 Self-taught (Skip to P39) 8 Distance Learning (on-line, virtual learning/conference streaming)
05	O 9 Mail Correspondence
O 5  O G.C.E. 'A' Levels O RSA 3 O Cambridge Higher School Certificate, etc. O International Baccalaureate (IB) Diploma  O 6 Technical/Vocational Certificate (Skip to P34) O 7 Associate Degree O 8 Pre-Bachelor Certificate/Diploma O 9 Bachelor Degree O 10 Post Bachelor Certificate/Diploma	O 9 Mail Correspondence O 10 Commercial/Secretarial/Business/Computer School O 11 Other

Page 6 of 34

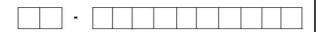
## **APPENDIX I**

### **CENSUS DOCUMENTS**



## **5. VACANT QUESTIONNAIRE**









## COMMONWEALTH OF THE BAHAMAS CENSUS OF POPULATION AND HOUSING 2010



VACANT DWELLING MAY 3, 2010

#### **CENSUS OFFICE**

#### **DEPARTMENT OF STATISTICS**

NASSAU OFFICE P. O. BOX N-3904 PHONE 302-2400

FREEPORT OFFICE P.O. BOX F-42561 PHONE 352-7196





#### COMMONWEALTH OF THE BAHAMAS CENSUS OF POPULATION AND HOUSING MAY 3, 2010

MAY 3, 2010 CONFIDENTIAL

DEPARTMENT OF STATISTICS

THE STATISTICS ACT 1973  This Census is being taken in exercise of the powers conferred by Section 9, Subsection (1) of the Statistics Act 1973.  "Any person required to furnish information, estimates, or returns, or to supply particulars under this Act who fails to do so shall be guilty of an offence."				
IDENTIFYING NU	UMBER	ıs.	SD. ED. DWELLING NO.	
ADDRESS OF DWELLING UNIT	<b>C</b>			
	House No.	Street Name	Settlement/Supervisory District/Sub-divisio	
		Island		
ENUMERATION	DISTRICT			
DWELLING UNI	Γ NUMBER			
TYPE OF DWELLING	UNIT			
1. SINGLE DE	гаснед	3. PART OF A PRIVATE DWELLING	5. TOWNHOUSE 7. OTHER	
2. SINGLE ATT (Dwelling Unit		4. APARTMENT/ FLAT	6. DWELLING ATTACHED TO A BUSINESS	
STATUS OF PRIV	ATE VACANT DWE	LLING		
1. WINTER RE 2. SECONDARY	SIDENCES Y RESIDENCE(DOMESTIC	D)	3. FOR RENT 4. FOR SALE	
5. OTHER		(Specify)		
ENUMERATOR	NAME		DATE	
FIELD SUPERVISOR	NAME		DATE	
AREA MANAGER	NAME		DATE	
EDITOR	NAME		DATE	
CODER	NAME		DATE	

## **APPENDIX II**

### 2010 CENSUS OF POPULATION AND HOUSING



## **CONCEPTS AND DEFINITIONS**

#### **APPENDIX II**

#### 2010 CENSUS OF POPULATION AND HOUSING

#### **CONCEPTS AND DEFINITIONS**

#### **Concepts and Definitions**

The concepts and definitions on which the Census questions were based were in compliance with the guidelines established by the Regional Census Coordinating Committee (CRCC). This was to allow for comparability at both the regional and international levels as well as with earlier census results.

#### 1. Census Day

Census Day was Monday, May 3, 2010. This was the reference day and therefore, all questions on the questionnaire (excluding the economic activity and fertility) referred to the circumstances existing on this particular day. Field enumeration began on Tuesday, May 4th.

#### 2. Record of Visits

This is the record of the list of households and the composition of these households which was kept by the enumerator. It also serves as a register of all households, business places and institutions in The Bahamas. This register is used as a frame for the designing of Household and Business Surveys carried out in the intercensal years.

#### 3. Population

#### The Total Population consisted of the following:

- (i) Persons in their usual place of residence on Census Day eg. family members, lodgers and live-in employees
- (ii) Persons who were temporarily away on a business trip, on vacation or away at school or university
- (iii) Persons in hospitals or other institutions
- (iv) Newborn babies in hospital (born by Census Day May 3<sup>rd</sup>)
- (v) Persons with no fixed place of abode
- (vi) Bahamians serving in the diplomatic corps who were resident abroad
- (vii) Spouses who worked on another island but come home periodically.

#### 4. Supervisory District

Geographical areas (synonymous with the 2010 political boundaries) for which data were collected. These geographical areas consist of smaller areas called enumeration districts.

#### 5. Household

The term 'household' refers to a person or group of persons who live in a private dwelling unit. The concept of "household" is based on the arrangements made by persons individually or in groups for providing themselves with food and other essentials for living. Anyone of the following may constitute a household.

- (i) a person living alone
- (ii) one or more family(ies) with or without lodgers or servants
- (iii) a group of unrelated persons living together
- (iv) occupants of an institution, hotel, convent, etc.

#### 6. Head or Reference Person of Household

This is the person who was acknowledged by the interviewee and other members of the household to be the head of the household.

#### 7. Family

For Census purposes, the following constitutes "Families":

#### **ALL MEMBERS RELATED:**

- Married couple, with or without child/ children (The children may be of one or both parents as long as these children are <u>not</u> married, nor separated, nor living with a partner, nor do they have any children living in the same household).
- Unmarried couple (common law union), with or without children
- Mother with child/ children

Father with child/children

Adult child/ children with live-in parent(s) only; (adult child is not married, not separated nor living

with a partner. However, he/she can be divorced.)

Adult child/ children with live-in parent(s) with other related persons under 18 yrs old (These related

persons under 18 years old will be considered as dependents of child/children).

Other adult relatives living with a child/ children under 18 yrs old. (i.e. grandparents with

guardianship of minors; Aunt/ Uncle with a niece/ nephew under 18 yrs; Adult siblings with

guardianship of younger siblings under 18 yrs, etc)

• Other relatives living together, none of whom constitute a family nucleus (all 18 yrs and older) –

siblings only.

**NOT ALL MEMBERS RELATED:** 

Adult child with live-in parent(s) with other persons under 18 yrs old; (some or none are related to

the nucleus, i.e. the family reference person or the live-in parent)

Adult living with other persons under 18 yrs old; (all or some are non relatives).

8. Marital Status

"Marital Status" is the personal legal status of each individual in relation to the marriage laws or

customs of The Bahamas. The marital status options were as follows:-

**Never married:** A person who is single and has never been legally married.

Married: A person whose marriage has gone through a legal marriage ceremony in accordance with the

law.

**Widowed:** The individual was legally married but his/her spouse has died.

Divorced: the individual was legally married but has gone through legal proceedings for the marriage to

be officially dissolved.

Legally separated: applies to a married couple living apart as a result of the decision of the court or

legal system of the country.

86

#### 9. Union Status

Union Status is the type of relationship that a man or woman was currently engaged in at the time of the census. The information obtained provides for further study on family formations, that is, how families are formed, the type of relationships children are born into and how children are being cared for in the home. The options were as follows:

Not in a union: the individual is not living with a partner, nor has he/she ever been legally married.

**Legally Married:** refers to a union in which an individual is currently living with the spouse to whom he/she is legally married to. Exceptions:

- (i) spouses who are temporarily apart for work purposes or other unavoidable circumstances
- (ii) Migrants who are residing in The Bahamas but their spouse lives in another island/country.

**Common-law Union:** the partners share a common household even though the union has not been established by a legal process. This union/ relationship has nothing to do with the individual's marital status.

**Visiting Partner:** refers to both males and females 15 years and older who have fathered or had child/ren in the last 12 months prior to Census Day. During the 12 month period that the child/ren were conceived, the parent was not currently living with a spouse or partner.

**Married but not in a union:** this person has been legally married but is currently living without a spouse/partner.

**Legally separated and not in a union:** this type of relationship/union refers to a person who has been married but is legally separated and is currently living without a partner.

**Widowed and not in a union:** this person has been legally married but due to the death of the spouse, they are widowed and is currently living without a partner.

**Divorced and not in a union:** this person was legally married but is currently legally divorced and is presently living without a partner.

#### 10. Total Household Income

This is the aggregate income of all members of the household from all sources, which was earned, gained or obtained during the past 12 months. This includes income from wages and salaries, as well as income from property or other investments, private educational scholarships, pensions, welfare, alimony, child support, etc.

#### 11. Building Unit

A building is any independent, free-standing structure comprising of one or more rooms or other spaces, covered by a roof and usually enclosed within external walls which extend from the foundation to the roof.

A building may be used or intended for residential, commercial or industrial purposes or for the provision of services. It may therefore be a factory, shop, detached dwelling, apartment building, shopping centre, church, repair shop, etc.

#### 12. <u>Dwelling Unit</u>

To be classified as a dwelling, living quarters must be structurally separate and must have a private entrance either from the outside or from a common hall, lobby or stairway inside the building. The entrance must be one that can be used without passing through anyone else's living quarters.

#### Examples of dwellings are:-

- (1) Single Detached/ Single house
- (2) Single Attached (Dwelling units only)
  - (a) each half of a duplex, triplex, etc
  - (b) a large building that has been structurally sub-divided to contain more than one housing unit. Eg. A large house which has been converted into several units.
- (3) Part of a Private Dwelling: a self-contained private dwelling which has been partitioned off from other spaces in a single house.
- (4) Apartment/Flat (dwelling units only): this type is usually found one on top of the other, that is, the floor of one is the roof of the other.
- (5) **Townhouse:** this is a self-contained unit (usually in blocks of units) with separate legal title to ownership. They may stand alone or attached (joined to another townhouse).
- (6) **Dwelling attached to a Business:** a dwelling or dwellings adjoining a store or other commercial unit.
- (7) Other: Any type of living quarters which does not easily fit into any of the groups outlined above. For example, boat, bus, trailer, etc.

#### 13. Types of Living Quarters

For Census purposes, dwellings were divided into two (2) main groups as follows:

- (i) **PRIVATE DWELLINGS** are those in which a family or other small group of individuals reside, such as a single house, apartment/flat, or townhouse.
- (ii) COLLECTIVE DWELLINGS included such special types of dwellings as hotels, institutions (eg. hospitals, the prison, military barracks, convents, children and old folks' homes, etc) and other group quarters in which fairly large numbers of unrelated persons are likely to reside.

#### 14. The Status of Dwellings

Dwellings can be categorized as follows:

- 1. OCCUPIED -- during the period of the census, persons were currently living in the dwelling unit.
- **2.** <u>VACANT</u> -- any dwelling unit which is suitable for occupancy but was unoccupied at the time of the census.

#### 15. Status of Vacant Dwellings:-

- 1. Winter Residences: private dwellings that are owned by persons from abroad.
- 2. Secondary Residences (Domestic): private dwellings that are owned by Bahamians.
- **3. For Rent:** private dwellings which are "For Rent".
- **4. For Sale:** private dwellings which are "For Sale".
- **Other:** included seasonal vacancies such as vacation or holiday homes, time-share units and seasonal workers' quarters/complexes (dwellings used to house temporary residents/workers of a project).

#### 16. Types of Tenure

Tenure refers to the right or title by which a dwelling is occupied. The types of tenure are as follows:-

**Owned fully:** means that the dwelling is fully paid for i.e. no mortgage/claim exists for the dwelling.

**Owned (mortgage):** a dwelling which is not fully paid for such as one which has a mortgage or some other claim to it.

**Rent:** the dwelling does not belong to any member of the household and payments are made monthly for occupancy of the dwelling unit.

**Rent Free**: no member of the household pays rent for occupancy of the dwelling. The dwelling is provided free of charges, whether or not in return for services rendered e.g. parsonage or government housing.

**Lease:** a contract in which a dwelling is being used or occupied; an option of buying may or may not exist. Usually, the total sum and time period are stipulated in the contract.

**Other:** any other type of tenure not listed above. An example "squatting" wherein households were found occupying a dwelling unit without permission of the owner and without any rights to the dwelling.

#### 17. Shelter Cost

The cost of occupying a dwelling unit is regarded as the shelter cost. In the case of units owned (mortgage), it is the monthly mortgage payments; in the case of rented units, it is the monthly rent and lease, it is the yearly leased payments, etc.

#### 18. Water Supply

#### **Piped Water**

"Piped water" is water which is piped into the dwelling or yard and can be controlled by a tap.

**Public Piped:** water that is piped through public mains or is obtained from any other public source (eg. well, tank, etc) outside the private lot on which the dwelling is situated.

**Private Piped:** water that is piped from a private well, spring or other private source located on the property on which the dwelling is situated.

#### **Not Piped Water**

Water is not piped into the yard or dwelling unit.

**Public Not Piped:** can either be a public well or tank at a central location in the community that is accessible to everyone or a public standpipe or hand pump on the side of the road.

**Private not Piped:** this water source is usually a well that is owned by the householder and is situated on the private property.

#### 19. Economically Active Population

The economically active population is that segment of the population, fifteen years of age and over, engaged in or willing and able to be engaged in the production of goods and services. It is composed of those persons with jobs – the employed, and those persons without jobs but who were engaged in some job-seeking activity four weeks prior to the census. Included in this population were:-

- (i) Persons who had jobs and were at work during the reference week.
- (ii) Persons who had jobs but were absent from work during the reference week because of illness, vacation, labor disputes, weather conditions, etc.
- (iii) Persons who at the time of the enumeration had never worked before and were actively seeking work during the reference week.
- (iv) Persons who had previously worked, however, at the time of the enumeration, were not working but were actively seeking work during the reference week.

Groups (i) and (ii) constitute the employed labor force and groups (iii) and (iv) represent the unemployed labor force.

#### 20. Non – Economically Active Population

The non-economically active population is that portion of the population fifteen years of age and over who were not engaged in the production of goods and services during the census reference week; nor were they seeking to be engaged during the four weeks prior to census reference week. This population included the following groups of persons:-

**Homemakers** – persons who during the reference week were engaged in general housekeeping duties (within their own homes) for which they did not receive pay.

- (ii) Students persons who were attending an educational institution on a full time basis during the reference week.
- (iii) Retirees persons who had terminated their employment and were not seeking work during the reference week.
- (iv) **Disabled** persons who were incapacitated in some form and therefore were unable to work or seek work during the reference week.
- (v) Other persons receiving public aid or private support and others not falling into any of the above categories.

#### 21. Type of Industry


This refers to the type of work in which the individual was primarily engaged during the 12 months preceding census.

#### 22. Type of Occupation

This is the type of work which was performed by the individual during the 12 months prior to the census and refers to his main job.

## **APPENDIX III**

## **2010 CENSUS OF POPULATION AND HOUSING**



# BOUNDARY DESCRIPTIONS FOR SUPERVISORY DISTRICTS

#### **APPENDIX III**

#### 2010 CENSUS OF POPULATION AND HOUSING

#### **BOUNDARY DESCRIPTIONS FOR SUPERVISORY DISTRICTS**

#### **NEW PROVIDENCE**

#### 01 YAMACRAW

Bounded on the North by Prince Charles Drive; on the East by Milton Street, Falcon Crest, Meadows Way, Meadows Boulevard, Meadows Close, Falcon Crest, Cumberland Place to Yamacraw Hill Road; on the South to an Unnamed Road east of Saint Andrew Beach to its terminus to an imaginary line that extends to the sea; along the coast line to the high water mark that meets an imaginary line on the West of Marigold Farm Road, Lumumba Road, Fox Hill Road, Yamacraw Hill Road, Commonwealth Boulevard, Malaysia Way, Saint Vincent and Commonwealth Boulevard.

#### 02 ELIZABETH

Bounded on the North by Pine Barren Road and Prince Charles Drive; on the East by Commonwealth Boulevard, St. Vincent Avenue, Malaysia Way, Commonwealth Boulevard, Yamacraw Hill Road and Fox Hill Road; on the South by Lumumba Road; and on the West by Marigold Farm Road, Joe Farrington Road, Sea Breeze Boulevard, Bay Lily Drive and Sea Breeze Drive.

#### 03 SAINT ANNES

Bounded on the North, East and South by the sea; on the West by an imaginary line that extends to the terminus of an Unnamed Road (east of Saint Andrew Beach), Yamacraw Hill Road, Cumberland Place, Falcon Crest, Meadows Close, Meadows Boulevard, Meadows Way, Falcon Crest, Milton Street, Prince Charles Drive, Sherwood Drive, Camperdown Drive, an imaginary line that extends to Curtis Close and Fox Hill Road.

#### 04 FOX HILL

Bounded on the North by Bernard Road, Cockburn Street, Step Street, Fox Hill Road, Curtis Close and an imaginary line that extends to Camperdown Drive; on the East by Sherwood Drive; on the South by Prince Charles Drive, Pine Barren Road, an imaginary line that extends to Sea Breeze Drive; and on the West by an imaginary line that extends to Spring Terrace, Winters Drive to Prince Charles Drive to Jean Street and Hill Side Park Road.

#### 05 MONTAGU

Bounded on the North by the Sea (including Paradise Island); on the East by Fox Hill Road, Step Street and Cockburn Street; on the South by Bernard Road; and on the West by Village Road and to the prolongation of Greenwood Road an imaginary line that extends to the terminus of Perth Street to an imaginary line that extends to Highland Terrace, Shirley Street and Armstrong Street.

#### 06 SEA BREEZE

Bounded on the North by Prince Charles Drive; on the East by Winters Drive, Spring Terrace, an imaginary line that extends to Sea Breeze Drive, Bay Lily Drive, Sea Breeze Boulevard, Joe Farrington Road and Marigold Farm Road to its terminus; on the South by the sea; on the West by an imaginary line that extends to Buttonwood Avenue, Brazilita Street, Acacia Street, Pinewood Drive, Safron Street, Sequoia Street, an Unnamed Road, North Alexandria Boulevard, East Alexandria Boulevard and its terminus, an imaginary line that extends to Freeman Smith Subdivision Road and Saint Michael Road.

#### 07 MARATHON

Bounded on the North by Park Gate Road; on the East by Village Road, Bernard Road, Hill Side Park Road and Jean Street; on the South by Prince Charles Drive, Saint Michael Road, and Soldier Road; and on the West by Lady Slipper Avenue to its terminus, an imaginary line that extends to New Covenant Close, East West Highway, Robinson Road, Claridge Road, Balfour Avenue, Pinedale Street, Wulff Road, Kemp Road, Kingston Street, Elizabeth Street, Barbara Street, Edward Street and an imaginary line that extends to Park Gate Road.

#### 08 SAINT THOMAS MOORE

Bounded on the North by the sea; on the East by Armstrong Street, Shirley Street, Highland Terrace to its terminus, an imaginary line that extends to the terminus of Perth Street, an imaginary line that extends to Village Road, the prolongation of Greenwood Road, Park Gate, an imaginary line that extends to Edward Street, Barbara Street, Elizabeth Street, Kingston Street, Kemp Road; on the South by Wulff Road; on the West by Mount Rose Avenue, Wilton Street, Mount Royal Avenue, Fifth Terrace, Collins Wall, an imaginary line that extends to Shirley Street and Deveaux Street.

#### 09 FARM ROAD AND CENTERVILLE

Bounded on the North by the Sea; on the East by Deveaux Street, Dowdeswell Street, School Lane, Shirley Street to the continuation of Collins Wall, an imaginary line that extends to Fifth Terrace, Mount Royal Avenue, Wilton Street, Mount Rose Avenue; on the South by Wulff Road, Collins Avenue, Plantol Street, East Street; and on the West by Market Street, Lewis Street and East Street.

#### 10 ENGLERSTON

Bounded on the North by Plantol Street; on the East by Collins Avenue, Wulff Road, Pinedale Street, Balfour Avenue and Claridge Road, Robinson Road, East West Highway, New Covenant Close and Lady Slipper Avenue; on the South by Frangipani Avenue, Chenille Avenue, and Marrow Lane, on the West by East Street.

#### 11 GARDEN HILLS

Bounded on the North by Tonique Williams Darling Highway, Yellow Elder Way, Graham Drive; on the East by Blue Hill Road, Orange Blossom Avenue, Poppy Avenue, East Street, Marrow Lane, Chenille Avenue, Frangipani Avenue, Lady Slipper Avenue, Soldier Road and Emmanuel Drive; on the South by Malcolm Road, Blue Hill Road, and Carmichael; on the West by Shrimp Road, Adderley Terrace, Canterbury Road, to an imaginary line that extends to Maes Court, Hamster Road, Faith Avenue, Fire Trail Road to an imaginary line that extends to Knowles Drive.

#### 12 KENNEDY

Bounded on the North by Malcolm Road, Kennedy Subdivision Road and Soldier Road and St Michael Road; on the East by Freeman Smith Subdivision Road, to an imaginary line that extends to East Alexandria Boulevard; on the South by North Alexandria Boulevard, Bedford Avenue, Windsor Place Road, Jumbay Street, Willow Tree Avenue, Wise Men Avenue, Bay Geranium Avenue, Jacaranda Street, Thatch Palm Avenue and Sappodilla Boulevard; and on the West by East Street.

#### 13 SOUTH BEACH

Bounded on the North by Cowpen Road, Zion Boulevard, Bamboo Boulevard; on the East by Poinciana Avenue, Pinecrest Drive, Brazilita Street and an Unnamed Road; on the South by the Sea; on the West by an imaginary line that extends to Marshall Road.

#### 14 BAIN AND GRANTS TOWN

Bounded on the North by the Sea, (Marlborough Street, Woods Rodgers Walk); on the East by East Street, Lewis Street, Market Street, Wulff Road, Blue Hill Road; on the South by an imaginary line that extends from Cordeaux Avenue to Moss Road; on the West by Thompson Boulevard, Nassau Street, Cambridge Street and Augusta Street.

#### 15 ST. CECLIA

Bounded on the North by Wulff Road; on the East by East Street; on the South by Poppy Avenue, Orange Blossom Avenue to an imaginary line that extends to Blue Hill Road; on the West by Blue Hill Road.

#### 16 GOLDEN GATES

Bounded on the North by Carmichael Road, Blue Hill Road, Malcolm Road, Emmanuel Drive and Soldier Road; on the East by Kennedy Subdivision Road; on the South by Malcolm Road, Sisal Road East, Sisal Road West, Blue Hill Road and St. Vincent Road; on the West by Shad Street, Mermaid Boulevard, Saxon Street, Golden Gates Straight Court, Cedar Way, Tamarind Way West, Acadian Way and Antigua Street.

#### 17 BAMBOO TOWN

Bounded on the North by Sisal Road West, Sisal Road East and Malcolm Road; on the East by East Street, Sappodilla Boulevard, and Thatch Palm Avenue; on the South by Bamboo Boulevard, Zion Boulevard and Cowpen Road; on the West by Faith Avenue, St. Vincent Road and Blue Hill Road.

#### 18 PINEWOOD

Bounded on the North by Jacaranda Street, Bay Geranium Avenue, Wise Men Avenue, Jumbay Street, Windsor Place Road, Bedford Avenue; on the East by Alexandria Boulevard, Sequoia Street, Saffron Street, Pinewood Drive and Acacia Street; on the South by Brazilita Street, Pigeon Plum Street and Pinecrest Drive; on the West by Poinciana Avenue, Bamboo Boulevard, Thatch Palm Avenue.

#### 19 BLUE HILLS

Bounded on the North by John F Kennedy Drive, Theodora Lane and Tonique Williams Darling Highway; on the East by Knowles Drive to an imaginary line that extends to Allen Close, Fire Trail Road, Faith Avenue, Hamster Road, Maes Court, to an imaginary line that extends to Canterbury Road, Adderley Terrace, Shrimp Road; on the South by Carmichael Road; on the West by Gladstone Road.

#### 20 CARMICHEAL

Bounded on the North by Carmichael Road; on the East by Antigua Street, an imaginary line that extends to Mermaid Boulevard West, Tamarind Way West, Cedar Way, Golden Gates Straight Court, Saxon Street, Shad Street, St. Vincent Road, and Faith Avenue; on the South by Cowpen Road; on the West by to an imaginary line that extends to Montgomery Avenue, Great Britain Street and Bahamas Boulevard.

#### 21 GOLDEN ISLES

Bounded on the North by Carmichael Road; on the East by Bahamas Boulevard, Great Britain Street, Montgomery Avenue and an imaginary line that extends to Cowpen Road, Marshall Road and to an imaginary line that extends to the Sea; on the South by the Sea; on the West by an imaginary line that extends to Coral Boulevard East and Coral Harbour Road.

#### **22 FORT CHARLOTTE**

Bounded on the North by the Sea; on the East by an imaginary line that extends to Augusta Street, Cambridge Street, Nassau Street, Thompson Boulevard; on the Southwest by Hawthorne Road; on the West by Farrington Road, Tedder Close (Sunrise Paradise property) to its terminus, an imaginary line that extends to an Unnamed Road, Churchill Avenue, Constitution Drive, an imaginary line that extends to Watch Tower Bible Society eastern boundary wall, an imaginary line that extends to Ferguson Road, West Bay Street to an imaginary line that extends to the sea. (Including Arawak Cay, Long Cay, Silver Cay and all cays up to North Cay)

#### 23 MT. MORIAH

Bounded on the North by John F Kennedy Drive, Thompson Boulevard and an imaginary line that extends from Moss Street to Blue Road; on the East by Blue Hill Road; on the South by Graham Drive, Yellow Elder Way, Tonique Williams Darling Highway; on the West by Christie Avenue, McKinney Avenue, Anson Road, Eneas Avenue, Lancaster Road and Christie Avenue.

#### 24 CLIFTON

Bounded on the North by the Sea; on the East by an imaginary line that extends to West Bay Street, an Unnamed Road, Westridge Drive, Atlantic Drive, an Unnamed Road, John F Kennedy Drive, International Airport Road, Coral Harbour Road Adelaide Road, Carmichael Road and Coral Harbour Road; on the South by the Sea; on the West by the Sea (Clifton Bluff, Lyford Cay).

#### 25 KILLARNEY

Bounded on the North by the Sea; on the East by an imaginary line that extends to West Bay Street, Ferguson Road, an imaginary line that extends to Watch Tower Bible Society eastern boundary wall, Constitution Drive, Church Hill Avenue, an Unnamed Road, an imaginary line that extends to Tedder Close (Sunrise Paradise property), Farrington Road, Hawthorne Road, Thompson Boulevard, John F. Kennedy Drive, Christie Avenue, Lancaster Road, Eneas Avenue, Anson Road, McKinney Avenue, Christie Avenue, Tonique Williams Darling Highway, Theodora Lane, John F. Kennedy Drive, Gladstone Road; on the South by Carmichael Road; on the West by Coral Harbour Road, International Airport Road, John F. Kennedy Drive, an Unnamed Road, Atlantic Drive, Westridge Drive, West Bay Street and an imaginary line that extends to the Sea.

#### **GRAND BAHAMA**

#### 26 WEST END

Bounded on the North by the Sea; on the East by an imaginary line that extends southwardly to a stone wall immediately west of the Zion Baptist Church in Jones Town and continuing along this stone wall, Queen Elizabeth Highway, Wood Dove Road and an imaginary line that extends from Wood Dove Road to the Sea; on the South and West by the Sea.

#### 27 EIGHT MILE ROCK

Bounded on the North by the Sea; on the East by Hawksbill Creek, an imaginary line that extends eastwardly to Regent Street, Regent Street, Churchill Drive, Bond Street, Royal Scot Drive, Queens Boulevard, Queens Way, Devon Court, Queens Cove Drive, Grand Bahamian Way, Queens Highway, West Sunrise Highway and an imaginary line that forms the western boundary of Bahamia Subdivision and the eastern boundary of the Hunters Settlement and extending out to the sea; on the South by the Sea; and on the West by an imaginary line that extends from the sea northwardly to Wood Dove Road, Wood Dove Road, Queen Elizabeth Highway, a stone wall immediately west of the Zion Baptist Church and continuing by an imaginary line out to the sea.

#### 28 PINERIDGE

Bounded on the North by the Sea; on the East by an unnamed road extending southwardly from the sea to Queens Highway, Queens Highway, Balao Road, East Settlers Way and Coral Road; on the South by Ponce De Leon Drive, Adventurers Way, John Wentworth Avenue, Cadwallader Jones Drive, Santa Maria Avenue, John Maxwell Street and Queens Highway; and on the West by Hawksbill Creek, Queens Cove Drive, Devon Court, Queens Way, Queens Boulevard, Royal Scot Drive, Bond Street, Churchill Drive, and Regent Street.

#### 29 LUCAYA

Bounded on the North by Queens Highway, John Maxwell Street, Santa Maria Avenue, Cadwallader Jones Drive, John Wentworth Avenue, Adventurers Way and Ponce De Leon Drive; on the East by Coral Road, Royal Palm Way and Sea Horse Lane; on the South by the Sea; and on the West by an imaginary line that extends from the sea and forms the western boundary of Bahamia Subdivision and the eastern boundary of the Hunters Settlement, West Sunrise Highway and Grand Bahamian Way.

#### 30 MARCO CITY

Bounded on the North by Adventurers Way, Ponce De Leon Drive, Coral Road, East Settlers Way, Balao Road, Grand Bahama Highway, an unnamed road that extends southwardly from the sea and the Sea; on the East by an imaginary line that extends from the sea to Churchill Drive and Churchill Drive; on the South by East Sunrise Highway; and on the West by East Beach Drive, Poinciana Drive and Frobisher Drive.

#### 31 HIGH ROCK

Bounded on the North by East Sunrise Highway, Churchill Drive and the Sea; on the East and South by the Sea; and on the West by Sea Horse Lane, Royal Palm Way and Coral Road; including Sweetings Cay and all adjacent cays east and southeast of Grand Bahama mainland.

#### **ABACO**

#### 32 NORTH ABACO

Including all settlements of North Abaco as far south as Murphy Town and Dundas Town; and including all that area of Marsh Harbour bounded on the South by Harbour Road, Bay Street, Crockett Drive, Forest Drive and an imaginary line that forms the northwestern boundary of Government Subdivision and extends out to the western coast of Abaco; also including all islands and cays situated northwestwardly and northeastwardly of Great Abaco and Little Abaco from Walkers Cay to Hog Cay to Spanish Cay, Ambergris Cay to Green Turtle Cay and as far south as Whale Cay and including Little Jerry Cay and all Cays within two miles of the southern shores of the island.

#### 33 SOUTH ABACO

Including all that area of Marsh Harbour bounded on the North by an imaginary line that extends from the west coast of Abaco and forms the northwestern boundary of Government Subdivision, Crockett Drive, Bay Street and Harbour Road; including all settlements south of Marsh Harbour and as far south as Sandy Point and Hole in the Wall; also including all islands and cays situated eastwardly and westwardly of Abaco from Guana Cay to Elbow Cay, Lynard Cay and all islands and cays west of Great Abaco including Moores Island and Gorda Cay.

#### **ANDROS**

#### 34 NORTH ANDROS & BERRY ISLANDS

Including the following settlements of North Andros: Red Bays, Morgans Bluff, Lowe Sound, Nicholls Town, Conch Sound, Johnson Hill, San Andros, Mastic Point, Owens Town and Stafford Creek, Blanket Sound, Staniard Creek, Love Hill.

Including the Berry Islands and the Joutler Cays.

#### 35 SOUTH ANDROS

Including Blanket Sound, Staniard Creek, Love Hill, Small Hope Bay, Calabash Bay, Coakley Town/Fresh Creek, Andros Town, Bowen Sound, Man-O-War Sound, Cargill Creek, Behring Point, Wood Cay and Mangrove Cay, Driggs Hill, Long Bay Cays, Congo Town, Motion Town, Duncombe Coppice, High Rock, The Bluff, Ferguson, Duncan Point, Kemps Bay Complex,

Smith Hill, Ash Town, Kemps Bay, Black Point, Deep Creek, Pure Gold, Little Creek, Pleasant Bay and Mars Bay, and all settlements in between and up to Coakley Point. Including Cay Sal Bank and all cays south and west of Andros.

#### **ACKLINS**

#### 36 ACKLINS

Including all the settlements of Acklins Island.

#### **BIMINI**

#### 37 BIMINI

Including Bimini Island, Cat Cay and Ocean Cay.

#### **CAT ISLAND**

#### 38 CAT ISLAND

Including all settlements of Cat Island.

#### 39 CROOKED ISLAND

Including all the settlements of Crooked Island and Long Cay.

#### **ELEUTHERA**

#### 40 NORTH ELEUTHERA

Including all settlements of North Eleuthera which lie north of an imaginary line which runs from the eastern coast of Eleuthera, west along the southern boundary of Governor's Harbour Airstrip, western coast of Eleuthera; including all islands and cays situated and being within nine (9) miles eastward, northward and westward of the Governor's Harbour Airstrip, including Spanish Wells, Harbour Island and Current Island.

#### 41 SOUTH ELEUTHERA

Including all settlements of Eleuthera which lie south of an imaginary line which runs from the eastern coast of Eleuthera along the southern boundary of Governor's Harbour Airstrip continuing westwardly to the western coast of Eleuthera.; including all islands and cays southwards, eastwards and westwards of the Governor's Harbour Airstrip.

#### **EXUMA**

#### 42 EXUMA & CAYS

Including the islands of Great and Little Exuma, the Exuma Cays and the Ragged Island Chain.

#### **INAGUA**

#### 43 INAGUA

Including all of the island of Inagua.

#### **LONG ISLAND**

#### 44 LONG ISLAND

Including all of the settlements in Long Island from Seymours in the north to South Point in the south.

#### **MAYAGUANA**

#### 45 MAYAGUANA

Including all of the settlements of Mayaguana.

#### **SAN SALVADOR**

#### 46 SAN SALVADOR & RUM CAY

Including all of San Salvador and Rum Cay.

NB: The boundary descriptions in this report are not all encompassing and have been summarized for census purposes. Detailed descriptions can be provided upon request.

## **APPENDIX IV**

## **2010 CENSUS OF POPULATION AND HOUSING**



### **AREA MANAGERS AND SUPERVISORS**

#### **APPENDIX IV**

#### 2010 CENSUS OF POPULATION AND HOUSING

#### **AREA MANAGERS**

#### **Area Managers (All Bahamas):**

Brendalee Adderley, Evangeline Bowleg, Tonya Butler, Hugh Chase, Cheryl Darville, Carmen Dawkins, Leslie Deveaux, Nerissa Gibson, Insa Frith, Carmen Gomez, Subrenna Higgs, Isadell Howells, Janice Knowles, Azella Major, Janice Miller, Terah Newbold, Geraldine Pinder, Nicole Pinder, Kijana Rolle, Kim Rolle, Kendra Russell, Violet Stubbs, Clarice Turnquest, Sherilyn Wallace, Carolyn Williams, Leona Wilson, Cypreanna Winters.

#### **SUPERVISORS**

#### **Supervisors by Supervisory District (All Bahamas)**

#### **New Providence**

Yamacraw Carolyn Barr, Robin Brennen, Denise Ferguson,

Bernadette Saunders, Sharon Strachan

**Elizabeth** Michael Bain, Kenneth Gibson, Juliette Hutchinson, Gayle Moncur,

Patrice Munroe, Doretha Robins, Arthur Taylor,

St. Annes Hilbert Collie, Ivy Curry, Deborah Lewis, Judy Mcfall,

Kendra Samuels

**Fox Hill** Chester Benjamin, Angelique Davis, William Pratt, Christine Rolle,

Kaylinda Ward, Shanell Williams

Montague Randy Carey, Shawanda Culmer, Ann Edwards, Charlene Marshall,

Alexander Roberts, Dolly Thompson, Jan Thompson

Seabreeze Patrice Cooper, Athena Seymour, Latoya Johnson, Sharon Smith,

Rochelle Stuart, Yvonne Taylor

Marathon Earlene Bastian, Angela Johnson, Tessa Nottage, Bettyann Stubbs

Jennifer Sweeting

**St. Thomas Moore** Novia Carter, Christina Brown, Dereck Edwards, Tamara Lopez

Kolamae Pedican

Farm Road

and Centreville Arlene Cartwright, Jacklyn Conyers, Ella Lewis,

Lavaughn Sands, Glenelle Scantlebury, Geta Williams

**Englerston** Jamal Barr, Shonell Knowles, Rosalie McKenzie, Deborah Rolle,

Anasaysha Thompson, Carol Watson

Garden Hills Charmaine Bethell, Fercena Burrows, Sean Cunningham, Sharada Humes,

Rosetta Walker, Sharon Winder

**Kennedy** Paula Adderley, Deborah Bethel, Tamika Bodie, Tia Hinsey

**South Beach** Bloneva Adderley, Erica Francis, Wellington Smith, Kristan Stubbs,

Bettina Turner

**Bain and** Tonia Colebrooke, Patrice Fernander, Sophia Hunter, Donna Lightbourne,

**Grants Town** Willamae Stuart

St. Cecelia Charles Albury, Stephanie Armbrister, Peter Carey, Delena Gittens

Coralee Ferguson,

Golden Gates Vincent Colby, Bricemae Gibson, Corrine Lewis, Sandra Sweeting

**Bamboo Town** Lakeisha Bain, Doreta Johnson, Theresa Major, Verinique Joseph,

Sheena Saunders

Pinewood Alvin Collie Sr., Eunice Smith, Rochelle Walker, Marvin Williams

Blue Hills Brenda Bain, Jasmine Bodie, Antoinette Glinton, Chandra Newry,

Anthony Roberts, Telsine Sands, Lavon Smith

Carmichael Sharene Gaitor, Dencil Kerr, Adelma Penn, Wendy Russell

Golden Isles Catherine Brennen, Pauline Cox, Marina Johnson, Keith Lloyd,

Deborah Smith, Kenneth Storr, Maedawn Rahming, Dale Thompson

**Ft. Charlottte** Francis Bethell, Nanika Brathwaite, Clarence Carey, Ida Moxey, Helena Rolle

Mount Moriah Natoki Beckford, Shane Brennen, Erolee Conliffe, Camille Deleveaux,

Daphane Russell

**Clifton** Antona Curry, Agatha Marcelle, Jennifer Miller, Tammy Rahming,

Laverne Thompson, Julie Campbell, Cindy Stuart, Cynthia Wilson

**Killarney** Patricia Francis, Andrea Fountain, Deborah Hanna, Vanrea Heastie,

Marcian Mortimer, Betty Roberts, Carolyn M.Roberts, Deon Stewart

**Grand Bahama** 

West End Hezekiah Dean, Judy Williams, Mary Russell

**Eight Mile Rock**; Debra Greene, Julita Ingraham, Ethyln Meadows, Denise L. Pinder,

Deana Williamson

**Pineridge** Kermit Feaster, Jane Williams, Tamara Parker, Sherill Stewart,

Louis Thurston, Deidra Stewart-Woods

**Lucaya** Pamela Culmer, Beverly Curtis, Claire McIntosh, Carmetta Parker,

Denise Pinder, Arlene Sands, Benjamin Sands, Shelia Scavella,

Yvette Thompson,

Marco City Adrianna Gordon, Bonnie Mary, Rochelle Minnis,

Sylvia Smith, Michelle Wallace,

**High Rock** Carnard Bethel, Maralyn Burrows, Gwendolyn Lewis, Netterkate Olurin,

Eudell Roberts, Annie Rolle, Jacqueline Russell, Reno Smith,

Victoria Wright,

#### **Family Islands**

North Abaco Yolanda Curry, Myrtis Russell, Sabrina Russell, Kendra Smith

**South Abaco** Patricia Adderley, Valarie Dean, Charlamae Fernander, Cheri Rolle-Josue,

Beatrice Moxey, Veronica Nairn, Enid White, Barbara Williams

North Andros Paulette Smith, Mary Wallace

**South Andros** Arnika McIntosh-Smith

**Acklins** Arnette Chislom

**Berry Islands** Cleveland Ramsey

**Biminis** Juliette Dean, Joel Rolle

Cat Island Iva Strachan

**Crooked Island** Edith Bain

North Eleuthera Pamela Gibson, Muriel Johnson, Shanna Johnson

**South Eleuthera** Shirlene Knowles

Exuma and

Ragged Island Ethelee Hart, Eulamae Morley, Rosemary Pintard-Bowe, Lewisa Pratt

**Harbour Island** Martin Grant

**Inagu**a Janice McKinney

**Long Island** Aspasia Fox, Deirdre Fox

San Salvador

and Rum Cay Eloise Whyms

**Spanish Wells** Janet Higgs