



ACKNOWLEDGEMENTS

The Department of Statistics extends sincere, heartfelt gratitude to the many individuals and organizations that assisted and contributed significantly to the success of this census. The generous support and efforts of the following persons, committees and organizations were vital to the planning, execution and successful completion of the Census exercise.

Many thanks to the members of the Census Advisory Committee who gave of their knowledge and collaborated with the staff of the Department of Statistics in the preparation, organization and taking of the Census. Those committee members were: –

Mrs. Kelsie Dorsett - Director of Statistics, Census Coordinator Mrs. Leona Wilson - Deputy Director of Statistics, Census IT Consultant Ms. Nerissa Gibson - Assistant Director, Statistics Mrs. Clara Lowe – Assistant Director, Statistics, Census Officer Northern Region Ms. Coralee Mackey - Senior Statistician, Statistics, Chief Census Officer Mrs. Kim Saunders - Statistician I, Statistics, Census Officer Family Islands Mr. Simon Wilson - Director, Economic & Planning Unit, Ministry of Finance Mrs. Carmen Gomez - Under Secretary, Ministry of Culture Ms. Mellany Zonicle - Director of Social Services Ms. Iris Adderley - Consultant, Disability Affairs Mr. Revis Rolle - Family Island Administrator, Department of Lands & Local Government Mr. Dwayne Miller - Bahamas National Geographic Information System Mr. William Fielding - Planning Department, College of the Bahamas Bishop Dr. John N. Humes - Bahamas Christian Council Mr. Stephen Miller - Bahamas Public Services Union Mr. Samuel Moss – Deputy Director Immigration Mr. Marcellus Taylor - Director of Planning & Research, Ministry of Education Captain Stephen Russell – National Emergency Management Agency (NEMA) Sgt. Chaswell Hanna - The Royal Bahamas Police Force

Sub-Census Advisory Committee

Mrs. Theressa Moxey-Ingraham – Executive Director, Sojourner-Douglas College Mr. Stephen Plakaris – Success Training College Ms. Raquel Bethel – Bahamas Technical and Vocational Institute Ms. Beverley Saunders – Director of Training, Atlantis

We extend our sincere appreciation to the following organizations which assisted with sensitizing the public to the Census: - The Bahamas Information Service (BIS), The Counsellors Ltd., The Nassau Guardian, The Tribune, The Bahama Journal, The Punch, The Freeport News, ZNS Radio and TV, 100 Jamz, More FM, Love 97, Cool 96, Island FM, Star, ZNS television, Cable T.V. and Quality Business Centre (QBC).

We also appreciate the efforts made by Government Printers and Swaby Printers in the design and printing of the Census posters. Likewise, special acknowledgement is made of the Alpha Kappa Alpha Sorority and in particular Asheka Culmer who also designed and produced leaflets and posters. Some of these items were printed in Creole and for that we thank Daniel Wolmy for the translation.

We express our gratitude to Ben Jarnutowski and the staff of Clearview Printing for their professionalism in the production of the questionnaires and ensuring their timely delivery.

We are indebted to BTC, specifically Marlon Johnson, for the donation of phone cards which enabled field workers throughout the country to communicate with their supervisors and the head office.

Special mention and thanks must be given to the managers of The Town Center Mall, the Mall at Marathon, City Markets Food Store, Super Value and other such stores throughout the country for allowing census posters to be displayed on their premises. We also wish to thank The Bahamas Christian Council and various religious denominations which promoted the Census within their services.

We commend our Family Island Administrators and District Superintendents for their untiring efforts and assistance to the census exercise. We wish to also commend the Area Managers and Supervisors for their generous support and commitment to getting the job done. (See Appendices for the names of area managers and supervisors).

We especially want to thank the twelve hundred (1200) enumerators and interpreters for completing the most difficult aspect of the census, the field work.

A sincere thank you to the Ministry of Education, Youth and Sports, The Bahamas Red Cross and East Street Gospel Chapel for the use of their schools, premises and facilities as training centers and field offices during the census exercise. Likewise, we take this opportunity to thank all heads of government agencies who released their staff to attend the training sessions.

To former Attorney General Claire Hepburn and Mr. Don Cornish, Administrator, Grand Bahama, who presided over the swearing in of enumerators, Rev. Patrick Paul, the then President of The Bahamas Christian Council, Superintendent Wayne Miller of the Royal Bahamas Police Force and the then Minister of State for Finance, Zhivargo Laing and Minister Kenneth Russell, who graciously addressed the fieldworkers, and all others who took part in the Swearing In Ceremony, many thanks.

Gratefully, we acknowledge the assistance of Mrs. Insa Frith, Yvette Thompson and the GIS team in the GIS Unit for providing digital maps for the census field work.

Special acknowledgements and thanks must be given to Ms. Lynn Williams and her team in the Data Processing Section, including Melissha Ellis, who successfully and expeditiously managed all aspects of the data processing of the census. We also, take this opportunity to express our gratitude and appreciation to our Deputy Director Mrs. Leona Wilson for assisting the data processing team in expediting this process. Likewise, we express thanks to our Accounting team headed by Deborah Bridgewater who relentlessly worked at ensuring that all our financial needs and payments were expedited in a timely manner.

At the international and regional level, special thanks to Mr. John Mensah, Chairman of the Regional Census Coordinating Committee, Dr. Philomen Harrison and the CARICOM team for their overwhelming support in preparation for the 2010 Census Round. Additionally, special thanks is extended to the International organizations such as United Nations Population Fund (UNFPA), International Development Bank (IDB), the Ninth European Development Fund and United Nations Statistics Division (UNSD) for their assistance in funding several census-related workshops. We especially thank Paul Cheung, Director, United Nations Statistics Division and his assistant, Yacob Zewoldi for spending three days in the country promoting the Census by appearing on television and radio programmes, making presentations at Civic clubs and schools. Likewise, we convey our deepest

gratitude to Philemon Harrison and several of the Directors of Statistical Offices in the Caribbean for accompanying Mr. Cheung and Zewoldi and contributing greatly to the promotional exercise. These directors were Sonia Jackson (Jamaica), Iwan Sno (Suriname), Edwin St. Catherine (St. Lucia) and Dave Clement (Trinidad).

To the Bahamian Public, without whose assistance and co-operation, the taking of the census could not have succeeded and all others who have participated in or contributed to the Census program, we extend our sincere thanks and gratitude.

Finally, our sincere gratitude and appreciation to the many staff members of the Department of Statistics who participated in the Census exercise; special mention must be given to the staff of the Census Office and in particular the staff of Census Stores headed by Mrs. Lillian Newbold who had the awesome task of documenting and controlling the flow of the census questionnaires, and others who participated in the field work, coding and editing.

Kelsie Dorsett Census Coordinator /Director Coralee Mackey Chief Census Officer Clara Lowe Census Officer, Northern Region Kim Saunders Census Officer, Family Island

August 2012

TABLE OF CONTENTS

	Acknowledgements	i - iv
	Table of Contents	v - vi
	Key Demographic and Social Indicators, Acklins	1
	Tables	2 - 4
	Appendices	42 - 1
TABLE NO.		
1101	Trend Tables	
1.0	Total Population By Island And Sex For Census Years, 1901-2010	2-3
1.1	Percent Distribution Of Total Population By Island For Census Years, 1953-2010	4
1.2	Total Population By Age And Sex For Census Years, 1931-2010	5
1.3	Percent Distribution of Total Population By Age And Sex For Census Years, 1953-2010	6
1.4	Sex Ratio By Island For Census Years, 1953-2010.	7
1.5	Sex Ratio By 5 Year Age-Groups For Census Years, 1953-2010	8
1.6	Land Area And Density of Population By Island, Census Years 1901-2010	9 - 1
1.7	Population Trends For Census Years: 1838-2010	11
	2010 Census Tables	
2.0	Total Population By Sex, Island And Number of Households	12 – 2
3.0	2010 Census Building And Housing Stock	14 – 1
4.4	Total Population By Sex And Age In Years Last Birthday, Acklins	16 –
5.0	Total Population By Sex, Age-Group And Marital Status, Acklins	18
6.0	Population 15 Years And Over By Sex, Age-Group And Union Status, Acklins	19
7.0	Total Population By Sex, Age-Group And Religion, Acklins	20 – 2
8.0	Total Population By Sex, Age-Group And Racial Group, Acklins	22
9.0	Total Population By Sex, Age-Group And Country of Citizenship, Acklins	23 – 2
10.0	Population 3 Years And Over by Sex, Age-Group, And School Attendance, Acklins	25
11.0	Population 15 Years And Over By Sex, Age-Group, And Educational Attainment, Acklins	26

TABLE OF CONTENTS

TABLE NO.		PAGE NO.
12.0	Population 15 Years And Over Not Attending School By Sex, Age-Group,	
	And Educational Attainment, Acklins	27
13.0	Population 15 Years And Over By Sex, Age-Group And Highest Educational	
	Qualification/Examination, Acklins	28 - 29
14.0	Total And Percentage Distribution of Population 3 Years And Over By Sex,	
	Age-Group And Internet Access Status, Acklins	30 - 31
15.0	Population 3 Years And Over By Sex And Age-Group, With Internet Access And	
	Where Internet is Accessed, Acklins	32
16.0	Total Population By Island, Sex And Type Of Health Insurance	33 - 34
17.0	Private Dwellings By Island And Type of Tenure	35
18.0	Private Dwellings By Household Size And Number of Bedrooms, Acklins	36
19.0	Private Dwellings By Sex And Age-Group of Head And Household Size, Acklins	37 - 38
20.0	Private Dwellings By Sex of Head, Household Size And Total Annual	
	Household Income, Acklins	39 - 40
21.0	Private Dwellings By Type and Use of Toilet Facilities And Main Source	
	Of Water Supply, Acklins	41

Appendices

Ι	Census Documents	
	1. Record of Visits	42 - 45
	2. Census Questionnaire.	46 - 63

TABLE OF CONTENTS

		NO.
	3. Supplementary Questionnaire	64 – 71
	4. Institutional Questionnaire	72 – 78
	5. Vacant Questionnaire	79 - 81
II	Concepts and Definitions	82 - 91
III	Boundary Description for Supervisory Districts	92 - 101
IV	List of Area Managers and Supervisors Appendices	102 - 105

PAGE

ACKLINS

Acklins is a quiet island, with few people, and vast spaces of superb bonefish habitat. This island is highly regarded as one of the most exciting fishing destinations in The Bahamas boasting, bone fishing, in-shore fishing and deep-sea fishing.

		ACKLINS
INDICATORS Bud Rock Conclude Island	2000	2010
Population		
Total Landrait Puter Control Mass Town	428	565
Male Turtle Sound Church Grove	227	320
Female Cobboget Hill	201	245
Total and Percent Distribution of Population	Bronens	hesters
Under 15 Years No:	141 Lovely	Pineta163
% The G	ing Through 32.94	28.85
15-64 Years No: Tous Cay	221-	325
% The Bight Of Ac	51.64 Snug	
65+ Years No: Windsor Part	66	68 Point
%	15.42 ^{Masons Bay}	12.04
Sex Ratio	112.94	Ab130.61, Bay
Median Age	Spring Public	Acklins Island 30.7
Dependency Ratios	ACTIVITIES A	Mayaguana Passage
Young	63.8	50.2
Old	29.9	20.9
Total	93.7	71.1
Population Density		
Area (square miles) Sulton Pater	192	192
Population Density per sq. mile	2.2	2.9
Households		
Total Number of Households	142	209
Average Household Size	3.0	2.7

KEY DEMOGRAPHIC AND SOCIAL INDICATORS CENSUS 2000 AND 2010

<u>Please Note:</u> Age-Not Stated is not included in the calculations of the following indicators:-Percent Distribution of the Population, Median Age and Dependency Ratios.

TOTAL POPULATION BY ISLAND AND SEX FOR CENSUS YEARS: 1901 - 2010

ISLAND	POPULAT	ION 1901	POPULA	FION 1911	POPULAT	TION 1921	POPULAT	TON 1931	POPULAT	ION 1943	POPULATION 1953		POPULATION 1963	
	MALE	FEMALE	MALE	FEMALE	MALE	FEMALE	MALE	FEMALE	MALE	FEMALE	MALE	FEMALE	MALE	FEMALE
ALL BAHAMAS	25,000	28,735	24,975	30,696	23,790	29,241	27,847	31,981	32,124	36,722	39,338	45,503	63,485	66,735
NEW PROVIDENCE	5,492	7,042	5,899	7,655	5,676	7,299	8,876	10,880	13,488	15,903	21,365	24,760	38,941	41,966
GRAND BAHAMA	869	911	784	1,040	731	964	1,099	1,142	1,117	1,216	2,186	1,909	4,484	3,746
ABACO	1,568	1,746	2,234	2,229	1,912	2,081	2,105	2,128	1,697	1,764	1,656	1,751	3,531	2,959
ACKLINS	704	861	725	1,008	762	1,049	753	1,012	763	981	451	822	510	707
ANDROS	3,192	3,155	3,875	3,670	3,431	3,545	3,577	3,494	3,156	3,562	3,327	3,809	3,565	3,896
BERRY ISLANDS	210	172	279	208	148	180	95	127	196	207	183	144	158	108
BIMINI	272	291	235	270	361	277	402	354	374	351	703	627	833	825
CAT ISLAND	2,090	2,568	2,090	2,982	1,771	2,502	1,808	2,151	1,782	2,088	1,341	1,860	1,400	1,731
CROOKED ISLAND	731	866	596	945	547	934	506	823	406	672	263	573	320	466
ELEUTHERA	4,159	4,574	2,852	3,681	2,783	3,265	2,997	3,171	3,151	3,279	2,942	3,128	3,631	3,616
EXUMA & CAYS	1,373	1,713	1,406	2,059	1,600	2,130	1,677	2,097	1,777	2,007	1,153	1,766	1,609	1,831
HARBOUR ISLAND & SPANISH WELLS	844	922	761	825	721	778	629	730	671	763	721	805	892	954
INAGUA	748	705	589	754	468	469	334	333	454	436	498	501	606	634
LONG CAY	257	242	140	236	68	98	60	84	31	70	29	51	10	12
LONG ISLAND	1,610	1,952	1,765	2,394	2,023	2,636	2,085	2,430	2,199	2,365	1,689	2,066	2,037	2,139
MAYAGUANA	161	174	148	210	173	259	233	285	273	318	283	332	316	391
RAGGED ISLAND	192	173	165	188	173	193	209	215	191	226	157	163	173	198
SAN SALVADOR & RUM CAY	528	668	432	615	442	582	402	525	398	514	391	436	469	576

TOTAL POPULATION BY ISLAND AND SEX FOR CENSUS YEARS: 1901 - 2010

TABLE 1.0 (CONT'D)

ISLAND	POPULAT	TON 1970	POPULATION 1980		POPULAT	ION 1990	POPULAT	TON 2000	POPULATION 2010		
	MALE	FEMALE	MALE	FEMALE	MALE	FEMALE	MALE	FEMALE	MALE	FEMALE	
ALL BAHAMAS	83,661	85,151	101,774	107,731	124,958	130,091	147,715	155,896	170,257	181,204	
NEW PROVIDENCE	49,602	51,901	64,861	70,576	83,515	88,681	101,558	109,274	117,909	128,420	
GRAND BAHAMA	13,598	12,261	16,694	16,408	20,060	20,838	23,024	23,970	24,996	26,372	
ABACO	3,397	3,104	3,746	3,525	5,201	4,802	6,711	6,459	8,902	8,322	
ACKLINS	394	542	281	337	186	219	227	201	320	245	
ANDROS	4,311	4,534	3,981	4,326	4,109	4,068	3,780	3,906	3,769	3,721	
BERRY ISLANDS	300	143	298	211	349	279	416	293	461	346	
BIMINI	797	706	751	660	850	789	886	831	1,063	925	
CAT ISLAND	1,225	1,432	1,075	1,140	875	823	854	793	808	714	
CROOKED ISLAND	305	384	246	272	204	208	172	178	168	162	
ELEUTHERA	3,769	3,767	4,199	4,132	4,019	3,974	3,933	4,066	4,058	4,144	
EXUMA & CAYS	1,837	1,930	1,786	1,884	1,836	1,720	1,875	1,696	3,468	3,460	
HARBOUR ISLAND & SPANISH WELLS	931	1,001	1,079	1,221							
HARBOUR ISLAND					610	609	799	840	873	889	
INAGUA	554	555	462	462	518	467	476	493	465	448	
LONG CAY	12	14	19	16							
LONG ISLAND	1,895	1,966	1,641	1,763	1,503	1,446	1,533	1,459	1,535	1,559	
MAYAGUANA	249	332	220	244	145	167	129	130	143	134	
RAGGED ISLAND	103	105	82	82	52	37	44	28	44	28	
RUM CAY					26	27	45	35	52	47	
SAN SALVADOR & RUM CAY	382	474	353	472							
SAN SALVADOR					224	241	497	473	469	471	
SPANISH WELLS					676	696	756	771	754	797	

NOTE:- 1. Data for Long Cay have been added to Crooked Island for the years 1990-2010

2. Data for Harbour Island and Spanish Wells and San Salvador and Rum Cav have been disaggregated for the years 1990 - 2010

PERCENT DISTRIBUTION OF TOTAL POPULATION BY ISLAND FOR CENSUS YEARS: 1953 - 2010

TABLE 1.1					2010		
ISLAND	1953	1963	1970	1980	1990	2000	2010
ALL BAHAMAS	100.0	100.0	100.0	100.0	100.0	100.0	100.0
NEW PROVIDENCE	54.37	62.13	60.13	64.65	67.51	69.44	70.09
GRAND BAHAMA	4.83	6.32	15.32	15.80	16.03	15.48	14.62
ABACO	4.02	4.98	3.85	3.47	3.92	4.34	4.90
ACKLINS	1.50	0.93	0.56	0.30	0.16	0.14	0.16
ANDROS	8.41	5.73	5.24	3.97	3.21	2.53	2.13
BERRY ISLANDS	0.39	0.20	0.26	0.24	0.25	0.23	0.23
BIMINI	1.57	1.27	0.89	0.67	0.64	0.57	0.57
CAT ISLAND	3.77	2.40	1.57	1.06	0.67	0.54	0.43
CROOKED ISLAND	1.09	0.61	0.42	0.26	0.17	0.11	0.09
ELEUTHERA	7.13	5.59	3.70	3.98	3.13	2.63	2.33
EXUMA & CAYS	3.44	2.64	2.23	1.75	1.39	1.18	1.97
HARBOUR ISLAND & SPANISH WELLS	1.80	1.42	1.91	1.10			
HARBOUR ISLAND					0.48	0.54	0.50
INAGUA	1.18	0.95	0.66	0.44	0.39	0.32	0.26
LONG ISLAND	4.43	3.21	2.29	1.62	1.16	0.99	0.88
MAYAGUANA	0.72	0.54	0.34	0.22	0.12	0.09	0.08
RAGGED ISLAND	0.38	0.28	0.12	0.08	0.03	0.02	0.02
SAN SALVADOR & RUM CAY	0.97	0.80	0.51	0.39			
RUM CAY					0.02	0.03	0.03
SAN SALVADOR					0.18	0.32	0.27
SPANISH WELLS					0.54	0.50	0.44

NOTE:- Data for Harbour Island and Spanish Wells and San Salvador and Rum Cay have been disaggregated for the years 1990 - 2010

TOTAL POPULATION BY AGE AND SEX FOR CENSUS YEARS: 1931 - 2010

TABLE 1.2																	ALL BAHA	MAS
	193	81	19	43	19	53	19	63	19	70	19	80	19	90	20	00	201	10
AGE GROUP	MALE	FEMALE	MALE	FEMALE	MALE	FEMALE	MALE	FEMALE	MALE	FEMALE								
TOTAL	27,847	31,981	32,124	36,722	39,338	45,503	63,485	66,735	83,661	85,151	101,774	101,774	124,958	130,091	147,715	155,896	170,257	181,204
UNDER 1 YEAR	748	762	965	947	1,578	1,505			2,447	2,340			2,899	2,783	2,929	2,979	3,171	3,002
1 - 4	3,557	3,607	3,979	3,912	4,941	5,230	12,294	12,148	11,189	10,875	13,052	12,985	10,576	10,367	11,737	11,475	12,205	12,352
5-9	3,710	3,758	4,377	4,359	5,339	5,251	9,706	9,758	13,325	12,847	13,856	13,916	12,779	12,337	16,014	15,634	15,704	15,827
10 - 14	3,788	3,887	3,761	3,782	4,881	4,814	6,800	6,746	10,233	10,345	13,179	13,297	12,083	11,863	14,149	14,412	15,942	15,916
15 - 19	3,254	3,672	3,014	3,617	3,559	4,365	5,226	5,388	7,107	7,509	13,038	13,037	12,432	12,463	13,355	13,084	15,686	15,496
20 - 24	2,533	3,276	2,909	3,695	3,019	3,888	5,272	5,632	6,205	6,462	10,064	10,775	11,667	11,845	12,140	12,632	13,140	13,359
25 - 29	1,685	2,467	2,850	3,192	2,649	3,377	4,797	5,023	6,847	6,854	7,644	8,301	11,840	12,166	13,110	13,794	12,627	13,839
30 - 34	1,212	1,650	2,202	2,585	2,328	3,085	3,846	3,984	5,898	5,577	6,116	6,723	9,533	10,342	12,601	13,516	13,102	14,081
35 - 39	1,342	1,942	1,718	2,198	2,600	3,018			4,664	4,596	5,573	6,156	7,143	7,766	12,438	13,449	13,935	15,120
40 - 44	1,107	1,331	1,291	1,758	2,169	2,611	6,056	6,700	3,749	3,848	4,643	5,046	5,646	5,939	9,971	11,043	12,629	13,609
45 - 49	1,183	1,523	1,020	1,518	1,649	2,009			3,015	3,193	3,695	3,965	4,955	5,309	7,617	8,210	12,038	12,950
50- 54	946	979	958	1,343	1,184	1,672	5,010	5,323	2,852	3,023	2,927	3,299	3,904	4,350	5,749	6,229	9,025	10,241
55 - 59	839	959	922	1,068	873	1,207			2,282	2,256	2,193	2,564	3,012	3,300	4,768	5,374	6,502	7,226
60 - 64	602	667	723	880	763	1,024	2,434	3.054	1,494	1,923	2,041	2.408	2,210	2,637	3,750	4,261	4.747	5,392
65 - 69	362	488	555	635	618	867	_,	-,	1,092	1,453	1,627	2,000	1,612	2,072	2,651	3,155	3,702	4,472
70 - 74					458	628			548	852	997	1,425	1,405	1,890	1,689	2,383	2,610	3,279
75 - 79	517	792	743	1,111	293	411	1,829	2,821	332	536	560	872	865	1,269	1,039	1,576	1,545	2,110
80 - 84					119	210			216	382	258	477	461	776	714	1,205	885	1,324
85 AND OVER					60	89			166	280	169	357	246	532	430	935	550	1,152
NOT STATED	462	221	137	122	258	242	215	158			142	128	9,690	10,085	864	550	512	457

5

TABLE 1.3																				ALL BAH	IAMAS
Age		1953			1963		1970		1980			1990			2000			2010			
, igo	Total	Male	Female	Total	Male	Female															
All Ages	100.00	46.37	53.63	100.00	48.75	51.25	100.00	49.56	50.44	100.00	48.58	51.42	100.00	49.00	51.00	100.00	48.65	51.35	100.00	48.44	51.56
0 - 4	15.62	7.86	7.94	18.77	9.44	9.33	15.91	8.08	7.83	12.43	6.23	6.20	10.44	5.28	5.16	9.59	4.83	4.76	8.74	4.37	4.37
5 - 9	12.48	6.29	6.19	14.95	7.46	7.49	15.50	7.89	7.61	13.26	6.62	6.64	9.85	5.01	4.84	10.42	5.27	5.15	8.97	4.47	4.50
10 - 14	11.43	5.75	5.67	10.40	5.22	5.18	12.19	6.06	6.13	12.64	6.29	6.35	9.39	4.74	4.65	9.41	4.66	4.75	9.06	4.54	4.53
15 - 19	9.43	4.19	5.14	8.15	4.01	4.14	8.66	4.21	4.45	12.44	6.22	6.22	9.76	4.87	4.89	8.71	4.40	4.31	8.87	4.46	4.41
20 -24	8.14	3.56	4.58	8.37	4.05	4.32	7.50	3.68	3.83	9.95	4.80	5.14	9.21	4.57	4.64	8.16	4.00	4.16	7.54	3.74	3.80
25 - 29	7.10	3.12	3.98	7.54	3.68	3.86	8.12	4.06	4.06	7.61	3.65	3.96	9.41	4.64	4.77	8.86	4.32	4.54	7.53	3.59	3.94
30 - 34	6.38	2.74	3.64	6.01	2.95	3.06	6.80	3.49	3.30	6.13	2.92	3.21	7.79	3.74	4.05	8.60	4.15	4.45	7.73	3.73	4.01
35 - 39	6.62	3.06	3.56	9.08	4.65	5.15	5.49	2.76	2.72	5.60	2.66	2.94	5.84	2.80	3.04	8.53	4.10	4.43	8.27	3.96	4.30
40 - 44	5.63	2.56	3.08	5.00	4.00	0.10	4.50	2.22	2.28	4.62	2.21	2.41	4.54	2.21	2.33	6.92	3.28	3.64	7.47	3.59	3.87
45 - 49	4.31	1.94	2.37	7.94	3.85	4.09	3.68	1.79	1.89	3.66	1.77	1.89	4.02	1.94	2.08	5.21	2.51	2.70	7.11	3.43	3.68
50 - 54	3.37	1.40	1.97	7.94	3.00	4.09	3.48	1.69	1.79	2.97	1.40	1.57	3.24	1.53	1.71	3.95	1.89	2.06	5.48	2.57	2.91
55 - 59	2.45	1.03	1.42				2.69	1.35	1.34	2.12	1.05	1.22	2.47	1.18	1.29	3.34	1.57	1.77	3.91	1.85	2.06
60 - 64	2.45	0.90	1.21	4.21	1.87	2.34	2.09	0.89	1.34	1.73	0.97	1.22	1.90	0.86	1.29	2.64	1.24	1.40	2.88	1.35	1.53
65 - 69	1.75	0.30	1.02				1.51	0.65	0.86	1.16	0.78	0.95	1.44	0.63	0.81	1.91	0.87	1.40	2.33	1.05	1.33
			0.74																		
70 - 74	1.28	0.54		2 57	1.40	2.17	0.83	0.32	0.50	0.68	0.48	0.68	1.29	0.55	0.74	1.34	0.56	0.78	1.68	0.74	0.93
75 - 79	0.83	0.35	0.48	3.57	1.40	2.17	0.51	0.20	0.32	0.35	0.27	0.41	0.84	0.33	0.50	0.86	0.34	0.52	1.04	0.44	0.60
80 - 84	0.39	0.14	0.25				0.35	0.13	0.23	0.25	0.12	0.23	0.48	0.18	0.30	0.63	0.23	0.40	0.63	0.25	0.38
85 And Over	0.18	0.07	0.10				0.26	0.10	0.16	0.25	0.08	0.17	0.31	0.10	0.21	0.45	0.15	0.30	0.48	0.15	0.33
Not Stated	0.59	0.30		0.29	0.17	0.12				0.13	0.07	0.06	7.75	3.80	3.95	0.47	0.28	0.19	0.28	0.15	0.13

PERCENT DISTRIBUTION OF TOTAL POPULATION BY AGE AND SEX FOR CENSUS YEARS 1953 - 2010

SEX RATIO BY ISLAND FOR CENSUS YEARS: 1953 - 2010

TABLE 1.4

			SEX RATIO,	MALES PER 1	00 FEMALES		
SLAND	1953	1963	1970	1980	1990	2000	2010
ALL BAHAMAS	86.45	95.13	98.25	94.47	96.05	94.75	93.96
NEW PROVIDENCE	86.29	92.79	95.57	91.90	94.17	92.94	91.82
GRAND BAHAMA	114.51	119.70	110.90	101.74	96.27	96.05	94.78
ABACO	94.57	119.33	109.44	106.27	108.31	103.90	106.97
ACKLINS	54.87	72.14	72.69	83.38	84.93	112.94	130.61
ANDROS	87.35	91.50	95.08	92.02	101.01	96.77	101.29
BERRY ISLANDS	127.08	146.30	209.79	141.23	125.09	141.98	133.24
BIMINI	112.12	100.97	112.89	113.79	107.73	106.62	114.92
CAT ISLAND	72.10	80.88	85.54	94.30	106.32	107.69	113.17
CROOKED ISLAND	45.90	68.67	79.43	90.44	98.08	96.63	103.70
ELEUTHERA	94.05	100.41	100.05	101.62	101.13	96.73	97.92
XUMA & CAYS	65.29	87.88	95.18	94.80	106.74	110.55	100.23
IARBOUR ISLAND & SPANISH VELLS	89.57	93.50	93.01	88.37			
HARBOUR ISLAND					100.16	95.12	98.20
NAGUA	99.40	95.58	99.82	100.00	110.92	96.55	103.79
ONG CAY	56.86	83.33	85.71	118.75			
ONG ISLAND	81.75	95.23	96.39	93.08	103.94	105.07	98.46
MAYAGUANA	85.24	80.82	75.00	90.16	86.83	99.23	106.72
RAGGED ISLAND	96.32	87.37	98.10	100.00	140.54	157.14	157.14
SAN SALVADOR & RUM CAY	89.68	81.42	80.59	74.79			
RUM CAY					96.30	128.57	110.64
SAN SALVADOR					92.95	105.07	99.58
SPANISH WELLS					97.13	98.05	94.60

<u>NOTE:-</u> 1. Data for Long Cay have been added to Crooked Island for the years 1990-2010

2. Data for Harbour Island and Spanish Wells and San Salvador and Rum Cay have been disaggregated for the years 1990 - 2010

SEX RATIO BY 5 YEAR AGE - GROUPS FOR CENSUS YEARS: 1953 - 2010

TABLE 1.5						ALL	BAHAMAS
AGE GROUP			Sex Ratio M	ales per 100	Females		
	1953	1963	1970	1980	1990	2000	2010
TOTAL	86.45	95.13	98.25	94.47	96.05	94.75	93.69
0 - 4	96.79	101.2	103.19	100.52	102.47	101.47	100.14
5 - 9	101.68	99.47	103.72	99.57	103.58	102.43	99.22
10 - 14	101.39	100.8	98.92	99.11	101.85	98.18	100.16
15 - 19	81.53	96.99	94.65	100.01	99.75	102.07	101.23
20 - 24	77.65	93.61	96.02	93.4	98.5	96.11	98.36
25 - 29	78.44	95.5	99.9	92.09	97.32	95.04	91.24
30 - 34	75.46	96.54	105.06	90.97	92.18	93.23	93.05
35 - 39	86.15		101.48	90.53	92	92.48	92.16
40 - 44	83.07	90.39	97.43	92.01	95.07	90.29	92.8
45 - 49	82.08		94.43	93.19	93.33	92.78	92.96
50 - 54	70.81	94.12	94.34	88.72	89.75	92.29	88.13
55 - 59	72.33		101.15	85.53	91.27	88.72	89.98
60 - 64	74.51	79.70	77.69	84.73	83.8	88.01	88.04
65 - 69	71.28		75.15	81.35	77.8	84.03	82.78
70 - 74	72.93		64.32	69.96	74.34	70.88	79.6
75 - 79	71.29		61.94	64.22	68.16	65.93	73.22
80 - 84	56.67		56.54	54.09	59.41	59.25	66.84
85 AND OVER	67.42	64.84	59.29	47.34	46.24	45.99	47.74

LAND AREA AND DENSITY OF POPULATION BY ISLAND, CENSUS YEARS 1901 - 2010

TABLE 1.6	LAND	POPUL 190	-	POPUL/ 191		POPUL 192		POPUL 19		POPUL 19	ATION 43	POPUL/ 195		POPUL/ 196	-	POPUL 197	-	POPUL 198	ATION	ALL BAH	ATION
ISLAND	AREA (SQUARE MILES)	TOTAL	POP. PER SQ. MILE	TOTAL	POP. PER SQ. MILE	TOTAL	POP. PER SQ. MILE	TOTAL	POP. PER SQ. MILE	TOTAL	POP. PER SQ. MILE	TOTAL	POP. PER SQ. MILE	TOTAL	POP. PER SQ. MILE	TOTAL	POP. PER SQ. MILE	TOTAL	POP. PER SQ. MILE	TOTAL	POP PEF SQ MILE
TOTAL WITH OTHER CAYS ADDED	5,382	53,735	10.0	55,944	10.4	53,031	9.9	59,828	11.1	68,846	12.8	84,841	15.8	130,220	24.2	169,534	31.5	209,505	38.9	255,049	47.4
NEW PROVIDENCE	80	12,534	156.7	13,554	169.4	12,975	162.2	19,756	247.0	29,391	367.4	46,125	576.4	80,907	1011.3	102,005	1,257.1	135,437	1,692.9	172,196	2152.2
GRAND BAHAMA	530	1,780	3.4	1,824	3.2	1,695	3.2	2,241	4.2	2,333	4.4	4,095	7.7	8,230	15.5	25,943	49.0	33,102	62.5	40,898	77.
ABACO	649	3,314	5.1	4,463	6.9	3,993	6.2	4,233	6.5	3,461	5.3	3,407	5.2	6,490	10.0	6,507	10.0	7,271	11.2	10,003	15.
ACKLINS	192	1,565	8.2	1,733	9.0	1,811	9.4	1,765	9.2	1,744	9.1	1,273	6.6	1,217	6.3	936	4.9	618	3.2	405	2.
ANDROS	2,300	6,347	2.8	7,545	3.3	6,976	3.0	7,071	3.1	6,718	2.9	7,136	3.1	7,461	3.2	8,889	3.9	8,307	3.6	8,177	3.
BERRY ISLANDS	12	384	31.8	487	40.6	328	27.3	222	18.5	403	33.6	327	27.3	266	22.2	443	36.9	509	42.4	628	52.
BIMINI, CAY LOBOS & CAY SAL	11	563	51.2	505	45.9	638	58.0	756	68.7	725	65.9	1,330	120.9	1,658	150.7	1,533	139.4	1,411	128.3	1,639	149.
CAT ISLAND	150	4,658	31.1	5,072	33.8	4,273	28.5	3,959	36.4	3,870	25.8	3,201	21.3	3,131	20.9	2,658	17.7	2,215	14.8	1,698	11.
CROOKED ISLAND	84	1,597	19.0	1,541	18.0	1,481	17.6	1,329	15.8	1,078	12.8	836	9.9	766	9.1	689	8.2	518	6.2	412	4.
ELEUTHERA HARBOUR ISLAND & SPANISH WELLS	200	10,499	52.5	8,119	40.6	7,547	37.7	7,527	36.6	7,864	39.3	7,596	38.0	9,093	45.5	9,501	47.5	10,631	53.2	10,584	52.
EXUMA & CAYS	112	3,086	27.6	3,465	30.9	3,730	33.3	3,774	33.7	3,784	33.8	2,919	26.1	3,440	30.7	3,777	33.7	3,670	32.8	3,556	31.
NAGUA	599	1,453	6.0	1,343	2.2	937	1.6	667	1.1	890	1.5	999	1.7	1,240	2.1	1,109	1.9	924	1.5	985	1.
ONG CAY	9	499	55.4	376	41.8	166	18.4	144	16.0	101	11.2	80	8.9	22	2.4	26	2.9	35	3.9		
ONG ISLAND	230	3,562	15.5	4,159	18.1	4,659	20.3	4,515	19.6	4,564	19.8	3,755	16.3	4,176	18.2	3,869	16.8	3,404	14.8	2,949	12.
MAYAGUANA	110	335	3.0	358	3.3	432	3.9	518	4.7	591	5.4	615	5.6	707	6.4	584	5.3	464	4.2	312	2.
RAGGED ISLAND	14	365	28.1	353	25.2	366	26.1	424	30.3	417	29.8	320	22.9	371	26.5	208	14.9	164	11.7	89	6.4
SAN SALVADOR & RUM CAY	90	1,196	13.3	1,047	11.6	1,024	11.4	927	10.3	912	10.1	827	9.2	1,045	11.6	857	9.5	825	9.2	518	5.8

SQ. - SQUARE

LAND AREA AND DENSITY OF POPULATION BY ISLAND, CENSUS YEARS 1901 - 2010

TABLE 1.6 (CONT'D)	TABLE 1.6 (CONT'D) ALL BAHAMAS											
	LAND	POPUL 200	-	POPUL 201	_							
ISLAND	AREA (SQUARE MILES)	TOTAL	POP. PER SQ. MILE	TOTAL	POP. PER SQ. MILE							
TOTAL WITH OTHER CAYS ADDED	5,382	303,611	56.4	351,461	65.3							
NEW PROVIDENCE	80	210,832	2,635.4	246,329	3079.1							
GRAND BAHAMA	530	46,994	88.7	51,368	96.9							
ABACO	649	13,170	20.3	17,224	26.5							
ACKLINS	192	428	2.2	565	2.9							
ANDROS	2,300	7,686	3.3	7,490	3.3							
BERRY ISLANDS	12	709	59.1	807	67.3							
BIMINI, CAY LOBOS & CAY SAL	11	1,717	156.1	1,988	180.7							
CAT ISLAND	150	1,647	11.0	1,522	10.1							
CROOKED ISLAND	84	350	4.2	330	3.9							
ELEUTHERA HARBOUR ISLAND & SPANISH WELLS	200	11,165	55.8	11,515	57.6							
EXUMA & CAYS	112	3,571	31.9	6,928	61.9							
INAGUA	599	969	1.6	913	1.5							
LONG CAY	9		0.0		0.0							
LONG ISLAND	230	2,992	13.0	3,094	13.5							
MAYAGUANA	110	259	2.4	277	2.5							
RAGGED ISLAND	14	72	5.1	72	5.1							
SAN SALVADOR & RUM CAY	90	1,050	11.7	1,039	11.5							

TABLE 1.7											
			INTERCENS	AL INCREASE							
CENSUS YEAR AND DATE	POPULATION	ABSOLUTE INCREASE/ DECREASE	%	AVERAGE ANNUAL INCREASE/DECREASE	AVERAGE ANNUAL GROWTH						
1838	21,794	-	-	-	-						
1845	26,491	4,697	21.55	671.0	3.1						
1851	27,519	1,028	3.88	171.3	0.6						
1861	35,487	7,968	28.95	796.8	2.9						
1871	39,162	3,675	10.36	367.5	1.0						
1881	43,521	4,359	11.13	435.9	1.1						
1891	47,565	4,044	9.29	404.4	0.9						
1901 - 14th April	53,735	6,170	12.97	617.0	1.3						
1911 - 2nd April	55,944	2,209	4.11	220.9	0.4						
1921 - 24th April	53,031	-2,913	-5.21	-291.3	-0.6						
1931 - 26th April	59,828	6,797	12.82	679.7	1.2						
1943 - 25th April	68,846	9,018	15.07	751.5	1.2						
1953 - 6th December	84,841	15,995	23.23	1,599.5	2.0						
1963 - 15th November	130,220	45,379	53.49	4,537.9	4.4						
1970 - 7th April	168,812	38,592	29.64	5,513.1	3.8						
1980 - 12th May	209,505	40,693	24.11	4,069.3	2.2						
1990 - 1st May	255,049	45,544	21.74	4,554.4	2.0						
2000 - 1st May	303,611	48,562	19.04	4,856.2	1.8						
2010 - 1st May	351,461	47,850	15.8	4,785.0	1.6						

11

POPULATION TRENDS FOR CENSUS YEARS 1838 - 2010

TOTAL POPULATION BY SEX, ISLAND AND NUMBER OF HOUSEHOLDS

TABLE 2.0

TABLE 2.0 ISLAND/	TOTAL			TOTAL NUMBER OF
SUPERVISORY DISTRICT	POPULATION	MALE	FEMALE	HOUSEHOLDS
ALL BAHAMAS	351,461	170,257	181,204	102,862
NEW PROVIDENCE	246,329	117,909	128,420	70,222
YAMACRAW	7,716	3,573	4,143	2,305
ELIZABETH	13,233	7,082	6,151	3,451
ST. ANNE'S	8,741	4,286	4,455	2,484
FOX HILL	9,603	4,667	4,936	2,542
MONTAGU	9,897	4,689	5,208	3,234
SEA BREEZE	10,671	4,906	5,765	3,025
MARATHON	8,531	3,970	4,561	2,485
ST. THOMAS MOORE	10,450	5,143	5,307	3,166
FARM ROAD AND CENTREVILLE	9,967	4,868	5,099	2,989
ENGLERSTON	11,076	5,314	5,762	2,994
GARDEN HILLS	11,257	5,423	5,834	3,288
KENNEDY	9,179	4,330	4,849	2,428
SOUTH BEACH	9,744	4,483	5,261	2,624
BAIN AND GRANTS TOWN	8,743	4,264	4,479	2,493
ST. CECELIA	9,494	4,546	4,948	2,614
GOLDEN GATES	7,682	3,570	4,112	2,077
BAMBOO TOWN	10,380	4,869	5,511	2,838
PINEWOOD	8,715	3,987	4,728	2,152
BLUE HILLS	13,062	6,140	6,922	3,608
CARMICHAEL	8,489	3,968	4,521	2,243
GOLDEN ISLES	13,762	6,739	7,023	4,028
FORT CHARLOTTE	8,292	4,049	4,243	2,639
MOUNT MORIAH	8,345	3,799	4,546	2,307
CLIFTON	9,323	4,561	4,762	2,868
KILLARNEY	9,977	4,683	5,294	3,340

TOTAL POPULATION BY SEX, ISLAND AND NUMBER OF HOUSEHOLDS

TABLE 2.0 CONT'D

TABLE 2.0 CONT'D	TOTAL			TOTAL NUMBER OF
SUPERVISORY DISTRICT	POPULATION	MALE	FEMALE	HOUSEHOLDS
GRAND BAHAMA	51,368	24,996	26,372	15,140
WEST END	4,574	2,255	2,319	1,264
EIGHT MILE ROCK	9,640	4,741	4,899	2,704
PINERIDGE	8,419	4,116	4,303	2,329
LUCAYA	10,172	4,915	5,257	3,327
MARCO CITY	8,436	3,923	4,513	2,349
HIGH ROCK	10,127	5,046	5,081	3,167
ABACO	17,224	8,902	8,322	5,197
NORTH ABACO	9,578	4,870	4,708	2,681
SOUTH ABACO	7,646	4,032	3,614	2,516
ACKLINS	565	320	245	209
ANDROS	7,490	3,769	3,721	2,373
NORTH ANDROS	3898	1943	1955	1189
SOUTH ANDROS	3,592	1,826	1,766	1,184
BERRY ISLANDS	807	461	346	342
BIMINIS	1,988	1,063	925	751
CAT ISLAND	1,522	808	714	608
CROOKED ISLAND	330	168	162	124
ELEUTHERA	8,202	4,058	4,144	2,718
NORTH ELEUTHERA	3247	1633	1614	1071
SOUTH ELEUTHERA	4,955	2,425	2,530	1,647
EXUMA AND CAYS	6928	3468	3460	2028
HARBOUR ISLAND	1762	873	889	597
INAGUA	913	465	448	319
LONG ISLAND	3,094	1,535	1,559	1,119
MAYAGUANA	277	143	134	107
RAGGED ISLAND	72	44	28	26
RUM CAY	99	52	47	40
SAN SALVADOR	940	469	471	342
SPANISH WELLS	1551	754	797	600

2010 CENSUS BUILDING AND HOUSING STOCK

TABLE 3.0

ISLAND/ SUPERVISORY DISTRICT	NUMBER OF BUILDING UNITS	NUMBER OF DWELLING UNITS	NUMBER OF OCCUPIED DWELLING UNITS	NUMBER OF VACANT DWELLING UNITS
ALL BAHAMAS	96,863	126,493	102,862	23,631
NEW PROVIDENCE	57,642	79,311	70,222	9,089
YAMACRAW	1,925	2,537	2,305	232
ELIZABETH	2,123	3,859	3,451	408
ST. ANNE'S	2,365	2,801	2,484	317
FOX HILL	2,182	2,876	2,542	334
MONTAGU	2,834	3,954	3,234	720
SEA BREEZE	2,424	3,295	3,025	270
MARATHON	2,101	2,718	2,485	233
ST. THOMAS MOORE	3,215	3,532	3,166	366
FARM ROAD AND CENTREVILLE	2,837	3,277	2,989	288
ENGLERSTON	2,630	3,301	2,994	307
GARDEN HILLS	2,256	3,585	3,288	297
KENNEDY	1,819	2,691	2,428	263
SOUTH BEACH	1,992	2,920	2,624	296
BAIN AND GRANTS TOWN	2,469	2,728	2,493	235
ST. CECELIA	2,360	2,863	2,614	249
GOLDEN GATES	1,690	2,250	2,077	173
BAMBOO TOWN	2,071	3,138	2,838	300
PINEWOOD	1,818	2,290	2,152	138
BLUE HILLS	2,432	4,039	3,608	431
CARMICHAEL	1,808	2,440	2,243	197
GOLDEN ISLES	2,820	4,587	4,028	559
FORT CHARLOTTE	1,977	3,106	2,639	467
MOUNT MORIAH	1,799	2,509	2,307	202
CLIFTON	3,026	4,048	2,868	1,180
KILLARNEY	2,669	3,967	3,340	627
GRAND BAHAMA	13,697	20,337	15,140	5,197
WEST END	1,472	1,618	1,264	354
EIGHT MILE ROCK	2,774	3,354	2,704	650
PINERIDGE	2,249	2,851	2,329	522
LUCAYA	2,267	5,223	3,327	1,896
MARCO CITY	1,962	2,654	2,349	305
HIGH ROCK	2,973	4,637	3,167	1,470

2010 CENSUS BUILDING AND HOUSING STOCK

TABLE 3.0 CONT'D

ISLAND/ SUPERVISORY DISTRICT	NUMBER OF BUILDING UNITS	NUMBER OF DWELLING UNITS	NUMBER OF OCCUPIED DWELLING UNITS	NUMBER OF VACANT DWELLING UNITS
ABACO	6,786	8,113	5,197	2,916
NORTH ABACO	3,388	4,193	2,681	1,512
SOUTH ABACO	3,398	3,920	2,516	1,404
ACKLINS	416	328	209	119
ANDROS	3,482	3,280	2,373	907
NORTH ANDROS	1,614	1,525	1,189	336
SOUTH ANDROS	1,868	1,755	1,184	571
BERRY ISLANDS	645	758	342	416
BIMINIS	1,186	1,385	751	634
CAT ISLAND	608	990	608	382
CROOKED ISLAND	291	228	124	104
ELEUTHERA	4,371	4,267	2,718	1,549
NORTH ELETHUTHERA	1,571	1,693	1,071	622
SOUTH ELEUTHERA	2,800	2,574	1,647	927
EXUMA AND CAYS	2,901	2,875	2,028	847
HARBOUR ISLAND	876	966	597	369
INAGUA	443	383	319	64
LONG ISLAND	1,981	1,769	1,119	650
MAYAGUANA	180	160	107	53
RAGGED ISLAND	64	51	26	25
RUM CAY	100	83	40	43
SAN SALVADOR	523	469	342	127
SPANISH WELLS	671	740	600	140

BLE 4.4			ACKLI
		s	EX
AGE IN YEARS LAST BIRTHDAY	TOTAL	MALE	FEMALE
ALL AGES	565	320	245
0 - 4	52	28	24
UNDER ONE YEAR	10	4	6
1	17	8	9
2 3	9 8	6 6	3 2
4	8	4	4
5 - 9 YEARS	56	33	23
5	9	4	5
6 7	11 10	9 2	2 8
8	12	7	5
9	14	11	3
10 - 14 YEARS	55	40	15
10	15	9	6
11	11	9	2
12 13	11 9	7 8	4 1
13	9	8 7	2
15 - 19 YEARS	31	16	15
15	7	4	3
16	8	2	6
17	5 5	4 4	1
18 19	5 6	4 2	1 4
20 - 24 YEARS	38	19	19
20	6	2	4
21	7	5	2
22 23	8 8	3 5	5 3
23	9	4	5
25 - 29 YEARS	40	17	23
25	7	3	4
26	9	2	7
27	8	4	4
28 29	8 8	3 5	5 3
30 - 34 YEARS	41	29	12
30	8		3
31	6 6	5 3 5 9	3
32	6	5	1
33 34	12 9	9 7	3 2
35 - 39 YEARS	42	22	20
35	16	9	7
36	10	5	5
37	6	3	3
38 39	4 6	5 3 3 2	1 4
40 - 44 YEARS	43	27	16
40	7	6	1
41	8	4	4
42	6	4	2
43 44	10 12	5 8	5 4

TOTAL POPULATION BY SEX AND AGE IN YEARS LAST BIRTHDAY

TOTAL POPULATION BY SEX AND AGE IN YEARS LAST BIRTHDAY

		S	EX
AGE IN YEARS AST BIRTHDAY	TOTAL	MALE	FEMALE
45 - 49 YEARS	25	10	15
45	10	4	6
46	2	1	1
47 48	4 6	1 3	3 3
40	3	3 1	2
50 - 54 YEARS	26	15	11
50	5	1	4
51	7	5	2
52 53	3 8	2 6	1 2
54	3	1	2
55 - 59 YEARS	18	12	6
55	2	2	0
56	2	2	0
57 58	5	3 4	2
58 59	6 3	4	2 2
60 - 64 YEARS	21	15	6
60	5	2	3
61	2	2	0
62 62	1	0	1
63 64	8 5	8 3	0 2
65 - 69 YEARS	13	8	5
65	2	0	2
66	4	4	0
67 68	0 4	0 2	0 2
69	3	2	1
70 - 74 YEARS	18	8	10
70	5	4	1
71 72	5	1	4
72 73	6 0	2 0	4 0
74	2	1	1
75 - 79 YEARS	19	7	12
75	4	2	2
76 77	4 7	1 3	3 4
78	2	0	2
79	2	1	1
80 - 84 YEARS	11	3	8
80	2	0	2
81 82	2 2	1 0	1 2
83	2	1	1
84	3	1	2
85 - 89 YEARS	5	1	4
85	1	1	0
86 87	2 1	0 0	2 1
88	1	0	1
89	0	0	0
YEARS AND OVER	2	1	1
		9	

17

TABLE 5.0							ACKLINS
			N	IARITAL STATUS			
AGE GROUP AND SEX	TOTAL	NEVER MAR RIED	MARRIED	WIDOWED	DIVORCED	LEGALLY SEPAR ATED	NOT STATED
TOTAL	565	323	180	31	23	4	4
MALE FEMALE	320 245	195 128	102 78	4 27	13 10	2 2	4 0
0 - 14 YEARS	163	163	0	0	0	0	0
MALE FEMALE	101 62	101 62	0 0	0 0	0 0	0 0	0 0
15 - 34 YEARS	150	107	43	0	0	0	0
MALE FEMALE	81 69	62 45	19 24	0 0	0 0	0 0	0 0
35 - 49 YEARS	110	33	62	2	9	4	0
MALE FEMALE	59 51	18 15	34 28	1 1	4 5	2 2	0 0
50 - 64 YEARS	65	12	42	4	7	0	0
MALE FEMALE	42 23	10 2	27 15	1 3	4 3	0 0	0 0
65 - 74 YEARS	31	2	17	7	5	0	0
MALE FEMALE	16 15	0 2	11 6	1 6	4 1	0 0	0 0
75 YEARS AND OVER	37	2	15	18	2	0	0
MALE FEMALE	12 25	0 2	10 5	1 17	1 1	0 0	0 0
NOT STATED	9	4	1	0	0	0	4
MALE FEMALE	9 0	4 0	1 0	0 0	0	0 0	4 0
·, · 	Ũ	Ŭ	Ũ	Ŭ	Ŭ	Ũ	Ŭ

TOTAL POPULATION BY SEX, AGE-GROUP AND MARITAL STATUS

NOTE: "Marital Status" is the legal status of each individual in relation to the Marital Laws or Customs of The Bahamas

POPULATION 15 YEARS AND OVER BY SEX, AGE-GROUP AND UNION STATUS

TABLE 6.0					·					ACKLINS
					UNION	STATUS				
AGE-GROUP AND SEX	TOTAL	NOT IN A UNION	LEGALLY MARRIED		VISITING PARTNER	MARRIED BUT NOT IN A UNION	LEGALLY SEPARATED AND NOT IN A UNION	WIDOWED AND NOT IN A UNION	AND NOT IN	NOT STATED
TOT AL MALE FEMALE	402 219 183	79	162 90 72	36 19 17	0 0 0	15 9 6	4 2 2	31 4 27	20 12 8	4 4 0
15 - 34 YEARS	150	85	40	22	0	3	0	0	0	0
MALE	81	51	18	11	0	1	0	0	0	0
FEMALE	69	34	22	11	0	2	0	0	0	0
35 - 49 YEARS MALE FEMALE	110 59 51	27 15 12	59 33 26	8 3 5	0 0 0	3 1 2	4 2 2	2 1 1	7 4 3	0 0 0
50 - 64 YEARS	65	11	33	5	0	6	0	4	6	0
MALE	42	9	19	5	0	5	0	1	3	0
FEMALE	23	2	14	0	0	1	0	3	3	0
65 - 74 YEARS	31	1	16	1	0	1	0	7	5	0
MALE	16	0	10	0	0	1	0	1	4	0
FEMALE	15	1	6	1	0	0	0	6	1	0
75 YEARS AND OVER	37	2	13	0	0	2	0	18	2	0
MALE	12	0	9	0	0	1	0	1	1	0
FEMALE	25	2	4	0	0	1	0	17	1	0
NOT STATED	9	4	1	0	0	0	0	0	0	4
MALE	9	4	1	0	0	0	0	0	0	4
FEMALE	0	0	0	0	0	0	0	0	0	0

NOTE: "Union Status" identifies the type of relationship that a man or a woman was engaged in at the time of the census.

TOTAL POPULATION BY SEX, AGE GROUP AND RELIGION

TABLE 7.0

TABLE 7.0				·					ACKLINS
					AGE-GROUP				
RELIGION AND SEX	TOTAL	0 - 4	5 -14	15 - 24	25 - 34	35 - 44	45 - 64	65 AND OVER	NOT STATED
TOTAL	565	52	111	69	81	85	90	68	9
MALE FEMALE	320 245	28 24	73 38	35 34	46 35	49 36	52 38	28 40	9 0
ANGLICAN	19	0	3	0	3	1	8	4	0
MALE FEMALE	16 3	0 0	3 0	0 0	2 1	1 0	7 1	3 1	0 0
BAPTIST	403	41	89	57	55	52	54	53	2
MALE FEMALE	227 176	25 16	60 29	27 30	29 26	30 22	34 20	20 33	2 0
CHURCH OF GOD	20	1	1	3	3	5	6	1	0
MALE FEMALE	10 10	0 1	0 1	2 1	3 0	2 3	2 4	1 0	0 0
JEHOVAH'S WITNESSES	10	0	1	0	1	1	3	4	0
MALE FEMALE	4 6	0 0	0 1	0 0	1 0	0 1	1 2	2 2	0 0
SEVENTH DAY ADVENTIST	39	4	11	1	6	8	5	4	0
MALE FEMALE	18 21	1 3	6 5	0 1	2 4	6 2	1 4	2 2	0 0
OTHER	31	2	2	3	7	8	7	2	0
MALE FEMALE	17 14	0 2	2 0	2 1	5 2	4 4	4 3	0 2	0 0

TOTAL POPULATION BY SEX, AGE GROUP AND RELIGION

TABLE 7.0 CONT'D									
RELIGION AND SEX	TOTAL	0 - 4	5 -14	15 - 24	25 - 34	35 - 44	45 - 64	65 AND OVER	NOT STATED
NONE	12	1	1	0	5	4	1	0	0
MALE	9	0	1	0	3	4	1	0	0
FEMALE	3	1	0	0	2	0	0	0	0
NOT STATED	31	3	3	5	1	6	6	0	7
MALE	19	2	1	4	1	2	2	0	7
FEMALE	12	1	2	1	0	4	4	0	0

<u>NOTE:</u> The category "Other" includes the following religions: Brethren, Lutheran, Methodist, Pentecostal, Roman Catholic, Other Christian Denomination, Hindu, Islam(Muslim) and Rastafarian.

TOTAL POPULATION BY SEX, AGE GROUP AND RACIAL GROUP

TABLE 8.0				•							ACKLINS
		AGE GROUP									
RACIAL GROUP AND	TOTAL	0 - 9	10 - 19	20 - 29	30 - 39	40 - 49	50 - 59	60 - 69	70 - 79	80 AND OVER	NOT STATED
TOTAL	565	108	86	78	83	68	44	34	37	18	9
BLACK OTHER RACES	545 17	105 3	85 1	75 3	80 3	65 3	41 3	33 1	37 0	18 0	6 0
NOT STATED	3	0	0	0	0	0	0	0	0	0	3
MALE BLACK OTHER RACES	320 309 8	61 60 1	56 55 1	36 34 2	51 50 1	37 36 1	27 26 1	23 22 1	15 15 0	5 5 0	9 6 0
NOT STATED	3	0	0	0	0	0	0	0	0	0	3
FEMALE BLACK OTHER RACES	245 236 9	47 45 2	30 30 0	42 41 1	32 30 2	31 29 2	17 15 2	11 11 0	22 22 0	13 13 0	0 0 0
NOT STATED	0	0	0	0	0	0	0	0	0	0	0

TOTAL POPULATION BY SEX, AGE-GROUP AND COUNTRY OF CITIZENSHIP

TABLE 9.0										
		AGE-GROUP								
COUNTRY OF CITIZENSHIP AND SEX	TOTAL	0 - 4	5 - 19	20 - 29	30 - 39	40 - 49	50 - 64	65 AND OVER	NOT STATED	
TOTAL	565	52	142	78	83	68	65	68	ļ	
MALE	320	28	89	36	51	37	42	28	9	
FEMALE	245	24	53	42	32	31	23	40	(
**** AMERICA SOUTH ****										
TOTAL	16	1	0	2	5	4	4	0	(
MALE	5	0	0	1	2	1	1	0	(
FEMALE	11	1	0	1	3	3	3	0	(
GUYANA	16	1	0	2	5	4	4	0		
MALE FEMALE	5 11	0 1	0 0	1 1	2 3	1 3	1 3	0 0		
**** CARIBBEAN ****					-	-	-	-		
TOTAL	543	51	141	74	78	64	61	68		
MALE	311	28	88	35	49	36	41	28		
FEMALE	232	23	53	39	29	28	20	40		
BAHAMAS	521	50	139	69	69	61	60	67		
MALE	299	28	87	32	43	36	40	27		
FEMALE	222	22	52	37	26	25	20	40		
CUBA	3	0	1	1	1	0	0	0		
MALE	1	0	1	0	0	0	0	0		
FEMALE	2	0	0	1	1	0	0	0		
DOMINICAN REPUBLIC	2	0	0	2	0	0	0	0		
MALE	2	0	0	2	0	0	0	0		
FEMALE	0	0	0	0	0	0	0	0		
HAITI	4	0	0	0	4	0	0	0		
MALE	4	0	0	0	4	0	0	0		
FEMALE	0	0	0	0	0	0	0	0		

TOTAL POPULATION BY SEX, AGE-GROUP AND COUNTRY OF CITIZENSHIP

TABLE 9.0 CONT'D

ACKLINS

									AGIVEINO	
		AGE-GROUP								
COUNTRY OF CITIZENSHIP AND SEX	TOTAL	0 - 4	5 - 19	20 - 29	30 - 39	40 - 49	50 - 64	65 AND OVER	NOT STATED	
JAMAICA	11	1	1	2	4	3	0	0	0	
MALE	3	0	0	1	2	0	0	0	0	
FEMALE	8	1	1	1	2	3	0	0	0	
TRINIDAD AND TOBAGO	2	0	0	0	0	0	1	1	0	
MALE	2	0	0	0	0	0	1	1	0	
FEMALE	0	0	0	0	0	0	0	0	0	
NOT STATED	6	0	1	2	0	0	0	0	3	
MALE	4	0	1	0	0	0	0	0	3	
FEMALE	2	0	0	2	0	0	0	0	0	

POPULATION 3 YEARS AND OVER BY SEX, AGE-GROUP AND SCHOOL ATTENDANCE

- T /	ABI	10	^
	101	1 U	.0

ACKLINS

TADLE 10.0											ACICLING
		AGE GROUP									
SCHOOL ATTENDANCE AND SEX	TOTAL	3 - 4	5 - 9	10 - 14	15 - 19	20 - 24	25 - 34	35 - 44	45 - 64	65 AND OVER	
TOTAL	529	16	56	55	31	38	81	85	90	68	9
MALE FEMALE	302 227	10 6	33 23	40 15	16 15	19 19	46 35	49 36	52 38	28 40	9 0
ATTENDING SCHOOL FULL-TIME	134	2	53	55	21	2	0	0	0	1	0
MALE FEMALE	85 49	2 0	31 22	40 15	11 10	1 1	0 0	0 0	0 0	0 1	0 0
ATTENDING SCHOOL PART-TIME	14	0	0	0	2	1	2	5	4	0	0
MALE FEMALE	2 12	0 0	0 0	0 0	1 1	0 1	0 2	1 4	0 4	0 0	0 0
NOT ATTENDING SCHOOL	376	14	2	0	8	35	79	80	86	67	5
MALE FEMALE	210 166	8 6	1 1	0 0	4 4	18 17	46 33	48 32	52 34	28 39	5 0
NOT STATED	5	0	1	0	0	0	0	0	0	0	4
MALE FEMALE	5 0	0 0	1 0	0 0	4 0						

POPULATION 15 YEARS AND OVER BY SEX, AGE GROUP AND EDUCATIONAL ATTAINMENT

TABLE 11.0 ACKLINS **AGE GROUP 65 AND** EDUCATIONAL ATTAINMENT NOT 35 - 44 15 - 19 20 - 24 25 - 34 45 - 54 55 - 64 **OVER** AND SEX TOTAL STATED TOTAL MALE FEMALE NONE AND PRE-SCHOOL/ **KINDERGARTEN** MALE FEMALE PRIMARY 1 - 6 YEARS MALE FEMALE SECONDARY 7 - 13+ YEARS MALE FEMALE POST SECONDARY **TECHNICAL/VOCATIONAL** MALE FEMALE COLLEGE/UNIVERSITY (TERTIARY) 1 - 5+ YEARS MALE FEMALE NOT STATED MALE FEMALE

POPULATION 15 YEARS AND OVER NOT ATTENDING SCHOOL BY SEX, AGE GROUP AND EDUCATIONAL ATTAINMENT

TABLE 12.0									ACKLINS	
		AGE-GROUP								
EDUCATIONAL ATTAINMENT AND SEX	TOTAL	15 - 19	20 - 24	25 - 34	35 - 44	45 - 54	55 - 64	65 AND OVER	NOT STATED	
TOTAL	360	8	35	79	80	48	38	67	5	
MALE FEMALE	201 159	4 4	18 17	46 33	48 32	25 23	27 11	28 39	5 0	
NONE AND PRE-SCHOOL/										
KINDERGARTEN	6	0	0	0	3	1	1	1	0	
MALE	3	0	0	0	2	0	1	0	0	
FEMALE	3	0	0	0	1	1	0	1	0	
PRIMARY 1 - 6 YEARS	98	1	0	4	6	7	20	60	0	
MALE FEMALE	53 45	1 0	0 0	3 1	5 1	5 2	15 5	24 36	0 0	
SECONDARY 7 - 13+ YEARS	214	7	33	67	61	28	11	3	4	
MALE	124	3	18	38	39	13	7	2	4	
FEMALE	90	4	15	29	22	15	4	1	0	
POST SECONDARY										
TECHNICAL/VOCATIONAL	10	0	1	1	3	2	3	0	0	
MALE	6	0	0	1	1	1	3	0	0	
FEMALE	4	0	1	0	2	1	0	0	0	
COLLEGE/UNIVERSITY										
(TERTIARY) 1 - 5+ YEARS	31	0	1	7	7	10	3	3	0	
MALE	14	0	0	4	1	6	1	2	0	
FEMALE	17	0	1	3	6	4	2	1	0	
NOT STATED	1	0	0	0	0	0	0	0	1	
MALE	1	0	0	0	0	0	0	0	1	
FEMALE	0	0	0	0	0	0	0	0	0	

POPULATION 15 YEARS AND OVER BY SEX, AGE-GROUP AND HIGHEST QUALIFICATION/EXAMINATION

TAB LE 13.0

ACKLINS

				AC	GE-GROUP				
QUALIFICATION AND SEX	TOTAL	15 - 19	20 - 24	25 - 34	35 - 44	45 - 54	55 - 64	65 AND OVER	NOT STATED
TOTAL	402	31	38	81	85	51	39	68	9
MALE FEMALE	219 183	16 15	19 19	46 35	49 36	25 26	27 12	28 40	9 0
NONE	216	12	10	35	39	31	25	64	0
MALE FEMALE	120 96	6 6	7 3	20 15	27 12	16 15	19 6	25 39	0 0
SCHOOL LEAVING CERTIFICATE/ HIGH SCHOOL DIPLOMA	16	1	5	3	1	1	1	1	3
MALE FEMALE	13 3	0 1	5 0	3 0	1 0	0 1	0 1	1 0	3 0
BJC'Setc.	72	13	8	15	25	6	5	0	0
MALE FEMALE	40 32	7 6	4 4	10 5	14 11	0 6	5 0	0 0	0 0
GCE O'LEVELS etc.	55	5	13	21	9	4	3	0	0
MALE FEMALE	24 31	3 2	3 10	9 12	5 4	3 1	1 2	0 0	0 0
BACHELOR DEGREE	17	0	1	3	3	5	3	2	0
MALE FEMALE	9 8	0 0	0 1	2 1	0 3	4 1	1 2	2 0	0 0

POPULATION 15 YEARS AND OVER BY SEX, AGE-GROUP AND HIGHEST QUALIFICATION/EXAMINATION

TABLE 13.0 CONT'D

ACKLINS

		AGE-GROUP									
TOTAL	15 - 19	20 - 24	25 - 34	35 - 44	45 - 54	55 - 64	65 AND OVER	NOT STATED			
20	0	1	4	8	4	2	1	0			
7	0	0	2	2	2	1	0	0			
13	0	1	2	6	2	1	1	0			
6	0	0	0	0	0	0	0	6			
6	0	0	0	0	0	0	0	6			
0	0	0	0	0	0	0	0	0			
	20 7 13 6 6	20 0 7 0 13 0 6 0 6 0	20 0 1 7 0 0 13 0 1 6 0 0 6 0 0	TOTAL 15 - 19 20 - 24 25 - 34 20 0 1 4 7 0 0 2 13 0 1 2 6 0 0 0 6 0 0 0	TOTAL 15 - 19 20 - 24 25 - 34 35 - 44 20 0 1 4 8 7 0 0 2 2 13 0 1 2 6 6 0 0 0 0 0 6 0 0 0 0 0	TOTAL 15 - 19 20 - 24 25 - 34 35 - 44 45 - 54 20 0 1 4 8 4 7 0 0 2 2 2 13 0 1 2 6 2 6 0 0 0 0 0 0 6 0 0 0 0 0 0	TOTAL 15 - 19 20 - 24 25 - 34 35 - 44 45 - 54 55 - 64 20 0 1 4 8 4 2 7 0 0 2 2 2 1 13 0 1 2 6 2 1 6 0 0 0 0 0 0 0 6 0 0 0 0 0 0 0	TOTAL15 - 1920 - 2425 - 3435 - 4445 - 5455 - 6465 AND OVER200148421700222101301262116000000060000000			

PLEASE NOTE:

- BJCs etc... Includes Pitman 1, RSA Stage 1, CXC Basic Proficiency, CSE and Cambridge School, etc...
- GCE O'LEVELS etc.. Includes BGCSE, Pitman Stage 2 &3, RSA 2, Cambridge School and CXC General Proficiency, etc..
- GCE A'LEVELS etc.. Includes RSA 3, Cambridge Higher School Certificate and International Baccalaureate (IB) Diploma

<u>NOTE:</u> The category "Other" includes the following qualifications: Technical/Vocational Certificate, Associate Degree, Pre-Bachelor Certificate/Diploma, Post Bachelor Certificate/Diploma, Professional Certificate/Qualification (University Based) Professional Certificate/Qualification (Non-University Based) and Masters Degree.

TOTAL AND PERCENTAGE DISTRIBUTION OF POPULATION 3 YEARS AND OVER BY SEX, AGE-GROUP AND INTERNET ACCESS STATUS

TABLE 14.0							AC	CKLINS
			INTERNET	ACCESS STATU	JS			
AGE-GROUP AND SEX	TOTAL	%	YES	%	NO	%	NOT STATED	%
TOTAL	529	100.0	121	22.9	398	75.2	10	1.9
MALE FEMALE	302 227	100.0 100.0	67 54	22.2 23.8	227 171	75.2 75.3	8 2	2.6 0.9
3 - 4	16	100.0	0	0.0	16	100.0	0	0.0
MALE	10	100.0	0	0.0	10	100.0	0	0.0
FEMALE	6	100.0	0	0.0	6	100.0	0	0.0
5 - 9	56	100.0	12	21.4	43	76.8	1	1.8
MALE	33	100.0	7 5	21.2	25	75.8	1	3.0
FEMALE	23	100.0	5	21.7	18	78.3	0	0.0
10 - 14	55	100.0	13	23.6	41	74.5	1	1.8
MALE	40	100.0	11	27.5	29	72.5	0	0.0
FEMALE	15	100.0	2	13.3	12	80.0	1	6.7
15 - 19	31	100.0	12	38.7	19	61.3	0	0.0
MALE	16	100.0	9 3	56.3	7	43.8	0	0.0
FEMALE	15	100.0	3	20.0	12	80.0	0	0.0
20 - 24	38	100.0	9	23.7	29	76.3	0	0.0
MALE	19	100.0	4	21.1	15	78.9	0	0.0
FEMALE	19	100.0	5	26.3	14	73.7	0	0.0
25 - 29	40	100.0	9	22.5	30	75.0	1	2.5
MALE	17	100.0	2 7	11.8	15	88.2	0	0.0
FEMALE	23	100.0	7	30.4	15	65.2	1	4.3

TOTAL AND PERCENTAGE DISTRIBUTION OF POPULATION 3 YEARS AND OVER BY SEX, AGE-GROUP AND INTERNET ACCESS STATUS

TABLE 14.0 CONT'D							A	CKLINS
			INTERNET	ACCESS STATU	S			
AGE-GROUP AND SEX	TOTAL	%	YES	%	NO	%	NOT STATED	%
30 - 34	41	100.0	7	17.1	34	82.9	0	0.0
MALE FEMALE	29 12	100.0 100.0	4 3	13.8 25.0	25 9	86.2 75.0	0 0	0.0 0.0
35 - 39	42	100.0	19	45.2	23	54.8	0	0.0
MALE FEMALE	22 20	100.0 100.0	8 11	36.4 55.0	14 9	63.6 45.0	0 0	0.0 0.0
40 - 44	43	100.0	11	25.6	32	74.4	0	0.0
MALE FEMALE	27 16	100.0 100.0	5 6	18.5 37.5	22 10	81.5 62.5	0 0	0.0 0.0
45 - 64	90	100.0	26	28.9	63	70.0	1	1.1
MALE FEMALE	52 38	100.0 100.0	14 12	26.9 31.6	37 26	71.2 68.4	1 0	1.9 0.0
65 AND OVER	68	100.0	3	4.4	65	95.6	0	0.0
MALE FEMALE	28 40	100.0 100.0	3 0	10.7 0.0	25 40	89.3 100.0	0 0	0.0 0.0
NOT STATED	9	100.0	0	0.0	3	33.3	6	66.7
MALE FEMALE	9 0	100.0 0.0	0 0	0.0 0.0	3 0	33.3 0.0	6 0	66.7 0.0

POPULATION 3 YEARS AND OVER BY SEX AND AGE-GROUP, WITH INTERNET ACCESS AND WHERE INTERNET IS ACCESSED

TABLE 15.0												ACKLINS
						AGE-GI	ROUP					
WHERE INTERNET IS ACCESSED	TOTAL	3-4	5-9	10-14	15 - 19	20 - 24	25 - 34	35 - 44	45 - 54	55 - 64	65 AND OVER	NOT STATED
TOTAL	121	0	12	13	12	9	16	30	15	11	3	0
MALE	67	0	7	11	9	4	6	13	8	6	3	0
FEMALE	54	0	5	2	3	5	10	17	7	5	0	0
НОМЕ	75	0	7	9	5	2	11	22	8	9	2	0
MALE	40	0	5	8	3	1	4	8	4	5	2	0
FEMALE	35	0	2	1	2	1	7	14	4	4	0	0
WORK	18	0	0	0	0	3	2	5	6	2	0	0
MALE	8	0	0	0	0	0	0	3	4	1	0	0
FEMALE	10	0	0	0	0	3	2	2	2	1	0	0
EDUCATIONAL INSTITUTION	11	0	4	4	2	0	0	1	0	0	0	0
MALE	8	0	2	3	2	0	0	1	0	0	0	0
FEMALE	3	0	2	1	0	0	0	0	0	0	0	0
OTHER	14	0	1	0	4	4	3	1	1	0	0	0
MALE	9	0	0	0	3	3	2	1	0	0	0	0
FEMALE	5	0	1	0	1	1	1	0	1	0	0	0
DO NOT USE THE INTERNET	2	0	0	0	0	0	0	1	0	0	1	0
MALE	1	0	0	0	0	0	0	0	0	0	1	0
FEMALE	1	0	0	0	0	0	0	1	0	0	0	0
NOT STATED	1	0	0	0	1	0	0	0	0	0	0	0
MALE	1	0	0	0	1	0	0	0	0	0	0	0
FEMALE	0	0	0	0	0	0	0	0	0	0	0	0

The category "Other" includes the following: Cellular Phone/PDA and Family or Friend's House

TABLE 16.0						LL BAHAMAS
			TYPE OF IN	SURANCE		
ISLAND AND SEX	TOTAL	INDIVIDUAL	GROUP	INDIVIDUAL AND GROUP	NONE	NOT STATED
TOTAL	351,461	73,616	79,680	9,733	185,477	2,955
/ALE FEMALE	170,257 181,204	34,337 39,279	38,182 41,498	4,562 5,171	91,629 93,848	1,54 1,408
NEW PROVIDENCE	246,329	53,650	59,058	7,518	124,227	1,870
/ALE FEMALE	117,909 128,420	24,955 28,695	27,702 31,356	3,444 4,074	60,834 63,393	974 902
GRAND BAHAMA	51,368	9,146	12,012	1,125	28,702	383
MALE FEMALE	24,996 26,372	4,177 4,969	6,063 5,949	588 537	13,978 14,724	190 193
ABACO	17,224	2,909	3,317	266	10,586	140
/ALE FEMALE	8,902 8,322	1,456 1,453	1,704 1,613	131 135	5,551 5,035	6 8
ACKLINS	565	106	44	6	400	:
MALE FEMALE	320 245	63 43	30 14	4 2	216 184	
ANDROS	7,490	1,656	768	206	4,605	25
/ALE FEMALE	3,769 3,721	800 856	400 368	85 121	2,341 2,264	14: 11:
BERRY ISLANDS	807	216	105	20	460	
MALE FEMALE	461 346	123 93	61 44	11 9	262 198	
BIMINI	1,988	208	210	31	1,528	1'
/ALE FEMALE	1,063 925	104 104	112 98	14 17	828 700	ļ
CAT ISLAND	1,522	404	175	40	895	ł
/ALE FEMALE	808 714	212 192	95 80	22 18	474 421	:
CROOKED ISLAND	330	60	103	18	148	
MALE FEMALE	168 162	29 31	42 61	11 7	85 63	(

TOTAL POPULATION BY ISLAND, SEX AND TYPE OF HEALTH INSURANCE

TOTAL POPULATION BY ISLAND, SEX AND TYPE OF HEALTH INSURANCE

TABLE 16.0 CONT'D		ISLAND, SEA AI				L BAHAMAS
			TYPE OF IN			
ISLAND AND SEX	TOTAL	INDIVIDUAL	GROUP	INDIVIDUAL AND GROUP	NONE	NOT STATED
ELEUTHERA	8,202	1,696	1,325	188	4,852	141
MALE FEMALE	4,058 4,144	737 959	611 714	105 83	2,521 2,331	84 57
EXUMA AND CAYS	6,928	1,629	1,160	126	3,960	53
MALE FEMALE	3,468 3,460	749 880	641 519	55 71	1,987 1,973	36 17
HARBOUR ISLAND	1,762	425	196	32	1,094	15
MALE FEMALE	873 889	183 242	95 101	16 16	568 526	11 4
INAGUA	913	69	414	88	340	2
MALE FEMALE	465 448	33 36	220 194	41 47	171 169	0 2
LONG ISLAND	3,094	517	390	35	2,132	20
MALE FEMALE	1,535 1,559	265 252	193 197	19 16	1,047 1,085	11 9
MAYAGUANA	277	25	23	6	221	2
MALE FEMALE	143 134	14 11	16 7	3 3	109 112	1 1
RAGGED ISLAND	72	9	8	0	55	0
MALE FEMALE	44 28	5 4	6 2	0 0	33 22	0 0
SAN SALVADOR AND RUM CAY	1,039	458	132	22	425	2
MALE FEMALE	521 518	228 230	67 65	9 13	215 210	2 0
SPANISH WELLS	1,551	433	240	6	847	25
MALE FEMALE	754 797	204 229	124 116	4 2	409 438	13 12

PRIVATE DWELLINGS BY ISLAND AND TYPE OF TENURE

TABLE 17.0

			TYPE OF				
ISLAND	TOTAL	OWN FULLY	OWN (MORTGAGE)	RENT	RENT FREE	LEASE	OTHER
ALL BAHAMAS	102,758	37,109	23,434	35,844	5,665	444	262
NEW PROVIDENCE	70,166	21,776	17,518	27,417	2,893	374	188
GRAND BAHAMA	15,110	5,492	4,246	4,701	605	44	22
ABACO	5,195	2,486	826	1,348	521	9	5
ACKLINS	209	144	1	27	36	0	1
ANDROS	2,372	1,650	59	329	319	3	12
BERRY ISLANDS	342	117	14	88	120	2	1
BIMINI	747	355	16	188	184	3	1
CAT ISLAND	606	461	4	68	67	0	6
CROOKED ISLAND	124	86	2	15	21	0	0
ELEUTHERA	2,717	1,648	212	602	251	1	3
EXUMA AND CAYS	2,027	977	210	464	367	3	6
HARBOUR ISLAND	595	243	86	220	43	2	1
INAGUA	314	205	5	70	33	0	1
LONG ISLAND	1,119	820	95	143	50	1	10
MAYAGUANA	107	84	1	8	14	0	0
RAGGED ISLAND	26	19	0	1	6	0	0
SAN SALVADOR AND RUM CAY	382	201	26	83	69	1	2
SPANISH WELLS	600	345	113	72	66	1	3

PRIVATE DWELLINGS BY HOUSEHOLD SIZE AND NUMBER OF BEDROOMS

TAB LE 18.0													ACKLINS
						NUMBE		ROOMS					
HOUSEHOLD SIZE	TOTAL	0	1	2	3	4	5	6	7	8	9	10+	NOT STATED
TOTAL	209	10	32	77	54	22	11	2	1	0	0	0	0
** 1 **	88	8	21	38	11	6	3	0	1	0	0	0	0
** 2 **	45	0	8	21	13	2	1	0	0	0	0	0	0
** 3 **	14	0	0	2	8	2	1	1	0	0	0	0	0
** 4 **	20	1	2	4	10	2	0	1	0	0	0	0	0
** 5 **	16	1	0	6	4	3	2	0	0	0	0	0	0
** 6 **	12	0	1	3	5	3	0	0	0	0	0	0	0
** 7 **	8	0	0	2	2	3	1	0	0	0	0	0	0
** 8 **	3	0	0	1	0	0	2	0	0	0	0	0	0
** 9 **	0	0	0	0	0	0	0	0	0	0	0	0	0
** 10 **	0	0	0	0	0	0	0	0	0	0	0	0	0
** 11 **	3	0	0	0	1	1	1	0	0	0	0	0	0
12 OR MORE	0	0	0	0	0	0	0	0	0	0	0	0	0
NOT STATED	0	0	0	0	0	0	0	0	0	0	0	0	0

PRIVATE DWELLINGS BY SEX AND AGE-GROUP OF HEAD AND HOUSEHOLD SIZE

TABLE 19.0								ACKLINS
				AGE-G	ROUP			
HOUSEHOLD SIZE AND SEX OF HEAD	TOTAL	15 - 24	25 - 34	35 - 44	45 - 54	55 - 64	65 AND OVER	NOT STATED
TOTAL	209	10	26	52	33	28	53	7
MALE FEMALE	149 60	7 3	25 1	40 12	24 9	21 7	25 28	7 0
** 1 **	88	5	8	24	14	12	19	6
MALE FEMALE	59 29	4 1	7 1	16 8	9 5	10 2	7 12	6 0
** 2 **	45	0	2	7	7	12	16	1
MALE FEMALE	35 10	0 0	2 0	7 0	6 1	11 1	8 8	1 0
** 3 **	14	1	2	2	1	1	7	0
MALE FEMALE	11 3	0 1	2 0	2 0	1 0	0 1	6 1	0 0
** 4 **	20	1	7	4	4	0	4	0
MALE FEMALE	17 3	0 1	7 0	4 0	3 1	0 0	3 1	0 0
** 5 **	16	1	3	5	5	1	1	0
MALE FEMALE	13 3	1 0	3 0	5 0	4 1	0 1	0 1	0 0
** 6 **	12	2	2	5	1	1	1	0
MALE FEMALE	9 3	2 0	2 0	4 1	1 0	0 1	0 1	0 0

PRIVATE DWELLINGS BY SEX AND AGE-GROUP OF HEAD AND HOUSEHOLD SIZE

TABLE 19.0 CONT'D

ACKLINS

HOUSEHOLD SIZE AND SEX OF HEAD TOTAL 15 - 24 25 - 34 35 - 44 45 - 54 55 - 64 65 AND OVER S ** 7 ** MALE FEMALE 8 0 2 2 1 0 3 ** 8 ** MALE FEMALE 4 0 2 1 0 3 ** 8 ** MALE FEMALE 3 0 0 1 0 1 1 ** 8 ** MALE FEMALE 3 0 0 1 0 1 1 ** 9 ** 0 0 0 0 0 0 0 0 ** 10 ** 0 0 0 0 0 0 0 0 ** 10 ** 3 0 0 2 0 0 1 1 ** 10 ** 3 0 0 2 0 0 1 1 ** 10 ** 3 0 0 2 0 0 1 1 MALE FEMALE 3	TABLE 19:0 CONT D								ACKLING
AND SEX OF HEAD TOTAL 15 - 24 25 - 34 35 - 44 45 - 54 55 - 64 OVER S ** 7 ** 8 0 2 2 1 0 3 MALE 4 0 2 1 0 0 1 FEMALE 4 0 0 1 1 0 2 ** 8 ** 3 0 0 1 0 1 1 0 2 ** 8 ** 3 0 0 1 0 1 1 1 2 ** 8 ** 3 0 0 1 0<					AGE-	GROUP			
MALE FEMALE 4 0 2 1 1 0 1 **8 ** MALE 3 0 0 1 0 1 1 **8 ** MALE 3 0 0 1 0 1 1 **9 ** 0 0 0 0 0 0 0 0 ** 9 ** 0 0 0 0 0 0 0 0 ** 10 ** 0 0 0 0 0 0 0 0 ** 11 ** MALE 3 0 0 2 0 0 1 ** ALE 3 0 0 2 0 0 1 ** 11 ** FEMALE 3 0 0 2 0 0 1		TOTAL	15 - 24	25 - 34	35 - 44	45 - 54	55 - 64		NOT STATED
FEMALE 4 0 0 1 1 0 2 **8 ** 3 0 0 1 0 1 <	** 7 **	8	0	2	2	1	0	3	0
FEMALE 4 0 0 1 1 0 2 ** 8 ** 3 0 0 1 0 1	MALE	4	0	2	1	0	0	1	0
MALE 1 0 0 1 0 0 0 0 FEMALE 2 0 0 0 0 0 1 1 ** 9 ** 0 0 0 0 0 0 0 0 0 0 0 ** 10 ** 0 0 0 0 0 0 0 0 0 0 ** 10 ** 3 0 0 2 0 0 1 MALE 3 0 0 2 0 0 1 MALE 3 0 0 2 0 0 1 FEMALE 3 0 0 2 0 0 1		4	0		1	1	0	2	0
FEMALE 2 0 0 0 0 1 1 ** 9 ** 0	** 8 **	3	0	0	1	0	1	1	0
** 9 ** 0 0 0 0 0 0 0 0 0 ** 10 ** 0	MALE	1	0	0	1	0	0	0	0
** 10 ** 0 0 0 0 0 0 0 0 ** 11 ** 3 0 0 2 0 0 1 MALE 0 0 0 0 0 0 0 0 0 FEMALE 3 0 0 2 0 0 1	FEMALE	2	0	0	0	0	1	1	0
** 11 **3002001MALE00000000FEMALE3002001	** 9 **	0	0	0	0	0	0	0	0
MALE0000000FEMALE3002001	** 10 **	0	0	0	0	0	0	0	0
FEMALE 3 0 0 2 0 0 1	** 11 **	3	0	0	2	0	0	1	0
	MALE	0	0	0	0	0	0	0	0
12 OR MORE 0 0 0 0 0 0 0	FEMALE	3	0	0	2	0	0	1	0
	12 OR MORE	0	0	0	0	0	0	0	0

PRIVATE DWELLINGS BY SEX OF HEAD, HOUSEHOLD SIZE AND TOTAL ANNUAL HOUSEHOLD INCOME

TABLE 20.0

											ACINEINO
				то		L HOUSEHO					
SEX OF HEAD AND HOUSEHOLD SIZE	TOTAL	0- 5 000	5001- 10000	10001 - 1 5000	15001- 20000	20001- 40000	40001- 60000	600 01- 8000 0	80001- 100000	100001 AND OVER	NOT STATED
TOTAL	209	41	25	26	16	46	22	11	3	5	14
MALE FEMALE	149 60	21 20	15 10	18 8	13 3	32 14	19 3	10 1	3 0	4 1	14 0
** 1 **	88	29	9	11	4	16	4	2	1	1	11
MALE FEMALE	59 29	17 12	4 5	10 1	3 1	8 8	2 2	2 0	1 0	1 0	11 0
** 2 **	45	5	8	3	2	11	8	3	0	3	2
MALE FEMALE	35 10	0 5	5 3	3 0	1 1	10 1	8 0	3 0	0 0	3 0	2 0
** 3 **	14	2	3	0	2	3	3	0	1	0	0
MALE FEMALE	11 3	2 0	2 1	0 0	2 0	1 2	3 0	0 0	1 0	0 0	0 0
** 4 **	20	1	1	4	2	9	2	1	0	0	0
MALE FEMALE	17 3	1 0	0 1	4 0	1 1	8 1	2 0	1 0	0 0	0 0	0 0
** 5 **	16	1	4	1	3	1	3	2	0	1	0
MALE FEMALE	13 3	0 1	4 0	0 1	3 0	1 0	3 0	2 0	0 0	0 1	0 0
** 6 **	12	1	0	3	2	3	1	0	1	0	1
MALE FEMALE	9 3	1 0	0 0	0 3	2 0	3 0	1 0	0 0	1 0	0 0	1 0

ACKLINS

PRIVATE DWELLINGS BY SEX OF HEAD, HOUSEHOLD SIZE AND TOTAL ANNUAL HOUSEHOLD INCOME

TABLE 20.0 CONT'D

				т		AL HOUSEH		E			
SEX OF HEAD AND HOUSEHOLD SIZE	TOTAL	0- 5 000	5001- 10000	10001 - 1 5000	15001- 20000	20001- 40000	40001- 60000	60001- 80000	80001- 100000	100001 AND OVER	NOT STATED
** 7 **	8	1	0	3	1	2	0	1	0	0	0
MALE	4	0	0	1	1	1	0	1	0	0	0
FEMALE	4	1	0	2	0	1	0	0	0	0	0
** 8 **	3	0	0	1	0	1	0	1	0	0	0
MALE	1	0	0	0	0	0	0	1	0	0	0
FEMALE	2	0	0	1	0	1	0	0	0	0	0
** 9 **	0	0	0	0	0	0	0	0	0	0	0
** 10 **	0	0	0	0	0	0	0	0	0	0	0
** 11 **	3	1	0	0	0	0	1	1	0	0	0
MALE	0	0	0	0	0	0	0	0	0	0	0
FEMALE	3	1	0	0	0	0	1	1	0	0	0
12 OR MORE	0	0	0	0	0	0	0	0	0	0	0
NOT STATED	0	0	0	0	0	0	0	0	0	0	0

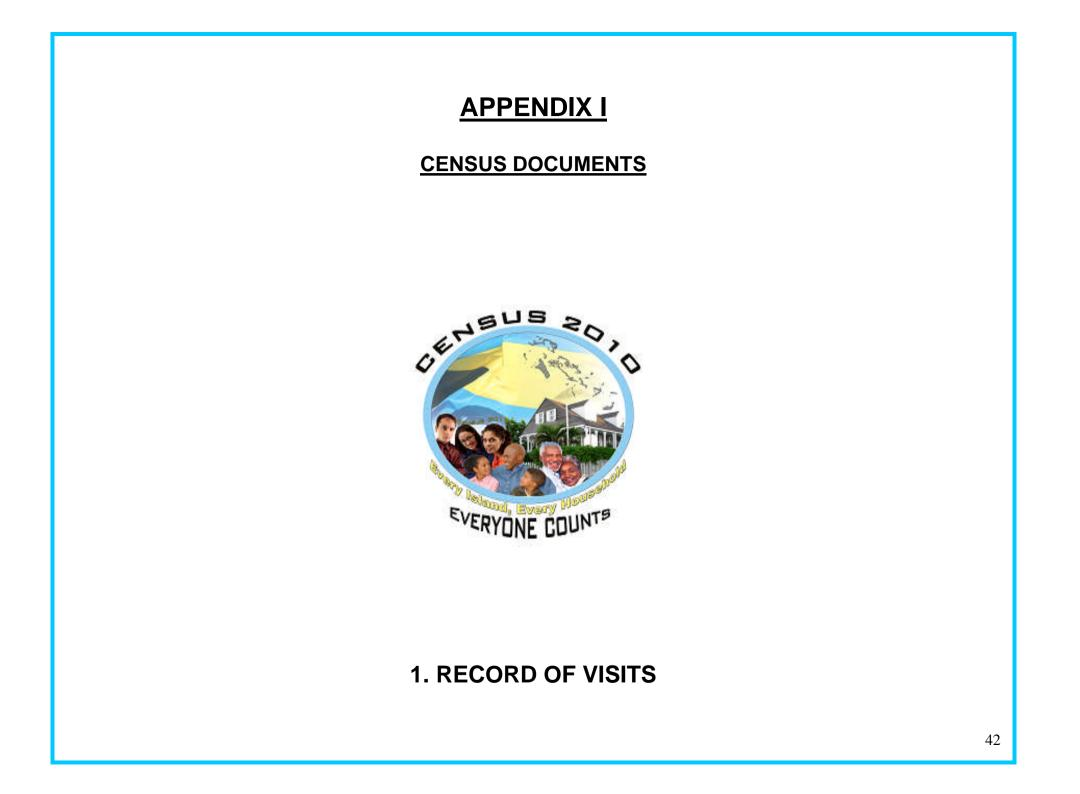
AC KLINS

PRIVATE DWELLINGS BY TYPE AND USE OF TOILET FACILITIES AND MAIN SOURCE OF WATER SUPPLY

TABLE 21.0

MAIN SOURCE OF WATER SUPPLY PUBLIC PUBLIC PUBLIC PRIVATE RAIN **PIPED INTO** PIPED INTO TYPE AND USE OF **PIPED INTO** PRIVATE PUBLIC WELL OR WATER DWELLING NOT PIPED STAND PIPE TOILET FACILITIES TOTAL DWELLING YARD TANK SYSTEM OTHER TOTAL SHARED NOT SHARED NOT STATED NOT APPLICABLE SEWERAGE SEPTIC SHARED NOT SHARED NOT STATED PIT LATRINE SHARED NOT SHARED NOT STATED OTHER NONE NOT STATED

ACKLINS



USE ONLY 2H	THE COMMONWEALTH OF THE BAHAMAS CENSUS OF POPULATION AND HOUSING RECORD OF VISITS 2010 CENSUS IB PENCIL For optimum accuracy, please print carefully and avoid contact with the edges of the box. The following will serve as an example:	C
	(Do Not Write On The Dotted Line)	
ENUMERATION DIST	RICT NUMBER	
LOCALITY	(SETTLEMENT/SUPERVISORY DISTRICT)	
ENUMERATOR	(SURNAME) (GIVEN NAME)	
	CENSUS OFFICE DEPARTMENT OF STATISTICS - NASSAU OFFICE FREEPORT OFFICE P. O. BOX N-3904 P.O. BOX F-42561 PHONE 302-2400 PHONE 352-7196	



-										
	HOUSEHOL	D NUMBER	EXACT LOCATION OF DWELLING	HEAD OF HOUSEHOLD	NUMBER OR PERSONS IN DWELLING					
BUILDING NUMBER	DWELLING UNIT NUMBER	OCCUPIED HOUSEHOLD NUMBER	GIVE HOUSE NUMBER, STREET NAME AND SUB-DIVISION, GIVE A DESCRIPTION OF THE HOUSE AND LOCATION	PRINT SURNAME OF HEAD OF HOUSEHOLD OR NAME AND TYPE OF BUSINESS OR INSTITUTION	HOW MANY PERSONS WHO USUALLY LIVE HERE WERE HERE ON CENSUS DATE?		USUALLY LIVE HERE WERE		/ MANY PERSONS & Ally live here we Ent elsewhere in Mas on census d.	RE THE
COL. 1	COL. 2	COL. 3	COL. 4	COL. 5		COL. 6			COL. 7	
					MALE	FEMALE	TOTAL	MALE	FEMALE	TOTAL



Ĩ



Page 2 of 28

									IS. S	D. ED.		
				r persons in DW					REMARK	DATE OF	CALL BACK	DATE ENUMERATION
USUALL	W MANY PERSONS W Y LIVE HERE WERE OAD ON CENSUS DA	ABSENT	A USUA Elsew	NY PERSONS WHO L PLACE OF RESIDE HERE IN THE BAHAN HERE ON CENSUS D	NCE NAS	VI	OW MANY FOREIGN SITORS WERE HER ON CENSUS DATE?	E		FIRST VISIT	REQUIRED	
MALE	COL. 8 FEMALE	TOTAL	MALE	COL. 9 FEMALE	TOTAL	MALE	COL. 10 FEMALE	TOTAL	COL. 11	COL. 12	COL. 13	COL. 14
											YES NO	
											YES NO	
											YES NO	
											YES NO	
											YES NO	
											YES NO	
											YES NO	
											YES NO	
											YES NO	






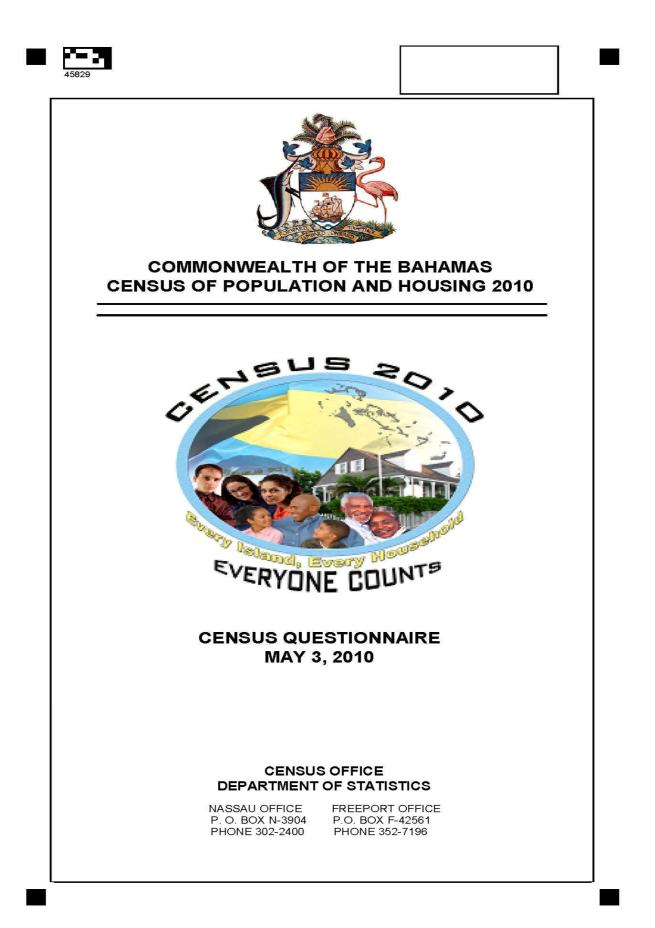
Page 3 of 28

APPENDIX I

CENSUS DOCUMENTS



2. CENSUS QUESTIONNAIRE







COMMONWEALTH OF THE BAHAMAS CENSUS OF POPULATION AND HOUSING MAY 3, 2010

CONFIDENTIAL	MAY 3, 2010	DEPARTMENT OF STATISTICS
"Any person req		1973 Section 9, subsection (1) of the Statistics Act 1973. ns, or to supply particulars under this Act who fails
	INSTRUCTION	IS
o Use number 2HB penci	only. (Do not use ink or ballpoint pen.)	o Erase cleanly any mark you wish to change
o Make dark marks that f	ill the <u>oval</u> completely.	o Make no stray marks .
	Incorrect Marks	Correct Mark
IDENTIFYING NUMBER		IS SD ED HH
NAME OF HEAD OF HOUSE ADDRESS OF DWELLING	Surname	First Name Settlement/Supervisory District/Subdivision
	Island	
Г		
O 1. COMPLETED O 2. P/	RESULT CODES	O 4. REFUSED O 5. OTHER(Specify)
ENUMERATOR	NAME	DATE
FIELD SUPERVISOR	NAME	DATE
AREA MANAGER	NAME	DATE
EDITOR	NAME	DATE
CODER	NAME	DATE

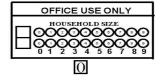


	IDENTIFYING NUMBER	
ISLA	AND	
SUPI	ERVISORY DISTRICT NUMBER	
ENUI	MERATION DISTRICT NUMBER	
occi	JPIED HOUSEHOLD NUMBER	
NUM	BER OF PERSONS IN HOUSEHOLD	
	PART A: HOUSING TO BE COMPLETED BY THE HEAD OF THE HOUSEHOLD/RE	FERENCE PERSON
	Give the name/type of this living quarters.	
	(e.g. Private dwelling, Private dwelling in Crystal Palace Hotel, Private dwelling on Fox Hill Prison Compound, Private dwelling in Police Barracks, St Francis Convent, etc.)	0123450785
	Including yourself, how many persons who usually live here were here on Census Day? (please include babies and other small children)	$\begin{bmatrix} 0 & 0 & 0 & 0 & 0 & 0 \\ 0 & 0 & 0 & 0 &$
	How many persons who usually live here were absent eslewhere in The Bahamas on Census Day? (persons temporarily in hospital or on another island in The Bahamas)	□ ○ ○ ○ ○ ○ ○ ○ ○ ○ ○ ○ ○ ○ ○ ○ ○ ○ ○ ○
HL4.	How many persons who usually live here were absent abroad on Census Day? (persons on vacation, schooling, business, medical visit or other purposes)	
HL5.	How many persons who have a usual place of residence elsewhere in The Bahamas were here on Census Day?	
HL6.	How many foreign visitors were here on Census Day?	
	FOR OFFICIAL USE ONLY	
HL7.	Number of Family Units	

Page 3 of 38







Please tell me the names of the persons that usually live in this household, and how they are related to the head of household, their marital status, age and sex.

HL8	L8 HOUSEHOLD LISTING (PLEASE PRINT) (Record the names of the persons who usually live in this household - HL2, HL3 and HL4)					
INDIVIDUAL NUMBER	NAME (SURNAME FIRST)	RELATIONSHIP TO HOUSEHOLD HEAD/ REFERENCE PERSON OF THE HOUSEHOLD	MARITAL STATUS		sex 1 M 2 F	
001		Household Head/ Reference Person				
002						
003						
004						
005						
006						
007						
008						
009						
010						
011						
012						
013						
014						
015						
016						
017						
018						
019						
020						

Page 4 of 38

1 - 1
45829

	OFFICE CODERS ONLY	
FLIA. HOUSEHOLD NUMBER $\bigcirc \bigcirc $	FLID. FAMILY REFERENCE PERSON'S INDIVIDUAL NUMBER $\bigcirc \bigcirc $	FLIG. FAMILY REFERENCE PERSON'S UNION STATUS 0 <

	I	FAMILY LISTING					
FL1 FOR H	IOUSFHOI DS WITH ONF O		OF	FICE USE ONL	Y		
We now need t family of the h	FOR HOUSEHOLDS WITH ONE OR MORE FAMILIES ONLY We now need to place each household member in his or her family grouping. (Start with the family of the household head or reference person, if he/she is a member of a defined family.) Please give me the names of's family members and tell me how they are related to						
	FAMILY #	#1 (PLEASE PF	RINT)				
INDIVIDUAL NUMBER (Transfer from Household Listing)	NAME (SURNAME FIRST)	RELATIONSHIP TO FAMILY REFERENCE PERSON	OFFICE USE CODE		NION ATUS	AGE	SEX 1 M 2 F
		Family Reference Person					





	OFFICE CODERS ONLY	
FL2A. HOUSEHOLD NUMBER $\bigcirc \bigcirc $	FL2D. FAMILY REFERENCE PERSON'S INDIVIDUAL NUMBER Image: Organization of the system Image: Organization of the	FL2G. FAMILY REFERENCE PERSON'S UNION STATUS \bigcirc 1 2 1 2 4 5 6 7 8 9 FL2H. FAMILY TYPE 0 <t< th=""></t<>

]	FAMILY LISTING				
FL2				0	FFICE USE ONI	_Y
family. (Note the	n to the next family. Let us first ident ere will be a different reference pers a names of	son for each family) (s) and tell me how they a	re related to			
	FAMILY #	#2 (PLEASE PI	RINT)	c		
INDIVIDUAL NUMBER (Transfer from Household Listing)	NAME (SURNAME FIRST)	RELATIONSHIP TO FAMILY REFERENCE PERSON	OFFICE USE CODE	UNION STATUS	AGE	SEX 1 M 2 F
		Family Reference Person				

Page 6 of 38



	OFFICE CODERS ONLY	
FL3A. HOUSEHOLD NUMBER Image: Organization of the state	FL3D. FAMILY REFERENCE PERSON'S INDIVIDUAL NUMBER Image: Organization of the system Image: Organization of the	FL3G. FAMILY REFERENCE PERSON'S UNION STATUS \bigcirc

	FAMILY LISTING						
FL3				c	FFICE USE ONI	_Y	
family. (Note th	Now let's move on to the next family. Let us first identify the reference person or head of this family. (Note there will be a different reference person for each family) Please give me the names of's family member (s) and tell me how they are related to						
	FAMILY #	#3 (PLEASE PI	RINT)				
INDIVIDUAL NUMBER (Transfer from Household Listing)	NAME (SURNAME FIRST)	RELATIONSHIP TO FAMILY REFERENCE PERSON	OFFICE USE	UNION STATUS	AGE	SEX 1 M 2 F	
		Family Reference Person					

Page 7 of 38



OFFICE CODERS ONLY					
FL4A. HOUSEHOLD NUMBER $\bigcirc \bigcirc $	FL4D. FAMILY REFERENCE PERSON'S INDIVIDUAL NUMBER Image: Organization of the system Image: Organization of the	FL4G. FAMILY REFERENCE PERSON'S UNION STATUS 1 2 3 4 5 6 7 8 9 FL4H. FAMILY TYPE \odot </td			

	FAMILY LISTING						
FL4					OFFICE USE ONL	Y	
family. (Note the	n to the next family. Let us first identi re will be a different reference person e names of's family member of	on for each family)					
	FAMILY #	#4 (PLEASE PI	RINT)				
INDIVIDUAL NUMBER (Transfer from Household Listing)	NAME (SURNAME FIRST)	RELATIONSHIP TO FAMILY REFERENCE PERSON	OFFICE USE CODE	UNION STATUS		SEX 1 M 2 F	
		Family Reference Person					





				í			
OHM OFFICE USE ONLY Now let's move on to the other household members.							
examined. Prob	Check the Household Listing to ensure every name that has not been placed in a family is examined. Probe about each name to ensure that these individuals listed here do not belong in a defined family in this household.						
	OTHER HOUSEHO	LD MEMBERS (PL	EASE PRINT)			
INDIVIDUAL NUMBER (Transfer from Household Listing)	NAME (SURNAME FIRST)	RELATIONSHIP TO HOUSEHOLD HEAD/ REFERENCE PERSON		AGE	SEX 1 M 2 F		
				၁ဝဝဝဝဝဝ ၁ဝဝဝဝဝဝ ဒုဝှဝှငူဝှဝူဝှ			
				0000000 0000000 29999990 299999990			
				$\begin{array}{c} \bigcirc \bigcirc$			
				၁ဝဝဝဝဝဝ ၁ဝဝဝဝဝဝ ၁ဝဝဝဝဝဝဝ			
				<u>ා</u> ා ා ා ා ා ා ා ා ං ං ං ං ං ං ං ං ං ං ං			
				0000000 0000000 0000000 00000000000000			
))))))) ())) ()) ()) ()) ()) ()) ()) ()) ())) ()) ()) ())) ()) ())) ()) ()) ())) ()) ())) ()) ())) ()) ())) ()) ())) ())) ())) ())) ())) ()))()))()))()))())(
) ္			
				0000000 0000000 0000000 0000000 0000000			





2 HOUSING SECTION (PRIVATE HOUSEHOLDS) (To Be Completed By The Head Of The Household) **OFFICE CODERS ONLY** H5. In which period was this dwelling built? 01 2010 02 2009 03 2008 04 2005-2007 05 2000-2004 06 1990-1999 07 1980-1989 08 Before 1980 09 Don't Know 010 Not Stated H1. HOUSEHOLD TYPE 00000000000 000000000000 00000000000 00000000000 000000000000 ଡ଼ଡ଼ଡ଼ଡ଼ଡ଼ଡ଼ଡ଼ଡ଼ଡ଼ଡ଼ H6. How many rooms make up this dwelling? (exclude bathrooms, kitchens, hallways and garages from your count) **SECTION 1** 1 2 3 4 5 6 7 8 9 10+ O O O O O O O O O O O 10 +N/S **DWELLING CHARACTERISTICS** 0 H7. How many bedrooms are there? H2. What type of dwelling is this? (bedrooms are used mainly for sleeping, and excludes makeshift and temporary sleeping O 1 Single Detached quarters; count all bedrooms including spares O 2 Single Attached (Dwelling Units Only) not occupied) O 3 Part of a Private Dwelling O 4 Apartment/Flat 10+ N/S O 5 Townhouse 0 0 0 0 0 0 0 0 0 0 0 0 O 6 Dwelling Attached to a Business O7 Other (Specify) H8. How many of the following sources of water H3. What is the construction material of the outer walls? do you utilize? (Shade all that apply) **O** 1 Public Piped into Dwelling O 2 Public Piped into Yard O 3 Private Piped into Dwelling O 4 Private not Piped O 5 Public Stand Pipe O 6 Public Well or Tank O 7 Rain Water System O 8 Bottled Water (Specify) 09 Other (Specify H4. What is the main material used for roofing? H9. What is the main source of your water supply? **O** 1 Sheet/Tile Metal (zinc, aluminum, galvanize) (Shade one only) O 2 Shingle (asphalt) O 1 Public Piped into Dwelling **O** 3 Shingle (wood) O 2 Public Piped into Yard O 3 Private Piped into Dwelling O 4 Concrete - Decking **O** 5 Clay Roof Tiles/Spanish Tiles O 4 Private not Piped O 5 Public Stand Pipe O 6 Other (Specify) O 6 Public Well or Tank Rain Water System **0**7 8 Other (Specify)

Page 10 of 38



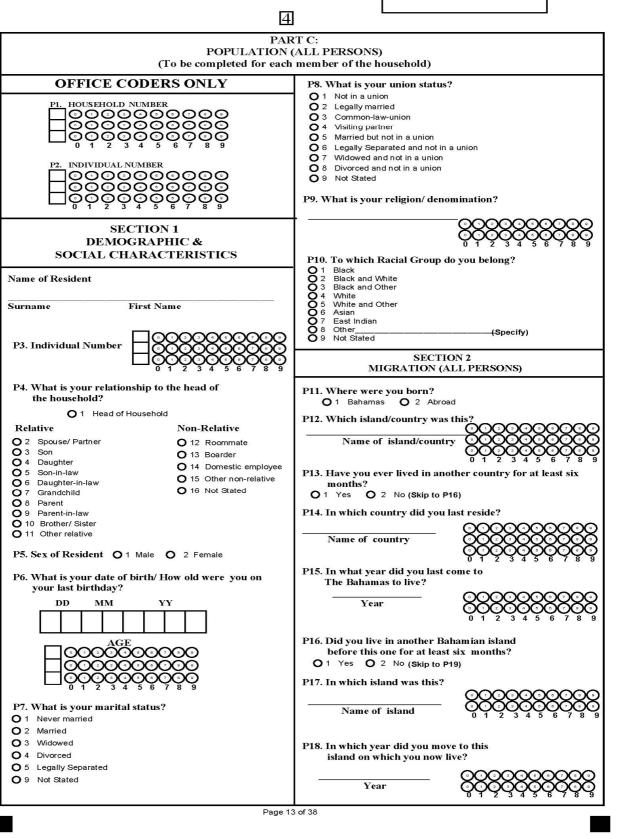
H10. What type of toilet facilities do you have?O 1 Flush Toilet linked to a Public Sewerage System	SECTION 2 TENURE
 O 2 Flush Toilet with Cesspit or Septic Tank O 3 Pit Latrine O 4 Other(Specify) 	
O 5 None (Skip to H12)	 H16. What type of tenure do you hold? O 1 Own Fully (Skip to H17) O 2 Own (Mortgage) (Skip to H16b)
H11. Are these toilet facilities shared by another household?O 1 SharedO 2 Not Shared	 3 Rent 4 Rent Free (Skip to H17) 5 Lease
H12. What do you use to provide light? O 1 Electricity O 2 Generator (Gas) O 3 Oil O 4 Gas O 5 Solar Power	O 6 Other (Specify)
O 6 Other(Specify)	H16 (a). RENTERS/ LEASEES What is your monthly rent? (round amount to the nearest dollar)
 H13. What type of fuel do you use for cooking? (Shade one only) 1 Gas/ Propane 2 Electricity 3 Oil 4 Coal 5 Wood 6 Other (Specify) H14. Which of these appliances do you have at present? (Shade all that apply) 1 Water Heater (electric) 2 Solar Water Heater 3 Air Condition 4 Washing Machine 5 Refrigerator 6 Stove 7 Microwave 8 None H15. How many motor vehicles are owned by members of this household? 1 One 2 Two 3 Three 4 Four or more 5 None 	H16 (b). OWNERS What is your monthly mortgage payment? (round amount to the nearest dollar)
	TION 3 LD INCOME
H17. What was the total household income for the past twelve months? (round amount to the nearest dollar)	$ \begin{array}{c} $
Page 11 of 3	8



							3	
	PART B: EMICRATION (ALL DEPSONS)							
N	M1. Did anyone in this household move abroad to live M2. How many persons moved?							
	between 2000) and 20	10 and are still [If Yes, Continue]		-141		moved	
			[If No, Go To Part	100	(110)			
MOVEI	(M4) Year Moved 01 2010	(M5) Sex 1 M	(M6) Age When Moved	(M7) Marital Status When Moved	(M8) Educational Attainment 1 None	(M9) Occupation When Moved	(M10) Country of Migration	
DUALS	02 2009 03 2008 04 2007 05 2006	2 F	Moveu	1 Never Married 2 Married 3 Widowed 4 Divorced	2 Pre-School/Kindergarten 3 Primary 4 Secondary	Please write the occupation of the	Please write the name of the	
(M3) INDIVIDUALS MOVED	06 2005 07 2004 08 2003			5 Legally Separated 9 Not Stated	5 Post Secondary/Technical/ Vocational (non-tertiary) 6 College/University 7 Other(Specify)	person that moved on the line below.	country migrated to on the line below.	
(W3)	09 2002 10 2001 11 2000				9 Not Stated			
01								
02								
03								
							· · · · · · · · · · · · · · · · · · ·	
04								
05								
						(
06								
						N		
07								

Page 12 of 38







P19. Of what country are you a citizen?	SECTION 4 HEALTH INSURANCE (ALL PERSONS)
Name of country (If not Bahamas Skip to P21) (If not Bahamas Skip to P21)	P27. What type of health insurance coverage do you have? (Not NIB) O 1 Individual O 2 Group O 3 Individual and Group O 4 None
 O 1 Born to Bahamian parent (s) O 2 Born in The Bahamas to Non-Bahamians 	SECTION 5 TECHNOLOGY & COMMUNICATION (ALL PERSONS)
 Adopted by Bahamians 4 Married to a Bahamian Husband 	P28. Do you have access to the Internet?
O 5 Other Naturalization	O 1 Yes O 2 No (Skip to P30) <u>Please Note:</u> Children 0-2 years are to be recorded as having no Internet access at P28.
SECTION 3 DISABILITY (ALL PERSONS)	P29. Where did you use the Internet in the last three months? (give main form of access)
 P21. Do you have a long term disability? O 1 Yes O 2 No (Skip to P27) O 3 Not Stated (Skip to P27) P22. What type of disability do you have? (Shade one only; the main disability) O 1 Sight Only (totally blind, legally blind) O 1 Hearing Only (partially or totally deat, use of hearing aids) 	1 Home 2 Work 3 Educational Institution 4 Public Library 5 Internet Cafe* 6 Cellular Phone/PDA 7 Family or friend's House 8 Other 9 Do not use the Internet 01 Don't Know 011 Not Stated
 3 Speech / Communication Only 4 Learning/ Intellectual (e.g. slowness or difficulty learning) 5 Autism 	SECTION 6 EDUCATION AND CHILDCARE (ALL PERSONS)
 6 Mobility/ Moving (due to absent or impaired limb) 7 Mobility/ Moving (due to localized, paraplegic, quad. paralysis) 8 Gripping (unable to use fingers to grip or handle objects) 9 Mental Disorders 10 Multiple Disabilities (any combination of the above disabilities) 11 Other (Specify) 12 Don't Know 13 Not Stated P23. Does this disability limit your ability to carry	 P30. Are you attending a school or any educational institution now? (Home Schooling included) 1 Yes, Full time (Skip to P32) 2 Yes, Part time 3 No (0 - 5 Years, Continue) 4 No (6 Years and over, Skip to P32) Children 0-2 years, shade option 3 at P30 and continue.
out any activities? O 1 Yes O 2 No (Skip to P25)	CHILDCARE (Children 0 - 5 Years and not attending school)
P24. Which of your activities are affected by your disability? (Shade all that apply) 1 Selfcare (dressing, bathing, etc.) 2 Moving/ Mobility (within the home) 3 Moving/ Mobility (outside the home) 4 School/ Education 5 Employment 6 Social Events 7 Family/ Home life 8 Other(Specify) 9 Not Stated	P31A. How is (N) cared for during regular school hours? 1 By you, your partner/spouse or relative in your home 2 By a childcare provider in your home 3 In another home with 4 or less children 4 In another home with 5 or more children 5 Nursery/Daycare 6 Other
P25. What was the cause of your disability? O 1 From birth O 2 Disease/ illness contracted	(END INTERVIEW FOR PERSONS 0 - 5 YEARS NOT ATTENDING SCHOOL)
 Q 3 Accident (road traffic) Q 4 Accident (other) Q 5 Exposure to toxic substances (gases, chemicals, etc.) 	EDUCATIONAL ATTAINMENT
O 6 Other(Specify) O 7 Not known	 P32. What is the highest level of education that you have obtained up to the present time? O 1 None
P26. How old were you when you became disabled?	0 2 Pre-School/Kindergarten 0 3 Primary 0 1 0 2 0 3 0 4 5 6 0 4 Secondary School 0 7 0 8 9 0 10 0 11 0 12 0 13+ 5 Post Secondary/Technical/Vocational (non-tertiary) 6 College/University 0 1 0 2 0 3 0 4 5+ 7 Other
Page 14	e of 38

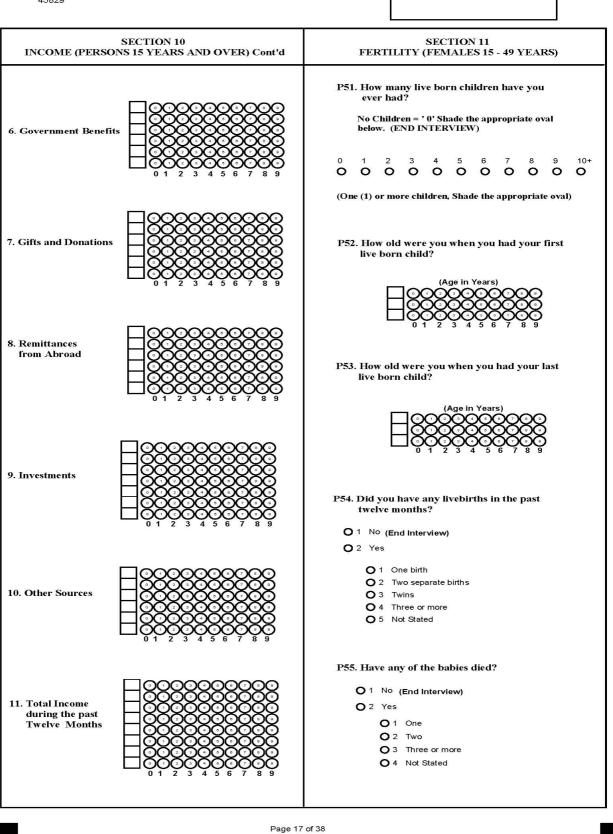


EDUCATIONAL QUALIFICATION	SECTION 7 TRAINING (PERSONS 15 YEARS AND OVER)
 P33A. What is the highest qualification that you have obtained up to the present time? (Exclude Honorary Degrees) 1 None Skip to P34 2 School Leaving Cert./High School Diploma END INTERVIEW FOR PERSONS 0 - 14 YEARS ANSWERING OPTIONS 1 OR 2 3 BJC Pitman 1 RSA Stage 1 Skip to P33B CXC Basic Proficiency CSE Cambridge Jr. School, etc. 4 G.C.E. 'O' Levels BGCSE Pitman Stage 2 & 3 CXC General Proficiency, etc. 5 G.C.E. 'A' Levels Skip to P33B Cambridge Higher School Certificate, etc. International Baccalaureate (IB) Diploma 6 Technical/Vocational Certificate (Skip to P34) 7 Associate Degree 8 Pre-Bachelor Certificate/Diploma 9 Bachelor Degree 10 Post Bachelor Certificate/Diploma 9 Bachelor Degree 11 Professional Certificate/Qualification (university based) 12 Professional Certificate/Qualification (non-university based) 13 Masters Degree 14 Doctorate Degree 	P34. Are you being trained or have been trained for a profession, craft or trade? (main training) 01 Yes 02 No Skip to P39 03 Don't Know P35. What is/was this profession, craft or trade? (Be specific, do not list vague answers.) 01 2 3 4 5 6 7 8 9 P36. What is the status of this training? 01 2 3 4 5 6 7 8 9 P36. What is the status of this training? 01 2 3 4 5 6 7 8 9 P36. What is the status of this training? 01 2 0 0 0 0 0 0 0 0 0 0 0 0 0 0 0 0 0 0
O 15 Other (Specify)	TRANSPORTATION (PERSONS 15 YEARS AND OVER)
P33B. Number of subjects passed $\begin{array}{c} \hline \begin{array}{c} \hline \end{array} \\ \hline \end{array} $ \\ \hline \end{array} \\ \hline \end{array} \\ \hline \end{array} \\ \hline \end{array} \\ \hline \end{array} \\ \hline \end{array} \\ \hline \end{array} \\ \hline \end{array} \\ \hline \end{array} \\ \hline \end{array} \\ \hline \end{array} \\ \hline \end{array} \\ \hline \end{array} \\ \hline \end{array} \\ \hline \end{array} \\ \hline \end{array} \\ \hline \end{array} \\ \hline \end{array} \\ \hline \end{array} \\ \hline \end{array} \\ \hline \end{array} \\ \hline \end{array} \\ \hline \end{array} \\ \hline \end{array} \\ \hline \end{array} \\ \hline \end{array} \\ \hline \end{array} \\ \hline \end{array} \\ \hline \end{array} \\ \hline \end{array} \\ \hline \end{array} \\ \hline \\ \hline \end{array} \\ \\ \hline \end{array} \\ \\ \hline \end{array} \\ \\ \hline \\ \hline \\ \\ \hline \\ \\ \\	P39. What is your main form of transportation? (If family members take turns driving the family vehicle, one must report driver and the others passengers) 0 1 0 2 0 1 0 2 1 Walk 2 2 3 Jitney/Bus 4 Golf Cart 0 5 0 Private Vehicle as a Passenger 0 6 0 Private Vehicle Driver 0 7 0 8 0 Other (Specify)
(vil) Dizig Dizig vivi)	SECTION 9
P33D. In what major/field did you earn this certificate/ diploma/degree?	ECONOMIC ACTIVITY (PERSONS 15 YEARS AND OVER)
Major/Field 000000000000000000000000000000000000	P40. Did you do any work at all for any length of time during the week of <u>April 25-May 1, 2010</u> ? O 1 Yes Skip to P42 O 2 No

Page 15 of 38

45829	
P41. What was your main activity during that week? 0 1 Had a job but did not work (Continue) 0 2 Looked for work during the reference week 0 3 Looked for work during the past 4 weeks 0 4 Did not look but wanted to work, was able and was available during the past 4 weeks 0 5 Voluntary work without pay 6 Home duties 7 Student 8 Disabled 9 Retired	P49. Are/were you self-employed or working for someone else in your main job? O 1 Government Employee O 2 Quasi-Government (BTC, BEC, Water and Sewerage Corp etc.) O 3 Private Employee O 4 Self-Employed with employee/s O 5 Self-Employed without employee/s O 6 Unpaid Family Worker O 7 Other(Specify)
 O 10 Other (Specify) Skip to P45 P42. How many paid jobs did you have during the week of <u>April 25 - May 1, 2010</u>? O 1 One O 2 Two O 3 Three or more O 4 None 	SECTION 10 INCOME (PERSONS 15 YEARS AND OVER) P50. During the past twelve (12) months, did you receive income from
 P43. How many hours did you work on your main job during that week? (For Persons answering "1" at P41, shade "None" at P43 and Skip to P45) 1 None 4 16-32 2 1-8 5 33-44 3 9-15 6 45 & Over (Persons answering P43, Skip to P45) P44. Have you ever worked for at least two consecutive weeks? 1 Yes 2 No (Skip to P50) P45. How means weeks did you work in the part types 	any of these sources? If so, state the amount in the space provided (BS to the nearest whole number eg. 12565.80 = 12566) (Primary Job) 1. Wages, Salary, Commission, Tips, etc.
P45. How many weeks did you work in the past twelve months? O 1 None O 5 27-39 O 2 1-4 O 6 40-48 O 3 5-13 O 7 49-52 P46. What is the name of the com pany/business where you work or for which you last worked? (This question and the following questions refer to main job)	(Secondary Job) (Secondary Job) . Wages, Salary, Commission, Tips, etc. 0. 0. 0. 0. 0. 0. 0. 0. 0. 0. 0. 0. 0. 0
P47. What kind of business or activity takes place there? (Describe the kind of business eg. Retail Store, Primary School, Law Firm, Brewery, etc.)	3. Own Business
P48. What type of work do/did you do? (Describe your job as accurately as possible eg. typist, sales clerk, auto mechanic, civil engineer, taxi driver, etc. If necessary, list main tasks and duries.)	4. Retirement Pension
	5. Old Age Pension
Pag	e 16 of 38





APPENDIX I

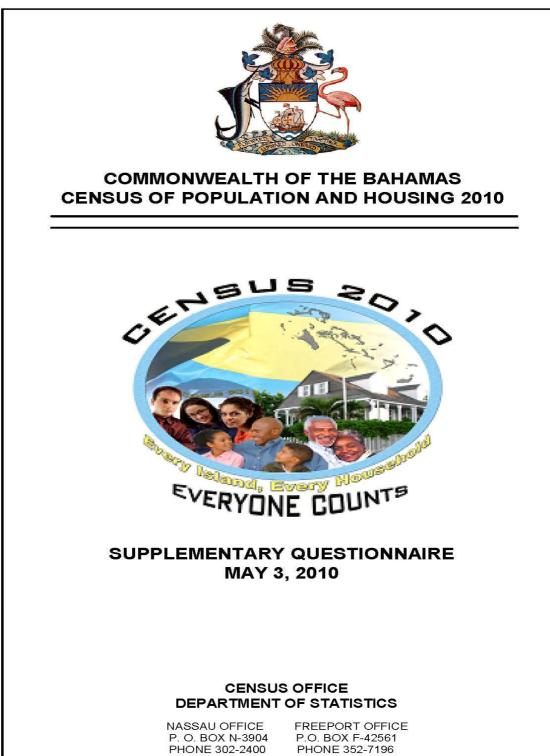
CENSUS DOCUMENTS



3. SUPPLEMENTARY QUESTIONNAIRE





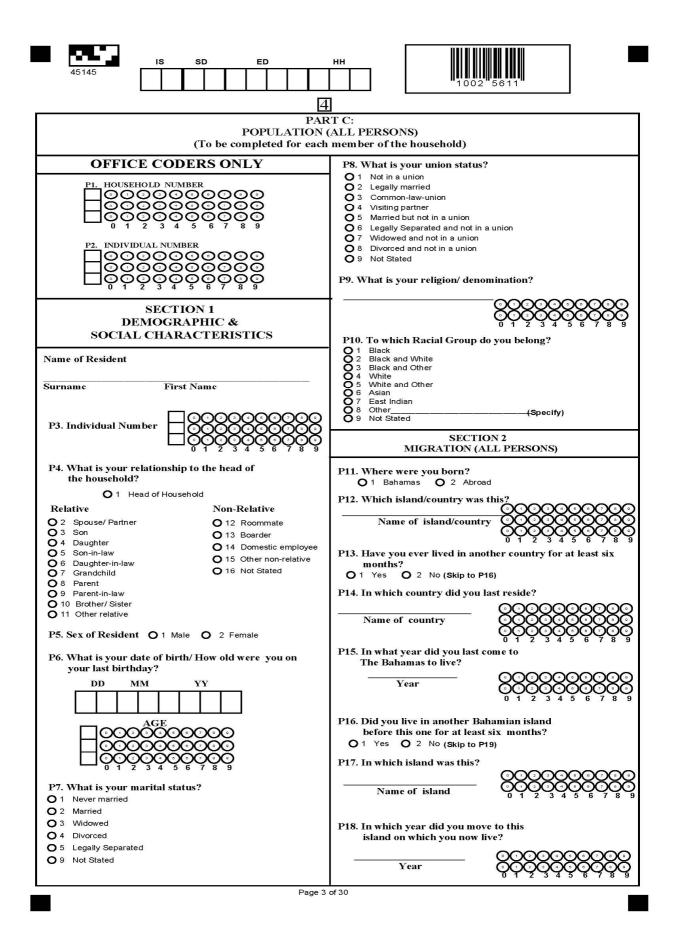






COMMONWEALTH OF THE BAHAMAS CENSUS OF POPULATION AND HOUSING MAY 3, 2010

CONFIDENTIAL	MAY 3, 2010	DEPARTMENT OF STATISTICS
"Any person requ		1973 y Section 9, subsection (1) of the Statistics Act 1973. rns, or to supply particulars under this Act who fails
	INSTRUCTIO	NS
o Use number 2HB pencil	only. (Do not use ink or ballpoint pen.)	o Erase cleanly any mark you wish to change
o Make dark marks that fi	ll the <u>oval</u> completely.	o Make no stray marks .
	$\overset{\text{Incorrect Marks}}{\textcircled{O}} \overset{\otimes}{ \ } \overset{\odot}{ \ } \overset{\odot}{ \ } \overset{\circ}{ \ } \overset{\circ}{ \ } \overset{\circ}{ } \overset{\circ}{$	Correct Mark
IDENTIFYING NUMBER.		IS SD ED HH
NAME OF HEAD OF HOUSE	HOLD	First Name
ADDRESS OF HOUSEHOLD		et Name Town or Settlement
	Island	
	RESULT CODES	
O 1. COMPLETED O 2. PA	RTIALLY COMPLETED O 3. NOT AT HOME	• 4. REFUSED • 5. OTHER(Specify)
ENUMERATOR	NAME	DATE
FIELD SUPERVISOR	NAME	DATE
AREA MANAGER	NAME	DATE
EDITOR	NAME	DATE
CODER	NAME	DATE
26		







P19. Of what country are you a citizen?	SECTION 4 HEALTH INSURANCE (ALL PERSONS)
Name of country (If not Bahamas Skip to P21) (If you are a Bahamian citizen, by what method did you acquire citizenship?	 P27. What type of health insurance coverage do you have? (Not NIB) 0 1 Individual 0 2 Group 0 3 Individual and Group 0 4 None
 O 1 Born to Bahamian parent (s) O 2 Born in The Bahamas to Non-Bahamians 	SECTION 5 TECHNOLOGY & COMMUNICATION (ALL PERSONS)
 Adopted by Bahamians Married to a Bahamian Husband Other Naturalization 	P28. Do you have access to the Internet? O 1 Yes O 2 No (Skip to P30) <u>Please Note:</u> Children 0-2 years are to be recorded as having no Internet access at P28.
SECTION 3 DISABILITY (ALL PERSONS)	P29. Where did you use the Internet in the last three months? (give main form of access)
 P21. Do you have a long term disability? O 1 Yes O 2 No (Skip to P27) O 3 Not Stated (Skip to P27) P22. What type of disability do you have? (Shade one only; the main disability) O 1 Sight Only (totally blind, legally blind) O 1 Hearing Only (partially or totally deaf, use of hearing aids) O 3 Speech/ Communication Only 	0 1 Home 0 2 Work 0 3 Educational Institution 0 4 Public Library 0 5 Internet Cafe' 0 6 Cellular Phone/ PDA 0 7 Family or friend's House 0 8 Other
 Q 4 Learning/ Intellectual (e.g. slowness or difficulty learning) Q 5 Autism 	SECTION 6 EDUCATION AND CHILDCARE (ALL PERSONS)
 6 Mobility/ Moving (due to absent or impaired limb) 7 Mobility/ Moving (due to localized, paraplegic, quad, paralysis) 8 Gripping (unable to use fingers to grip or handle objects) 9 Mental Disorders 10 Multiple Disabilities (any combination of the above disabilities) 11 Other	 P30. Are you attending a school or any educational institution now? (Home Schooling included) 1 Yes, Full time (Skip to P32) 2 Yes, Part time 3 No (0 - 5 Years, Continue) 4 No (6 Years and over, Skip to P32) Children 0-2 years, shade option 3 at P30 and continue. CHILDCARE (Children 0 - 5 Years and not attending school)
 P24. Which of your activities are affected by your disability? (Shade all that apply) 1 Selfcare (dressing, bathing, etc.) 2 Moving/ Mobility (within the home) 3 Moving/ Mobility (outside the home) 4 School/ Education 5 Employment 6 Social Events 7 Family/ Home life 8 Other(Specify) 	P31A. How is (N) cared for during regular school hours? 0 1 By you, your partner/spouse or relative in your home 0 2 By a childcare provider in your home 0 3 In another home with 4 or less children 0 4 In another home with 5 or more children 0 5 Nursery/Daycare 0 6 Other
 O 9 Not Stated P25. What was the cause of your disability? O 1 From birth 	P31B. Do you pay for this childcare service? O 1 Yes O 2 No (END INTERVIEW FOR PERSONS 0 - 5 YEARS NOT ATTENDING SCHOOL)
 2 Disease/illness contracted 3 Accident (road traffic) 4 Accident (other) 	EDUCATIONAL ATTAINMENT
 S Exposure to taxic substances (gases, chemicals, etc.) G Other (Specify) T Not known 	P32. What is the highest level of education that you have obtained up to the present time? O 1 None
P26. How old were you when you became disabled?	O 2 Pre-School/Kindergarten O 3 Primary O 1 O 2 O 3 O 4 O 5 O 6
$\Box \bigcirc \bigcirc$	0 4 Secondary School 0 7 0 8 0 9 0 10 0 11 0 12 0 13+ 0 5 Post Secondary/Technical/Vocational (non-tertiary) 0 6 College/University 0 1 0 2 0 3 0 4 0 5+ 0 7 Other

Page 4 of 30



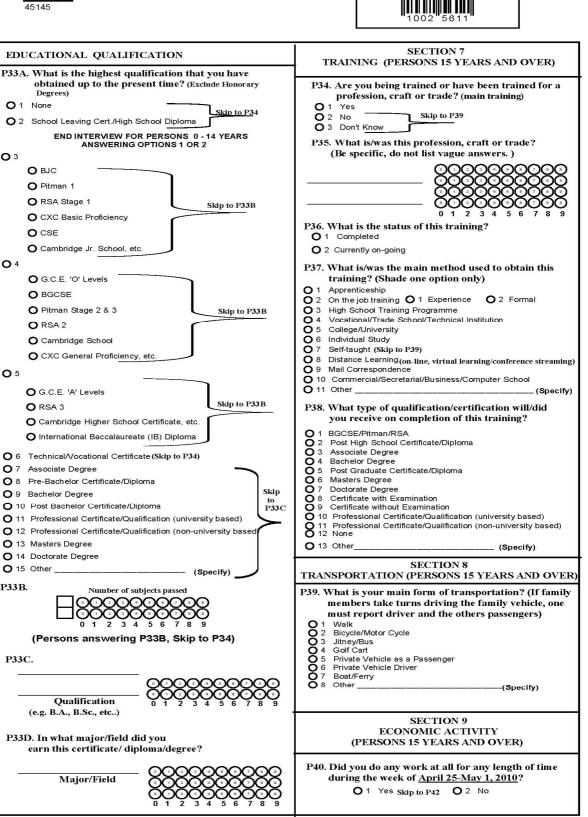
03

O 4

05

P33B.

P33C.

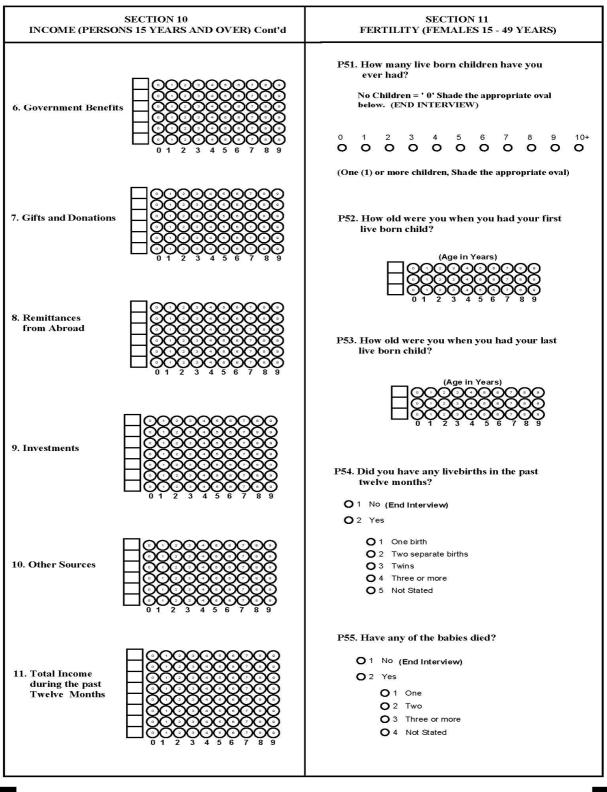


Page 5 of 30

45145	1002 5611
P41. What was your main activity during that week? 01 Had a job but did not work (Continue) 2 Looked for work during the reference week 3 Looked for work during the past 4 weeks 4 Did not look but wanted to work, was able and was available during the past 4 weeks 5 Voluntary work without pay 6 Home duties 7 Student 8 Disabled 9 Retired 10 Other	P49. Are/were you self-employed or working for someone else in your main job? 0 1 Government Employee 0 2 Quasi-Government (BTC, BEC, Water and Sewerage Corp etc.) 0 3 Private Employee 0 4 Self-Employed with employee/s 0 5 Self-Employed without employee/s 0 6 Unpaid Family Worker 0 7 Other
 P42. How many paid jobs did you have during the week of <u>April 25 - May 1, 2010</u>? O 1 One O 2 Two O 3 Three or more O 4 None P43. How many hours did you work on your main job 	SECTION 10 INCOME (PERSONS 15 YEARS AND OVER) P50. During the past twelve (12) months, did you receive income from any of these sources? If so, state the amount in the space provided (B\$ to the nearest whole number eg. 12565.80 = 12566)
during that week? (For Persons answering "1" at P41, shade "None" at P43 and Skip to P45) O 1 None O 4 16-32 O 2 1-8 O 5 33-44 O 3 9-15 O 6 45 & Over (Persons answering P43, Skip to P45) P44. Have you <u>ever</u> worked for at least two consecutive weeks? O 1 Yes O 2 No (Skip to P50)	(Primary Job) 1. Wages, Salary, Commission, Tips, etc. 0 1 2 3 4 5 6 7 8 9
P45. How many weeks did you work in the past twelve months? O 1 None O 5 27-39 O 2 1-4 O 6 40-48 O 3 5-13 O 7 49-52 P46. What is the name of the company/business where you work or for which you last worked? (This question and the following questions refer to main job)	(Secondary Job) 2. Wages, Salary, Commission, Tips, etc. (Secondary Job) (Secondary Jo
P47. What kind of business or activity takes place there? (Describe the kind of business eg. Retail Store, Primary School, Law Firm, Brewery, etc.)	3. Own Business
P48. What type of work do/did you do? (Describe your job as accurately as possible eg. typist, sales clerk, auto mechanic, civil engineer, taxi driver, etc. If necessary, list main tasks and duties.)	4. Retirement Pension 0.1 2
	5. Old Age Pension
Pag	ge 6 of 30







Page 7 of 30

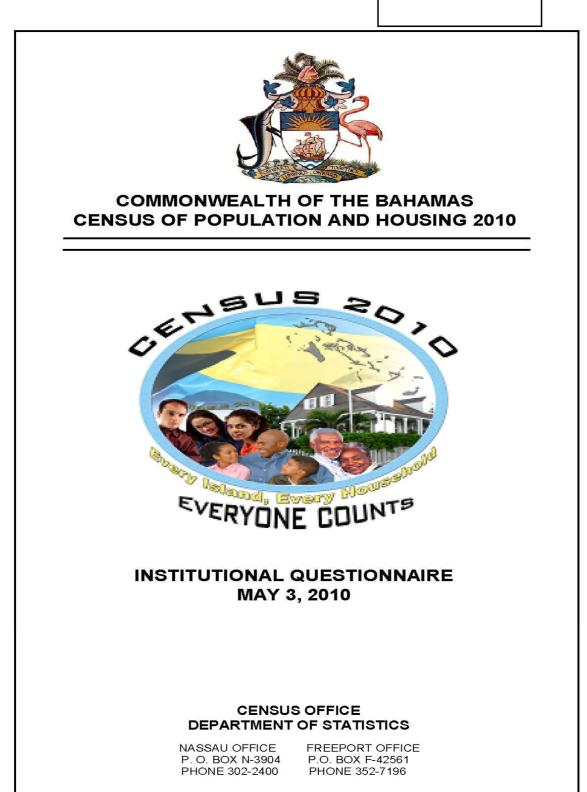
APPENDIX I

CENSUS DOCUMENTS




4. INSTITUTIONAL QUESTIONNAIRE







CONFIDENTIAL



COMMONWEALTH OF THE BAHAMAS CENSUS OF POPULATION AND HOUSING MAY 3, 2010

DEPARTMENT OF STATISTICS

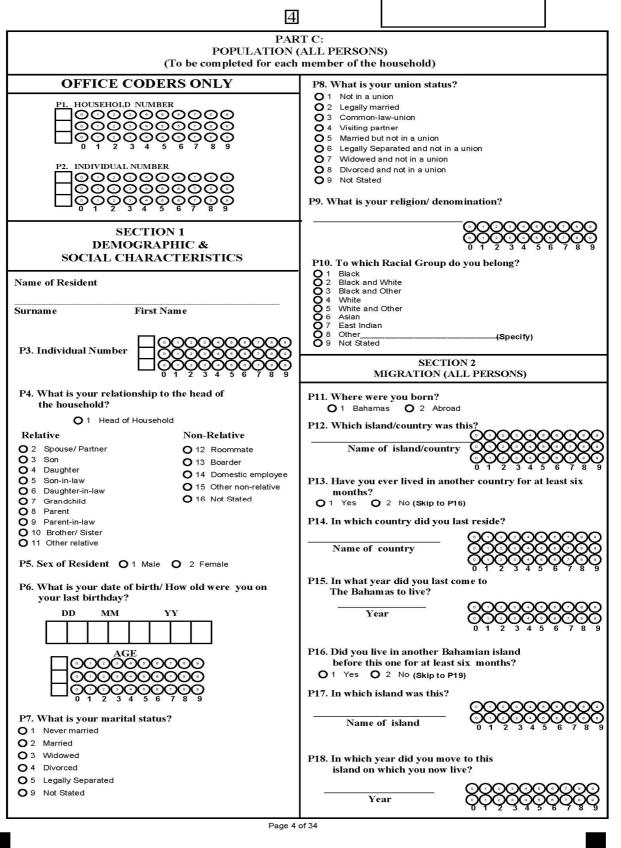
	ish information, estimates, or retu	1973 y Section 9, subsection (1) of the Statistic rns, or to supply particulars under this A	
	INSTRUCTIO	NS	
o Use number 2HB pencil only. (Do not only and the second of the second	ompletely.	o Erase cleanly any mark you o Make no stray marks .	a wish to change
	Ct Marks	Correct Mark	
IDENTIFYING NUMBER		IS SD ED	нн
NAME OF HEAD OF HOUSEHOLD		First Name Settlement/Supervisory Distric	t/Subdivision
_	Island		
O 1. COMPLETED O 2. PARTIALLY CO	RESULT CODES MPLETED O 3. NOT AT HOME	O 4. REFUSED O 5. OTHER	(Specify)
ENUMERATOR NAME	E	DATE	e
FIELD SUPERVISOR NAMI	c	DATE	
AREA MANAGER NAMI	E	DATE	
EDITOR NAMI	E	DATE	,
CODER NAMI		DATE	



56053	
IDENTIFYING NUMBER	
ISLAND	
SUPERVISORY DISTRICT NUMBER	
ENUMERATION DISTRICT NUMBER	
OCCUPIED HOUSEHOLD NUMBER	
NUMBER OF PERSONS IN HOUSEHOLD	
PART A: HOUSING TO BE COMPLETED BY THE HEAD OF THE HOUSEHOLD/RE	FERENCE PERSON
HL1. Give the name/type of this living quarters.	
(e.g. Private dwelling, Private dwelling in Crystal Palace Hotel, Private dwelling on Fox Hill Prison Compound, Private dwelling in Police Barracks, St Francis Convent, etc.)	

Page 3 of 34








P19. Of what country are you a citizen? 	SECTION 4 HEALTH INSURANCE (ALL PERSONS) P27. What type of health insurance coverage do you have? (Not NIB) O 1 Individual O 2 Group O 3 Individual and Group
	have? (Not NIB) O 1 Individual O 2 Group
 P20. If you are a Bahamian citizen, by what method did you acquire citizenship? 1 Born to Bahamian parent (s) 2 Born in The Bahamas to Non-Bahamians 3 Adopted by Bahamians 	O 4 None SECTION 5 TECHNOLOGY & COMMUNICATION (ALL PERSONS)
 O 4 Married to a Bahamian Husband O 5 Other Naturalization 	P28. Do you have access to the Internet? O 1 Yes O 2 No (Skip to P30) <u>Please Note:</u> Children 0-2 years are to be recorded as having no Internet access at P28.
SECTION 3 DISABILITY (ALL PERSONS) P21. Do you have a long term disability? 0 1 Yes 0 2 No (Skip to P27) 0 3 Not Stated (Skip to P27) P22. What type of disability do you have? (Shade one only; the main disability) 0 1 Sight Only (totally blind, legally blind) 0 1 Sight Only (totally blind, legally blind)	P29. Where did you use the Internet in the last three months? (give main form of access) 01 Home 02 Work 03 Educational Institution 04 Public Library 05 Internet Cafe' 06 Cellular Phone/ PDA 07 Family or friend's House 08 Other
 2 Hearing Only (partially or totally deaf, use of hearing aids) 3 Speech/ Communication Only 4 Learning/ Intellectual (e.g. slowness or difficulty learning) 5 Autism 6 Mobility/ Moving (due to absent or impaired limb) 7 Mobility/ Moving (due to localized, paraplegic, quad. paralysis) 8 Gripping (unable to use fingers to grip or handle objects) 9 Mental Disorders 10 Multiple Disabilities (any combination of the above disabilities) 11 Other(Specify) 12 Don't Know 13 Not Stated P23. Does this disability limit your ability to carry out any activities? 	SECTION 6 EDUCATION AND CHILDCARE (ALL PERSONS) P30. Are you attending a school or any educational institution now? (Home Schooling included) 0 1 Yes, Full time (Skip to P32) 0 2 Yes, Part time 0 3 No (0 - 5 Years, Continue) 0 4 No (6 Years and over, Skip to P32) Children 0-2 years, shade option 3 at P30 and continue.
O 1 Yes O 2 No (Skip to P25)	CHILDCARE (Children 0 - 5 Years and not attending school)
P24. Which of your activities are affected by your disability? (Shade all that apply) 0 1 Selfcare (dressing, bathing, etc.) 0 2 Moving/ Mobility (within the home) 0 3 Moving/ Mobility (outside the home) 0 4 School/ Education 0 5 Employment 0 6 Social Events 0 7 Family/ Home life 0 8 Other	P31A. How is (N) cared for during regular school hours? 0 1 By you, your partner/spouse or relative in your home 0 2 By a childcare provider in your home 0 3 In another home with 4 or less children 0 4 In another home with 5 or more children 0 5 Nursery/Daycare 0 6 Other(Specify) P31B. Do you pay for this childcare service? 0 0 1 Yes 0 2 0 1 Yes 0 2 No
P25. What was the cause of your disability? 0 1 From birth 0 2 Disease/ illness contracted 3 Accident (road traffic) 4 Accident (other) 5 Exposure to toxic substances (gases, chemicals, etc.) 6 Other	(END INTERVIEW FOR PERSONS 0 - 5 YEARS NOT ATTENDING SCHOOL) EDUCATIONAL ATTAINMENT P32. What is the highest level of education that you have obtained up to the present time?
P26. How old were you when you became disabled? (Age) OOOOOOOOOOOOOOOOOOOOOOOOOOOOOOOOOOOO	0 2 Pre-School/Kindergarten 0 3 Primary 0 1 0 2 0 3 0 4 0 5 6 0 4 Secondary School 0 7 0 8 9 0 10 0 11 0 12 0 13+ 0 5 Post Secondary/Technical/Vocational (non-tertiary) 6 College/University 0 1 0 2 0 3 0 4 0 5+ 0 7 Other

٦



56053	
EDUCATIONAL QUALIFICATION	SECTION 7 TRAINING (PERSONS 15 YEARS AND OVER)
P33A. What is the highest qualification that you have obtained up to the present time? (Exclude Honorary Degrees) 1 None Stan to P34 2 School Leaving Cert./High School Diploma ENDINTERVEW FOR PERSONS 0 - 14 YEARS ANSWERING OPTIONS 1 OR 2 3 BJC 9 Pitman 1 9 RSA Stage 1 9 CXC Basic Proficiency 9 CSE 9 Cambridge Jr. School, etc. 9 4 9 G.C.E. '0' Levels 9 BGCSE 9 Pitman Stage 2 & 3 9 RSA 2 9 Cambridge School 9 CXC General Proficiency, etc. 9 4 9 G.C.E. '0' Levels 9 BGCSE 9 Pitman Stage 2 & 3 9 RSA 2 9 Cambridge School 9 CXC General Proficiency, etc. 9 5 9 G.C.E. 'A' Levels 9 RSA 3 9 CAC General Proficiency, etc. 9 G.C.E. 'A' Levels 9 RSA 3 9 Cambridge School Certificate, etc. 9 International Baccalaureate (IB) Diploma 9 Bachelor Degree 9 To Post Bachelor Certificate(Skip to P34) 9 Bachelor Degree 9 10 Post Bachelor Certificate(Naip to P34) 11 Professional Certificate/Diploma 9 Bachelor Degree 11 Doctorate Degree 12 Ordersional Certificate/Diploma 9 Bachelor Degree 13 Masters Degree 14 Doctorate Degree 15 Other 15 Other 17 Associate Degree 16 Ottorate Degree 17 Doctorate Degree 18 Doctorate Degree 19 Doctorate Degree 19 Doctorate Degree 19 Doctorate Degree 19 Doctorate Degree 10 Dest Bachelor Certificate/Diploma 10 Post Bachelor Certificate/Diploma 11 Professional Certificate/Diploma 12 Professional Certificate/Diploma 13 Masters Degree 14 Doctorate Degree 15 Other 17 Z 3 4 5 6 7 8 9 (Persons answering P33B, Skip to P34) P33C. 17 Qualification 18 Compared State State Compared State	P34. Are you being trained or have been trained for a profession, craft or trade? (main training) 0 1 Yes 2 No Skip to P39 3 Jon't Know P35. What is/was this profession, craft or trade? (Be specific, do not list vague answers.)
Page	6 of 34

APPENDIX I CENSUS DOCUMENTS GENSUS 2010 EVERYONE COUNTS **5. VACANT QUESTIONNAIRE**







COMMONWEALTH OF THE BAHAMAS CENSUS OF POPULATION AND HOUSING MAY 3, 2010


CONFIDENTIAL

DEPARTMENT OF STATISTICS

		THE STATI	STICS ACT 19	973			
This Census is being "Any person require so shall be guilty of a	ed to furnish inform						
IDENTIFYING N	UMBER		IS.	SD.	ED.		DWELLING NO.
ADDRESS OF							
DWELLING UNI	I House No.	Street I	Name	5	Settlement/S	Supervisor	y District/Sub-div
	а .	Island	1				
ENUMERATION	DISTRICT						
DWELLING UNI	T NUMBER						
TYPE OF DWELLING	3 UNIT						
1. SINGLE DE	TACHED	3. PART OF DWELLI	A PRIVATE NG		5. TOWN	HOUSE	7. OTH
2. SINGLE ATT (Dwelling Uni		4. APARTM	IENT/ FLAT		6. DWEI BUSI		ITACHED TO A
STATUS OF PRIV	ATE VACANT	DWELLING					
1. WINTER RE 2. SECONDAR	ESIDENCES Y RESIDENCE(DON	MESTIC)			. FOR REI . FOR SAI		
5. OTHER			(Specify)				
ENUMERATOR	NAME				DATE	:	
FIELD SUPERVISOR	NAME				DATI	E	
	NAME				DAT	E	
AREA MANAGER							
	NAME				DATE	2	

APPENDIX II

2010 CENSUS OF POPULATION AND HOUSING



CONCEPTS AND DEFINITIONS

APPENDIX II

2010 CENSUS OF POPULATION AND HOUSING

CONCEPTS AND DEFINITIONS

Concepts and Definitions

The concepts and definitions on which the Census questions were based were in compliance with the guidelines established by the Regional Census Coordinating Committee (CRCC). This was to allow for comparability at both the regional and international levels as well as with earlier census results.

1. Census Day

Census Day was Monday, May 3, 2010. This was the reference day and therefore, all questions on the questionnaire (excluding the economic activity and fertility) referred to the circumstances existing on this particular day. Field enumeration began on Tuesday, May 4th.

2. Record of Visits

This is the record of the list of households and the composition of these households which was kept by the enumerator. It also serves as a register of all households, business places and institutions in The Bahamas. This register is used as a frame for the designing of Household and Business Surveys carried out in the intercensal years.

3. Population

The Total Population consisted of the following:

- (i) Persons in their usual place of residence on Census Day e.g. family members, lodgers and live-in employees
- (ii) Persons who were temporarily away on a business trip, on vacation or away at school or university
- (iii) Persons in hospitals or other institutions
- (iv) Newborn babies in hospital (born by Census Day May 3^{rd})
- (v) Persons with no fixed place of abode
- (vi) Bahamians serving in the diplomatic corps who were resident abroad
- (vii) Spouses who worked on another island but come home periodically.

4. Supervisory District

A geographical area (synonymous with the 2010 political boundaries) for which data were collected. These geographical areas consist of smaller areas called enumeration districts.

5. Household

The term 'household' refers to a person or group of persons who live in a private dwelling unit. The concept of "household" is based on the arrangements made by persons individually or in groups for providing themselves with food and other essentials for living. Anyone of the following may constitute a household.

- (i) a person living alone
- (ii) one or more family(ies) with or without lodgers or servants
- (iii) a group of unrelated persons living together
- (iv) occupants of an institution, hotel, convent, etc.

6. Head or Reference Person of Household

This is the person who was acknowledged by the interviewee and other members of the household to be the head of the household.

7. <u>Family</u>

For Census purposes, the following constitutes "Families":

ALL MEMBERS RELATED:

- Married couple, with or without child/ children (The children may be of one or both parents as long as these children are <u>not</u> married, nor separated, nor living with a partner, nor do they have any children living in the same household).
- Unmarried couple (common law union), with or without children
- Mother with child/ children

- Father with child/ children
- Adult child/ children with live-in parent(s) <u>only</u>; (adult child is not married, not separated nor living with a partner. However, he/she can be divorced.)
- Adult child/ children with live-in parent(s) with other related persons under 18 yrs old (These related persons under 18 years old will be considered as dependents of child/children).
- Other adult relatives living with a child/ children under 18 yrs old. (i.e. grandparents with guardianship of minors; Aunt/ Uncle with a niece/ nephew under 18 yrs; Adult siblings with guardianship of younger siblings under 18 yrs, etc)
- Other relatives living together, none of whom constitute a family nucleus (all 18 yrs and older) siblings only.

NOT ALL MEMBERS RELATED:

- Adult child with live-in parent(s) with other persons under 18 yrs old; (some or none are related to the nucleus, i.e. the family reference person or the live-in parent)
- Adult living with other persons under 18 yrs old; (all or some are non relatives).

8. Marital Status

"Marital Status" is the personal legal status of each individual in relation to the marriage laws or customs of The Bahamas. The marital status options were as follows:-

Never married: a person who is single and has never been legally married.

Married: a person whose marriage has gone through a legal marriage ceremony in accordance with the law.

Widowed: the individual was legally married but his/her spouse has died.

Divorced: the individual was legally married but has gone through legal proceedings for the marriage to be officially dissolved.

Legally separated: applies to a married couple living apart as a result of the decision of the court or legal system of the country.

9. Union Status

Union Status is the type of relationship that a man or woman was currently engaged in at the time of the census. The information obtained provides for further study on family formations, that is, how families are formed, the type of relationships children are born into and how children are being cared for in the home. The options were as follows:

Not in a union: the individual is not living with a partner, nor has he/she ever been legally married.

Legally Married: refers to a union in which an individual is currently living with the spouse to whom he/she is legally married to. Exceptions:

- (i) spouses who are temporarily apart for work purposes or other unavoidable circumstances
- (ii) Migrants who are residing in The Bahamas but their spouse lives in another island/country.

Common-law Union: the partners share a common household even though the union has not been established by a legal process. This union/ relationship has nothing to do with the individual's marital status.

Visiting Partner: refers to both males and females 15 years and older who have fathered or had child/ren in the last 12 months prior to Census Day. During the 12 month period that the child/ren were conceived, the parent was not currently living with a spouse or partner.

Married but not in a union: this person has been legally married but is currently living without a spouse/partner.

Legally separated and not in a union: this type of relationship/union refers to a person who has been married but is legally separated and is currently living without a partner.

Widowed and not in a union: this person has been legally married but due to the death of the spouse, they are widowed and is currently living without a partner.

Divorced and not in a union: this person was legally married but is currently legally divorced and is presently living without a partner.

10. Total Household Income

This is the aggregate income of all members of the household from all sources, which was earned, gained or obtained during the past 12 months. This includes income from wages and salaries, as well as income from property or other investments, private educational scholarships, pensions, welfare, alimony, child support, etc.

11. Building Unit

A building is any independent, free-standing structure comprising of one or more rooms or other spaces, covered by a roof and usually enclosed within external walls which extend from the foundation to the roof.

A building may be used or intended for residential, commercial or industrial purposes or for the provision of services. It may therefore be a factory, shop, detached dwelling, apartment building, shopping centre, church, repair shop, etc.

12. Dwelling Unit

To be classified as a dwelling, living quarters must be structurally separate and must have a private entrance either from the outside or from a common hall, lobby or stairway inside the building. The entrance must be one that can be used without passing through anyone else's living quarters.

Examples of dwellings are:-

- (1) Single Detached/ Single house
- (2) Single Attached (Dwelling units only)
 - (a) each half of a duplex, triplex, etc
 - (b) a large building that has been structurally sub-divided to contain more than one housing unit.E.g. A large house which has been converted into several units.
- (3) **Part of a Private Dwelling:** a self-contained private dwelling which has been partitioned off from other spaces in a single house.
- (4) **Apartment/Flat (dwelling units only):** this type is usually found one on top of the other, that is, the floor of one is the roof of the other.
- (5) **Townhouse:** this is a self-contained unit (usually in blocks of units) with separate legal title to ownership. They may stand alone or attached (joined to another townhouse).
- (6) **Dwelling attached to a Business:** a dwelling or dwellings adjoining a store or other commercial unit.
- (7) **Other:** Any type of living quarters which does not easily fit into any of the groups outlined above. For example, boat, bus, trailer, etc.

13. Types of Living Quarters

For Census purposes, dwellings were divided into two (2) main groups as follows:

- (i) **PRIVATE DWELLINGS** are those in which a family or other small group of individuals reside, such as a single house, apartment/flat, or townhouse.
- (ii) COLLECTIVE DWELLINGS included such special types of dwellings as hotels, institutions (e.g. hospitals, the prison, military barracks, convents, children and old folks' homes, etc) and other group quarters in which fairly large numbers of unrelated persons are likely to reside.

14. The Status of Dwellings

Dwellings can be categorized as follows:

- 1. <u>OCCUPIED</u> -- during the period of the census, persons were currently living in the dwelling unit.
- 2. <u>VACANT</u> -- any dwelling unit which is suitable for occupancy but was unoccupied at the time of the census.

15. Status of Vacant Dwellings:-

- 1. Winter Residences: private dwellings that are owned by persons from abroad.
- 2. Secondary Residences (Domestic): private dwellings that are owned by Bahamians.
- **3. For Rent:** private dwellings which are "For Rent".
- 4. For Sale: private dwellings which are "For Sale".
- 5. Other: included seasonal vacancies such as vacation or holiday homes, time-share units and seasonal workers' quarters/complexes (dwellings used to house temporary residents/workers of a project).

16. Types of Tenure

Tenure refers to the right or title by which a dwelling is occupied. The types of tenure are as follows:-

Owned fully: means that the dwelling is fully paid for i.e. no mortgage/claim exists for the dwelling.

Owned (mortgage): a dwelling which is not fully paid for such as one which has a mortgage or some other claim to it.

- **Rent:** the dwelling does not belong to any member of the household and payments are made monthly for occupancy of the dwelling unit.
- **Rent Free**: no member of the household pays rent for occupancy of the dwelling. The dwelling is provided free of charges, whether or not in return for services rendered e.g. parsonage or government housing.
- **Lease:** a contract in which a dwelling is being used or occupied; an option of buying may or may not exist. Usually, the total sum and time period are stipulated in the contract.
- **Other:** any other type of tenure not listed above. An example "squatting" wherein households were found occupying a dwelling unit without permission of the owner and without any rights to the dwelling.

17. Shelter Cost

The cost of occupying a dwelling unit is regarded as the shelter cost. In the case of units owned (mortgage), it is the monthly mortgage payments; in the case of rented units, it is the monthly rent and lease, it is the yearly leased payments, etc.

18. Water Supply

Piped Water

"Piped water" is water which is piped into the dwelling or yard and can be controlled by a tap.

Public Piped: water that is piped through public mains or is obtained from any other public source (e.g. well, tank, etc) outside the private lot on which the dwelling is situated.

Private Piped: water that is piped from a private well, spring or other private source located on the property on which the dwelling is situated.

Not Piped Water

Water is not piped into the yard or dwelling unit.

Public Not Piped: can either be a public well or tank at a central location in the community that is accessible to everyone or a public standpipe or hand pump on the side of the road.

Private not Piped: this water source is usually a well that is owned by the householder and is situated on the private property.

19. Economically Active Population

The economically active population is that segment of the population, fifteen years of age and over, engaged in or willing and able to be engaged in the production of goods and services. It is composed of those persons with jobs – the employed, and those persons without jobs but who were engaged in some job-seeking activity four weeks prior to the census. Included in this population were:-

- (i) Persons who had jobs and were at work during the reference week.
- (ii) Persons who had jobs but were absent from work during the reference week because of illness, vacation, labor disputes, weather conditions, etc.
- (iii) Persons who at the time of the enumeration had never worked before and were actively seeking work during the reference week.
- (iv) Persons who had previously worked, however, at the time of the enumeration, were not working but were actively seeking work during the reference week.

Groups (i) and (ii) constitute the employed labor force and groups (iii) and (iv) represent the unemployed labor force.

20. Non – Economically Active Population

The non-economically active population is that portion of the population fifteen years of age and over who were not engaged in the production of goods and services during the census reference week; nor were they seeking to be engaged during the four weeks prior to census reference week. This population included the following groups of persons:-

(i) **Homemakers** – persons who during the reference week were engaged in general housekeeping duties (within their own homes) for which they did not receive pay.

- (ii) **Students** persons who were attending an educational institution on a full time basis during the reference week.
- (iii) **Retirees** persons who had terminated their employment and were not seeking work during the reference week.
- (iv) **Disabled** persons who were incapacitated in some form and therefore were unable to work or seek work during the reference week.
- (v) Other persons receiving public aid or private support and others not falling into any of the above categories.

21. <u>Type of Industry</u>

This refers to the type of work in which the individual was primarily engaged during the 12 months preceding census.

22. Type of Occupation

This is the type of work which was performed by the individual during the 12 months prior to the census and refers to his main job.

APPENDIX III

2010 CENSUS OF POPULATION AND HOUSING



BOUNDARY DESCRIPTIONS FOR SUPERVISORY DISTRICTS

APPENDIX III

2010 CENSUS OF POPULATION AND HOUSING

BOUNDARY DESCRIPTIONS FOR SUPERVISORY DISTRICTS

NEW PROVIDENCE

01 YAMACRAW

Bounded on the North by Prince Charles Drive; on the East by Milton Street, Falcon Crest, Meadows Way, Meadows Boulevard, Meadows Close, Falcon Crest, Cumberland Place to Yamacraw Hill Road; on the South to an Unnamed Road east of Saint Andrew Beach to its terminus to an imaginary line that extends to the sea; along the coast line to the high water mark that meets an imaginary line on the West of Marigold Farm Road, Lumumba Road, Fox Hill Road, Yamacraw Hill Road, Commonwealth Boulevard, Malaysia Way, Saint Vincent and Commonwealth Boulevard.

02 ELIZABETH

Bounded on the North by Pine Barren Road and Prince Charles Drive; on the East by Commonwealth Boulevard, St. Vincent Avenue, Malaysia Way, Commonwealth Boulevard, Yamacraw Hill Road and Fox Hill Road; on the South by Lumumba Road; and on the West by Marigold Farm Road, Joe Farrington Road, Sea Breeze Boulevard, Bay Lily Drive and Sea Breeze Drive.

03 SAINT ANNES

Bounded on the North, East and South by the sea; on the West by an imaginary line that extends to the terminus of an Unnamed Road (east of Saint Andrew Beach), Yamacraw Hill Road, Cumberland Place, Falcon Crest, Meadows Close, Meadows Boulevard, Meadows Way, Falcon Crest, Milton Street, Prince Charles Drive, Sherwood Drive, Camperdown Drive, an imaginary line that extends to Curtis Close and Fox Hill Road.

04 FOX HILL

Bounded on the North by Bernard Road, Cockburn Street, Step Street, Fox Hill Road, Curtis Close and an imaginary line that extends to Camperdown Drive; on the East by Sherwood Drive; on the South by Prince Charles Drive, Pine Barren Road, an imaginary line that extends to Sea Breeze Drive; and on the West by an imaginary line that extends to Spring Terrace, Winters Drive to Prince Charles Drive to Jean Street and Hill Side Park Road.

05 MONTAGU

Bounded on the North by the Sea (including Paradise Island); on the East by Fox Hill Road, Step Street and Cockburn Street; on the South by Bernard Road; and on the West by Village Road and to the prolongation of Greenwood Road an imaginary line that extends to the terminus of Perth Street to an imaginary line that extends to Highland Terrace, Shirley Street and Armstrong Street.

06 SEA BREEZE

Bounded on the North by Prince Charles Drive; on the East by Winters Drive, Spring Terrace, an imaginary line that extends to Sea Breeze Drive, Bay Lily Drive, Sea Breeze Boulevard, Joe Farrington Road and Marigold Farm Road to its terminus; on the South by the sea; on the West by an imaginary line that extends to Buttonwood Avenue, Brazilita Street, Acacia Street, Pinewood Drive, Saffron Street, Sequoia Street, an Unnamed Road, North Alexandria Boulevard, East Alexandria Boulevard and its terminus, an imaginary line that extends to Freeman Smith Subdivision Road and Saint Michael Road.

07 MARATHON

Bounded on the North by Park Gate Road; on the East by Village Road, Bernard Road, Hill Side Park Road and Jean Street; on the South by Prince Charles Drive, Saint Michael Road, and Soldier Road; and on the West by Lady Slipper Avenue to its terminus, an imaginary line that extends to New Covenant Close, East West Highway, Robinson Road, Claridge Road, Balfour Avenue, Pinedale Street, Wulff Road, Kemp Road, Kingston Street, Elizabeth Street, Barbara Street, Edward Street and an imaginary line that extends to Park Gate Road.

08 SAINT THOMAS MOORE

Bounded on the North by the sea; on the East by Armstrong Street, Shirley Street, Highland Terrace to its terminus, an imaginary line that extends to the terminus of Perth Street, an imaginary line that extends to Village Road, the prolongation of Greenwood Road, Park Gate, an imaginary line that extends to Edward Street, Barbara Street, Elizabeth Street, Kingston Street, Kemp Road; on the South by Wulff Road; on the West by Mount Rose Avenue, Wilton Street, Mount Royal Avenue, Fifth Terrace, Collins Wall, an imaginary line that extends to Shirley Street and Deveaux Street.

09 FARM ROAD AND CENTERVILLE

Bounded on the North by the Sea; on the East by Deveaux Street, Dowdeswell Street, School Lane, Shirley Street to the continuation of Collins Wall, an imaginary line that extends to Fifth Terrace, Mount Royal Avenue, Wilton Street, Mount Rose Avenue; on the South by Wulff Road, Collins Avenue, Plantol Street, East Street; and on the West by Market Street, Lewis Street and East Street.

10 ENGLERSTON

Bounded on the North by Plantol Street; on the East by Collins Avenue, Wulff Road, Pinedale Street, Balfour Avenue and Claridge Road, Robinson Road, East West Highway, New Covenant Close and Lady Slipper Avenue; on the South by Frangipani Avenue, Chenille Avenue, and Marrow Lane; on the West by East Street.

11 GARDEN HILLS

Bounded on the North by Tonique Williams Darling Highway, Yellow Elder Way, Graham Drive; on the East by Blue Hill Road, Orange Blossom Avenue, Poppy Avenue, East Street, Marrow Lane, Chenille Avenue, Frangipani Avenue, Lady Slipper Avenue, Soldier Road and Emmanuel Drive; on the South by Malcolm Road, Blue Hill Road, and Carmichael; on the West by Shrimp Road, Adderley Terrace, Canterbury Road, to an imaginary line that extends to Maes Court, Hamster Road, Faith Avenue, Fire Trail Road to an imaginary line that extends to Knowles Drive.

12 KENNEDY

Bounded on the North by Malcolm Road, Kennedy Subdivision Road and Soldier Road and St Michael Road; on the East by Freeman Smith Subdivision Road, to an imaginary line that extends to East Alexandria Boulevard; on the South by North Alexandria Boulevard, Bedford Avenue, Windsor Place Road, Jumbay Street, Willow Tree Avenue, Wise Men Avenue, Bay Geranium Avenue, Jacaranda Street, Thatch Palm Avenue and Sappodilla Boulevard; and on the West by East Street.

13 SOUTH BEACH

Bounded on the North by Cowpen Road, Zion Boulevard, Bamboo Boulevard; on the East by Poinciana Avenue, Pinecrest Drive, Brazilita Street and an Unnamed Road; on the South by the Sea; on the West by an imaginary line that extends to Marshall Road.

14 BAIN AND GRANTS TOWN

Bounded on the North by the Sea, (Marlborough Street, Woods Rodgers Walk); on the East by East Street, Lewis Street, Market Street, Wulff Road, Blue Hill Road; on the South by an imaginary line that extends from Cordeaux Avenue to Moss Road; on the West by Thompson Boulevard, Nassau Street, Cambridge Street and Augusta Street.

15 ST. CECLIA

Bounded on the North by Wulff Road; on the East by East Street; on the South by Poppy Avenue, Orange Blossom Avenue to an imaginary line that extends to Blue Hill Road; on the West by Blue Hill Road.

16 GOLDEN GATES

Bounded on the North by Carmichael Road, Blue Hill Road, Malcolm Road, Emmanuel Drive and Soldier Road; on the East by Kennedy Subdivision Road; on the South by Malcolm Road, Sisal Road East, Sisal Road West, Blue Hill Road and St. Vincent Road; on the West by Shad Street, Mermaid Boulevard, Saxon Street, Golden Gates Straight Court, Cedar Way, Tamarind Way West, Acadian Way and Antigua Street.

17 BAMBOO TOWN

Bounded on the North by Sisal Road West, Sisal Road East and Malcolm Road; on the East by East Street, Sappodilla Boulevard, and Thatch Palm Avenue; on the South by Bamboo Boulevard, Zion Boulevard and Cowpen Road; on the West by Faith Avenue, St. Vincent Road and Blue Hill Road.

18 PINEWOOD

Bounded on the North by Jacaranda Street, Bay Geranium Avenue, Wise Men Avenue, Jumbay Street, Windsor Place Road, Bedford Avenue; on the East by Alexandria Boulevard, Sequoia Street, Saffron Street, Pinewood Drive and Acacia Street; on the South by Brazilita Street, Pigeon Plum Street and Pinecrest Drive; on the West by Poinciana Avenue, Bamboo Boulevard, Thatch Palm Avenue.

19 BLUE HILLS

Bounded on the North by John F Kennedy Drive, Theodora Lane and Tonique Williams Darling Highway; on the East by Knowles Drive to an imaginary line that extends to Allen Close, Fire Trail Road, Faith Avenue, Hamster Road, Maes Court, to an imaginary line that extends to Canterbury Road, Adderley Terrace, Shrimp Road; on the South by Carmichael Road; on the West by Gladstone Road.

20 CARMICHEAL

Bounded on the North by Carmichael Road; on the East by Antigua Street, an imaginary line that extends to Mermaid Boulevard West, Tamarind Way West, Cedar Way, Golden Gates Straight Court, Saxon Street, Shad Street, St. Vincent Road, and Faith Avenue; on the South by Cowpen Road; on the West by to an imaginary line that extends to Montgomery Avenue, Great Britain Street and Bahamas Boulevard.

21 GOLDEN ISLES

Bounded on the North by Carmichael Road; on the East by Bahamas Boulevard, Great Britain Street, Montgomery Avenue and an imaginary line that extends to Cowpen Road, Marshall Road and to an imaginary line that extends to the Sea; on the South by the Sea; on the West by an imaginary line that extends to Coral Boulevard East and Coral Harbour Road.

22 FORT CHARLOTTE

Bounded on the North by the Sea; on the East by an imaginary line that extends to Augusta Street, Cambridge Street, Nassau Street, Thompson Boulevard; on the Southwest by Hawthorne Road; on the West by Farrington Road, Tedder Close (Sunrise Paradise property) to its terminus, an imaginary line that extends to an Unnamed Road, Churchill Avenue, Constitution Drive, an imaginary line that extends to Watch Tower Bible Society eastern boundary wall, an imaginary line that extends to Ferguson Road, West Bay Street to an imaginary line that extends to the sea. (Including Arawak Cay, Long Cay, Silver Cay and all cays up to North Cay.)

23 MT. MORIAH

Bounded on the North by John F Kennedy Drive, Thompson Boulevard and an imaginary line that extends from Moss Street to Blue Road; on the East by Blue Hill Road; on the South by Graham Drive, Yellow Elder Way, Tonique Williams Darling Highway; on the West by Christie Avenue, McKinney Avenue, Anson Road, Eneas Avenue, Lancaster Road and Christie Avenue.

24 CLIFTON

Bounded on the North by the Sea; on the East by an imaginary line that extends to West Bay Street, an Unnamed Road, Westridge Drive, Atlantic Drive, an Unnamed Road, John F Kennedy Drive, International Airport Road, Coral Harbour Road Adelaide Road, Carmichael Road and Coral Harbour Road; on the South by the Sea; on the West by the Sea (Clifton Bluff, Lyford Cay).

25 KILLARNEY

Bounded on the North by the Sea; on the East by an imaginary line that extends to West Bay Street, Ferguson Road, an imaginary line that extends to Watch Tower Bible Society eastern boundary wall, Constitution Drive, Church Hill Avenue, an Unnamed Road, an imaginary line that extends to Tedder Close (Sunrise Paradise property), Farrington Road, Hawthorne Road, Thompson Boulevard, John F. Kennedy Drive, Christie Avenue, Lancaster Road, Eneas Avenue, Anson Road, McKinney Avenue, Christie Avenue, Tonique Williams Darling Highway, Theodora Lane, John F. Kennedy Drive, Gladstone Road; on the South by Carmichael Road; on the West by Coral Harbour Road, International Airport Road, John F. Kennedy Drive, an Unnamed Road, Atlantic Drive, Westridge Drive, West Bay Street and an imaginary line that extends to the Sea.

GRAND BAHAMA

26 WEST END

Bounded on the North by the Sea; on the East by an imaginary line that extends southwardly to a stone wall immediately west of the Zion Baptist Church in Jones Town and continuing along this stone wall, Queen Elizabeth Highway, Wood Dove Road and an imaginary line that extends from Wood Dove Road to the Sea; on the South and West by the Sea.

27 EIGHT MILE ROCK

Bounded on the North by the Sea; on the East by Hawksbill Creek, an imaginary line that extends eastwardly to Regent Street, Regent Street, Churchill Drive, Bond Street, Royal Scot Drive, Queens Boulevard, Queens Way, Devon Court, Queens Cove Drive, Grand Bahamian Way, Queens Highway, West Sunrise Highway and an imaginary line that forms the western boundary of Bahamia Subdivision and the eastern boundary of the Hunters Settlement and extending out to the sea; on the South by the Sea; and on the West by an imaginary line that extends from the sea northwardly to Wood Dove Road, Wood Dove Road, Queen Elizabeth Highway, a stone wall immediately west of the Zion Baptist Church and continuing by an imaginary line out to the sea.

28 PINERIDGE

Bounded on the North by the Sea; on the East by an unnamed road extending southwardly from the sea to Queens Highway, Queens Highway, Balao Road, East Settlers Way and Coral Road; on the South by Ponce De Leon Drive, Adventurers Way, John Wentworth Avenue, Cadwallader Jones Drive, Santa Maria Avenue, John Maxwell Street and Queens Highway; and on the West by Hawksbill Creek, Queens Cove Drive, Devon Court, Queens Way, Queens Boulevard, Royal Scot Drive, Bond Street, Churchill Drive, and Regent Street.

29 LUCAYA

Bounded on the North by Queens Highway, John Maxwell Street, Santa Maria Avenue, Cadwallader Jones Drive, John Wentworth Avenue, Adventurers Way and Ponce De Leon Drive; on the East by Coral Road, Royal Palm Way and Sea Horse Lane; on the South by the Sea; and on the West by an imaginary line that extends from the sea and forms the western boundary of Bahamia Subdivision and the eastern boundary of the Hunters Settlement, West Sunrise Highway and Grand Bahamian Way.

30 MARCO CITY

Bounded on the North by Adventurers Way, Ponce De Leon Drive, Coral Road, East Settlers Way, Balao Road, Grand Bahama Highway, an unnamed road that extends southwardly from the sea and the Sea; on the East by an imaginary line that extends from the sea to Churchill Drive and Churchill Drive; on the South by East Sunrise Highway; and on the West by East Beach Drive, Poinciana Drive and Frobisher Drive.

31 HIGH ROCK

Bounded on the North by East Sunrise Highway, Churchill Drive and the Sea; on the East and South by the Sea; and on the West by Sea Horse Lane, Royal Palm Way and Coral Road; including Sweetings Cay and all adjacent cays east and southeast of Grand Bahama mainland.

ABACO

32 NORTH ABACO

Including all settlements of North Abaco as far south as Murphy Town and Dundas Town; and including all that area of Marsh Harbour bounded on the South by Harbour Road, Bay Street, Crockett Drive, Forest Drive and an imaginary line that forms the northwestern boundary of Government Subdivision and extends out to the western coast of Abaco; also including all islands and cays situated northwestwardly and northeastwardly of Great Abaco and Little Abaco from Walkers Cay to Hog Cay to Spanish Cay, Ambergris Cay to Green Turtle Cay and as far south as Whale Cay and including Little Jerry Cay and all Cays within two miles of the southern shores of the island.

33 SOUTH ABACO

Including all that area of Marsh Harbour bounded on the North by an imaginary line that extends from the west coast of Abaco and forms the northwestern boundary of Government Subdivision, Crockett Drive, Bay Street and Harbour Road; including all settlements south of Marsh Harbour and as far south as Sandy Point and Hole in the Wall; also including all islands and cays situated eastwardly and westwardly of Abaco from Guana Cay to Elbow Cay, Lynard Cay and all islands and cays west of Great Abaco including Moores Island and Gorda Cay.

ANDROS

34 NORTH ANDROS & BERRY ISLANDS

Including the following settlements of North Andros: Red Bays, Morgans Bluff, Lowe Sound, Nicholls Town, Conch Sound, Johnson Hill, San Andros, Mastic Point, Owens Town and Stafford Creek, Blanket Sound, Staniard Creek, Love Hill.

Including the Berry Islands and the Joutler Cays.

35 SOUTH ANDROS

Including Blanket Sound, Staniard Creek, Love Hill, Small Hope Bay, Calabash Bay, Coakley Town/Fresh Creek, Andros Town, Bowen Sound, Man-O-War Sound, Cargill Creek, Behring Point, Wood Cay and Mangrove Cay, Driggs Hill, Long Bay Cays, Congo Town, Motion Town, Duncombe Coppice, High Rock, The Bluff, Ferguson, Duncan Point, Kemps Bay Complex, Smith Hill, Ash Town, Kemps Bay, Black Point, Deep Creek, Pure Gold, Little Creek, Pleasant Bay and Mars Bay, and all settlements in between and up to Coakley Point. Including Cay Sal Bank and all cays south and west of Andros.

ACKLINS

36 ACKLINS

Including all the settlements of Acklins Island.

BIMINI

37 BIMINI

Including Bimini Island, Cat Cay and Ocean Cay.

CAT ISLAND

38 CAT ISLAND

Including all settlements of Cat Island.

39 <u>CROOKED ISLAND</u>

Including all the settlements of Crooked Island and Long Cay.

ELEUTHERA

40 NORTH ELEUTHERA

Including all settlements of North Eleuthera which lie north of an imaginary line which runs from the eastern coast of Eleuthera, west along the southern boundary of Governor's Harbour Airstrip, western coast of Eleuthera; including all islands and cays situated and being within nine (9) miles eastward, northward and westward of the Governor's Harbour Airstrip, including Spanish Wells, Harbour Island and Current Island.

41 SOUTH ELEUTHERA

Including all settlements of Eleuthera which lie south of an imaginary line which runs from the eastern coast of Eleuthera along the southern boundary of Governor's Harbour Airstrip continuing westwardly to the western coast of Eleuthera.; including all islands and cays southwards, eastwards and westwards of the Governor's Harbour Airstrip.

EXUMA

42 EXUMA & CAYS

Including the islands of Great and Little Exuma, the Exuma Cays and the Ragged Island Chain.

INAGUA

43 INAGUA

Including all of the island of Inagua.

LONG ISLAND

44 LONG ISLAND

Including all of the settlements in Long Island from Seymours in the north to South Point in the south.

MAYAGUANA

45 MAYAGUANA

Including all of the settlements of Mayaguana.

SAN SALVADOR


46 SAN SALVADOR & RUM CAY

Including all of San Salvador and Rum Cay.

NB: The boundary descriptions in this report are not all encompassing and have been summarized for census purposes. Detailed descriptions can be provided upon request.

APPENDIX IV

2010 CENSUS OF POPULATION AND HOUSING



AREA MANAGERS AND SUPERVISORS

APPENDIX IV

2010 CENSUS OF POPULATION AND HOUSING

AREA MANAGERS

Area Managers (All Bahamas):

Brendalee Adderley, Evangeline Bowleg, Tonya Butler, Hugh Chase, Cheryl Darville, Carmen Dawkins, Leslie Deveaux, Nerissa Gibson, Insa Frith, Carmen Gomez, Subrenna Higgs, Isadell Howells, Janice Knowles, Azella Major, Janice Miller, Terah Newbold, Geraldine Pinder, Nicole Pinder, Kijana Rolle, Kim Rolle, Kendra Russell, Violet Stubbs, Clarice Turnquest, Sherilyn Wallace, Carolyn Williams, Leona Wilson, Cypreanna Winters.

SUPERVISORS

Supervisors by Supervisory District (All Bahamas)

New Providence

Yamacraw	Carolyn Barr, Robin Brennen, Denise Ferguson, Bernadette Saunders, Sharon Strachan
Elizabeth	Michael Bain, Kenneth Gibson, Juliette Hutchinson, Gayle Moncur, Patrice Munroe, Doretha Robins, Arthur Taylor,
St. Annes	Hilbert Collie, Ivy Curry, Deborah Lewis, Judy Mcfall, Kendra Samuels
Fox Hill	Chester Benjamin, Angelique Davis, William Pratt, Christine Rolle, Kaylinda Ward, Shanell Williams
Montague	Randy Carey, Shawanda Culmer, Ann Edwards, Charlene Marshall, Alexander Roberts, Dolly Thompson, Jan Thompson
Seabreeze	Patrice Cooper, Athena Seymour, Latoya Johnson, Sharon Smith, Rochelle Stuart, Yvonne Taylor
Marathon	Earlene Bastian, Angela Johnson, Tessa Nottage, Bettyann Stubbs Jennifer Sweeting
St. Thomas Moore	Novia Carter, Christina Brown, Dereck Edwards, Tamara Lopez Kolamae Pedican

Farm Road and Centreville	Arlene Cartwright, Jacklyn Conyers, Ella Lewis,
	Lavaughn Sands, Glenelle Scantlebury, Geta Williams
Englerston	Jamal Barr, Shonell Knowles, Rosalie McKenzie, Deborah Rolle, Anasaysha Thompson, Carol Watson
Garden Hills	Charmaine Bethell, Fercena Burrows, Sean Cunningham, Sharada Humes, Rosetta Walker, Sharon Winder
Kennedy	Paula Adderley, Deborah Bethel, Tamika Bodie, Tia Hinsey
South Beach	Bloneva Adderley, Erica Francis, Wellington Smith, Kristan Stubbs, Bettina Turner
Bain and Grants Town	Tonia Colebrooke, Patrice Fernander, Sophia Hunter, Donna Lightbourne, Willamae Stuart
St. Cecelia	Charles Albury, Stephanie Armbrister, Peter Carey, Delena Gittens Coralee Ferguson,
Golden Gates	Vincent Colby, Bricemae Gibson, Corrine Lewis, Sandra Sweeting
Bamboo Town	Lakeisha Bain, Doreta Johnson, Theresa Major, Verinique Joseph, Sheena Saunders
Pinewood	Alvin Collie Sr., Eunice Smith, Rochelle Walker, Marvin Williams
Blue Hills	Brenda Bain, Jasmine Bodie, Antoinette Glinton, Chandra Newry, Anthony Roberts, Telsine Sands, Lavon Smith
Carmichael	Sharene Gaitor, Dencil Kerr, Adelma Penn, Wendy Russell
Golden Isles	Catherine Brennen, Pauline Cox, Marina Johnson, Keith Lloyd, Deborah Smith, Kenneth Storr, Maedawn Rahming, Dale Thompson
Ft. Charlottte	Francis Bethell, Nanika Brathwaite, Clarence Carey, Ida Moxey, Helena Rolle
Mount Moriah	Natoki Beckford, Shane Brennen, Erolee Conliffe, Camille Deleveaux, Daphane Russell
Clifton	Antona Curry, Agatha Marcelle, Jennifer Miller, Tammy Rahming, Laverne Thompson, Julie Campbell, Cindy Stuart, Cynthia Wilson
Killarney	Patricia Francis, Andrea Fountain, Deborah Hanna, Vanrea Heastie, Marcian Mortimer, Betty Roberts, Carolyn M.Roberts, Deon Stewart
Grand Bahama	
West End	Hezekiah Dean, Judy Williams, Mary Russell
Eight Mile Rock;	Debra Greene, Julita Ingraham, Ethyln Meadows, Denise L. Pinder, Deana Williamson

Pineridge	Kermit Feaster, Jane Williams, Tamara Parker, Sherill Stewart, Louis Thurston, Deidra Stewart-Woods
Lucaya	Pamela Culmer, Beverly Curtis, Claire McIntosh, Carmetta Parker, Denise Pinder, Arlene Sands, Benjamin Sands, Shelia Scavella, Yvette Thompson,
Marco City	Adrianna Gordon, Bonnie Mary, Rochelle Minnis, Sylvia Smith, Michelle Wallace,
High Rock	Carnard Bethel, Maralyn Burrows, Gwendolyn Lewis, Netterkate Olurin, Eudell Roberts, Annie Rolle, Jacqueline Russell, Reno Smith, Victoria Wright,

Family Islands

North Abaco	Yolanda Curry, Myrtis Russell, Sabrina Russell, Kendra Smith
South Abaco	Patricia Adderley, Valarie Dean, Charlamae Fernander, Cheri Rolle-Josue, Beatrice Moxey, Veronica Nairn, Enid White, Barbara Williams
North Andros	Paulette Smith, Mary Wallace
South Andros	Arnika McIntosh-Smith
Acklins	Arnette Chislom
Berry Islands	Cleveland Ramsey
Biminis	Juliette Dean, Joel Rolle
Cat Island	Iva Strachan
Crooked Island	Edith Bain
North Eleuthera	Pamela Gibson, Muriel Johnson, Shanna Johnson
South Eleuthera	Shirlene Knowles
Exuma and Ragged Island	Ethelee Hart, Eulamae Morley, Rosemary Pintard-Bowe, Lewisa Pratt
Harbour Island	Martin Grant
Inagua	Janice Mckinney
Long Island	Aspasia Fox, Deirdre Fox
San Salvador and Rum Cay	Eloise Whyms
Spanish Wells	Janet Higgs